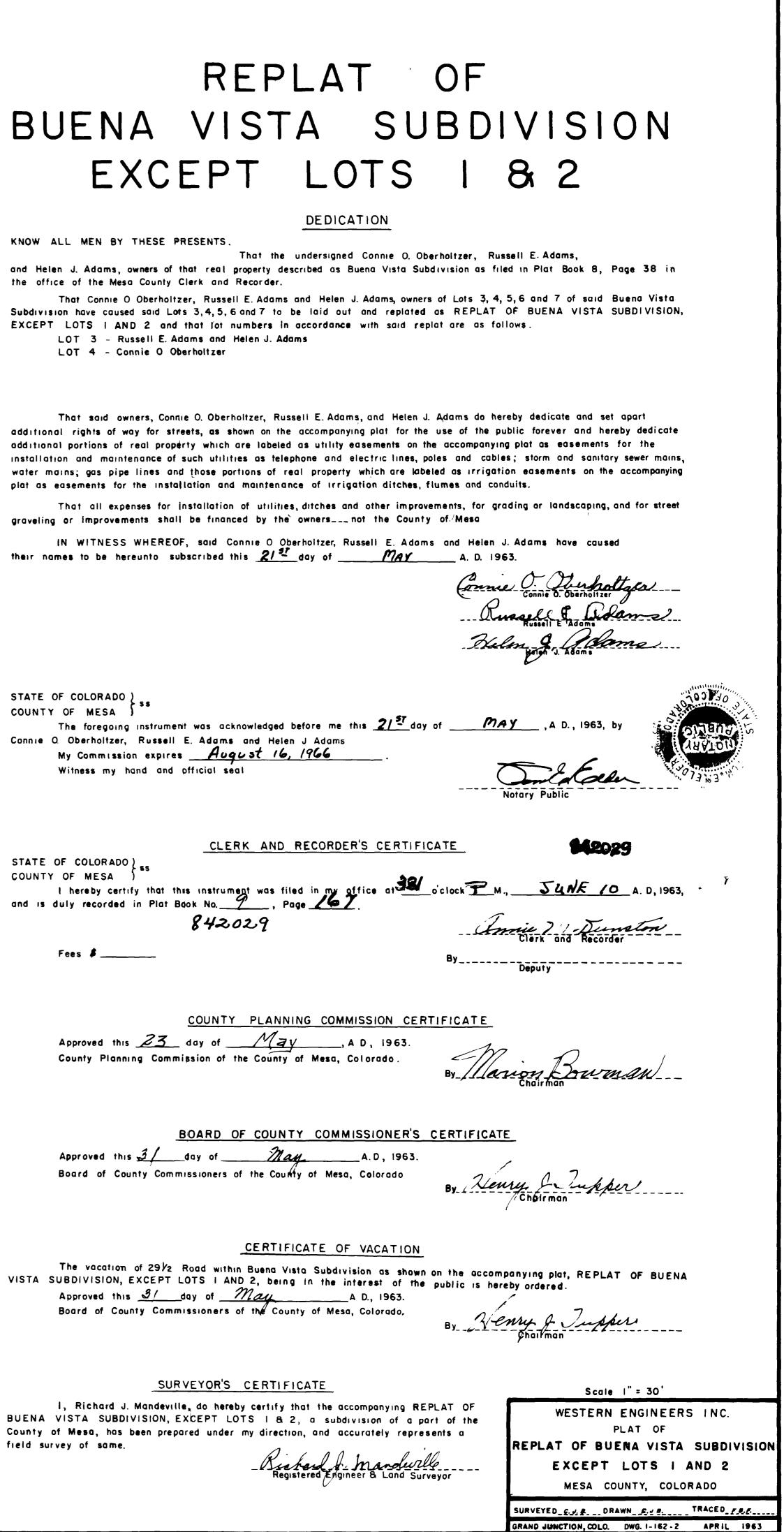


•



---- N ----

N 18º 34'E 4.2

LOT

LOT 2

∆ = 27°34'

L = 108.25

R = 225 T = 55.2

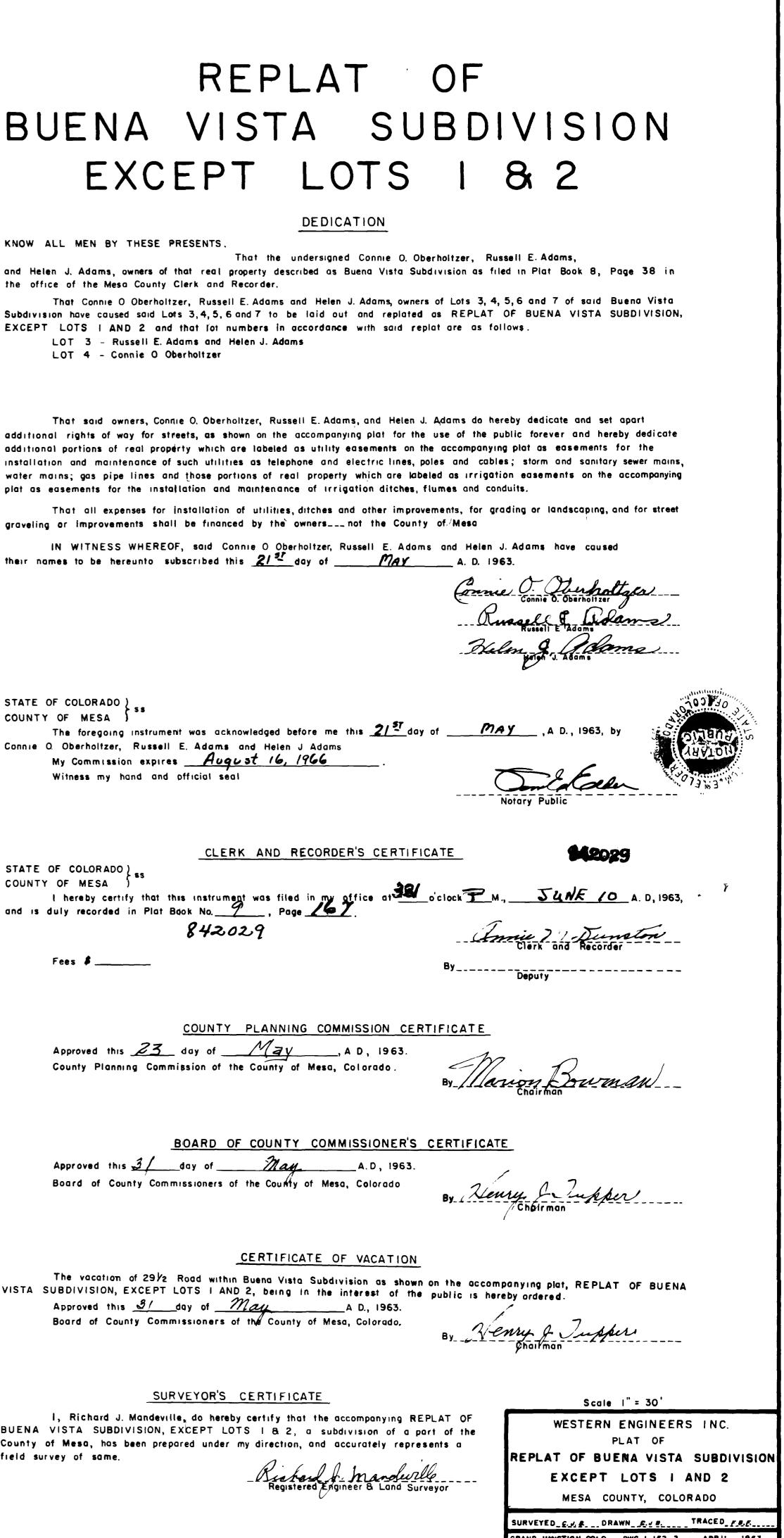
25.0-

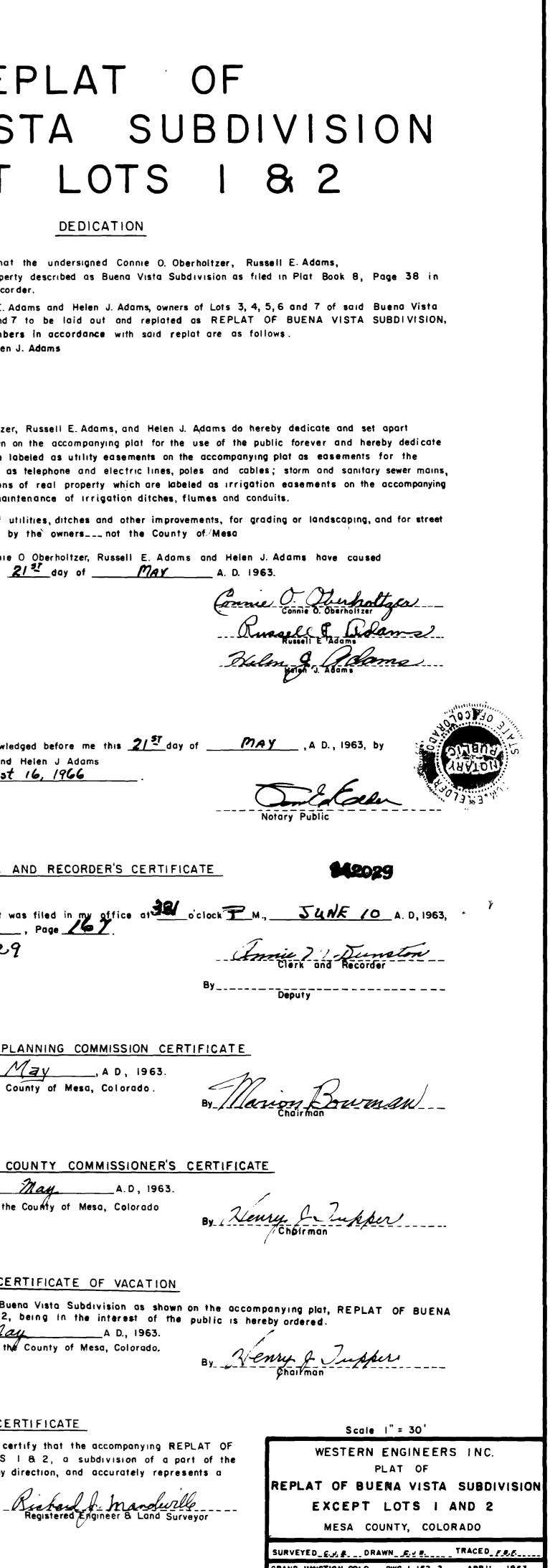
- 25.0


<u>BUENA</u> 09°00 W 167.52

2 5.0

50.62









01234701.tif