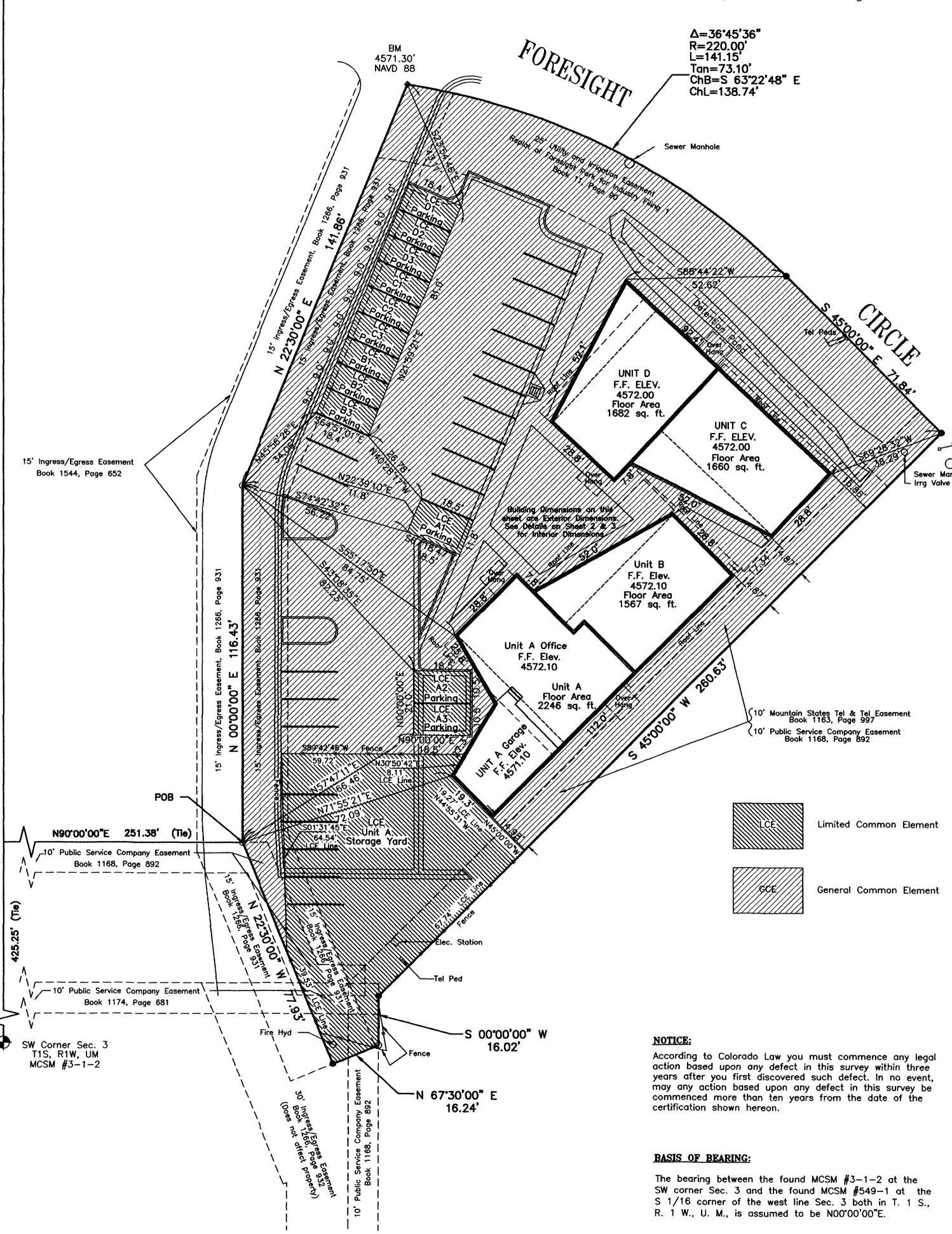
# DESERT PEAKS BUSINESS COMPLEX CONDOMINIUM

In the SW 1/4 Section 3,

Township 1 South, Range 1 West of the Ute Meridian, Mesa County, Colorado



#### OWNER'S CERTIFICATION:

Know all men by these presents that Elsteph Investment Co., L. C., a Colorado limited liability company is the owner of that real property described as

A parcel of land in the SW 1/4 Section 3, Township 1 South, Range 1 West of the Ute Meridian, Mesa County, Colorado, described as follows:

Replat of Foresight Park for Industry Filing No. One, as recorded in Plat Book 11 at Page 90 of the Mesa County Clerk and Recorder's Office, being more particularly described as follows:

Commencing at the southwest corner of Section 3, Township 1 South, Range 1 West, of the Ute Meridian, thence, N00°00'00"E along the west line of the SW 1/4 SW 1/4 of said Section 3 with all other bearings contained herein being relative thereto, 425.25 feet;

thence, N90°00'00"E, 251.38 feet to the TRUE POINT OF BEGINNING;

thence, N00'00'00"E, 116.43 feet; thence, N22°30'00"E, 141.86 feet;

thence, along the arc of a curve to the right with a radius of 220.00 feet for

141.15 feet, with a chord bearing S63°22'48"E, 138.74 feet; thence, S45'00'00"E, 71.84 feet;

thence, S45'00'00"W, 260.63 feet; thence, S00°00'00"W, 16.02 feet;

thence, S67'30'00"W, 16.24 feet;

thence, N22°30'00"W, 77.93 feet to the POINT OF BEGINNING;

containing 0.92 acres.

Subject to existing and apparent easements as shown hereon.

That said owner certifies that this Condominium Map of the Desert Peaks Business Complex Condominium has been prepared pursuant to the purposes stated in the Condominium Declaration for the Desert Peaks Business Complex Condominium as recorded in Book 3142, Pages 470-990 in the Clerk and Recorder's Office of Mesa County, State of Colorado.

Elsteph Investment Co., L. L. C. a Colorado limited liability company

Manager EDISON S. LENHAR

STATE OF COLORADO

COUNTY OF MESA SS

The foregoing instrument was acknowledged before me by Edison S. Lenhart

Manager for Elsteph Investment Co., L. L. C. this 260 day of August A.D. 2002

Witness my hand and official seal

### LIEN HOLDER'S CERTIFICATE:

Gras Vale Ustion I Back does hereby consent to the Desert Peaks Business Complex Condominium.

Grand Valley National Bank Grand Junction, Colorado

STATE OF COLORADO ) COUNTY OF MESA

LEGEND

All elevations shown are NAVD 88

file no. 57401.

Found Mesa County Survey Monument as described

Found 1 1/4" Brass Disk and PK Nail PLS 16835

Easements of record shown are based on a title committment issued by Meridian Land Title, L. L. C.

Found 2" Alum. Cap on #5 Rebar PLS 16835

Set 2" Alum. Cap on #5 Rebar PLS 31160

The foregoing instrument was acknowledged before me this \_\_\_\_\_\_\_ day

of August

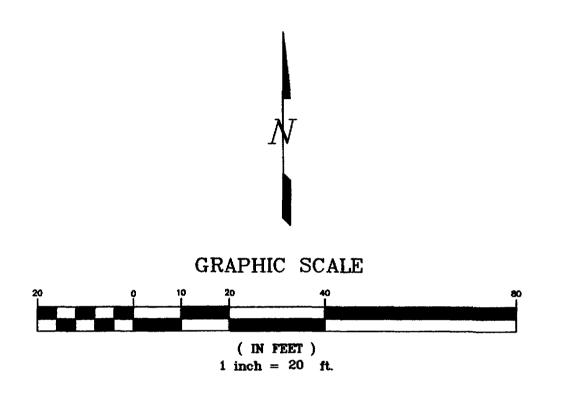
Witness my hand and official seal arise Stach

My commission expires March 8,2003



#### NOTES:

- 1. All exterior walls, common walls, roofs and their associated ceilings, crawl spaces and ground floors are General Common Elements as defined in
- 2. All interior walls, mid-level floors and associated ceilings, and stairways
- 3. Easements of record shown are based on title commitment issued by Meridian Land Title, L. L. C., Grand Junction, Colorado for Security Union Title Insurance Company, file number 57401 dated July 1, 2002.





### CLERK AND RECORDER'S CERTIFICATE

STATE OF COLORADO

I hereby certify that this instrument was filed in my office at

2.43 o'clock P. M. this -29th day of august A.D., 2002, and is duly recorded in Plat Book No. 3, Pages 899091

Reception No. 2073734 , Drawer No. KK-34

Clerk and Recorder

### SURVEYOR'S STATEMENT:

I, Robert A. Larson, a Registered Professional Land Surveyor in the State of Colorado, do hereby certify that this Condominium Map of the Desert Peaks Business Complex Condominium containing three (3) sheets was prepared from a survey performed by me or under my direct supervision, that it depicts the vertical and horizontal locations of each unit shown hereon, that it was made from measurments upon and within the existing structures, that it contains all in information required by C. R. S. 38-33.3-209 and that it is correct to the best of my knowledge and information.



8-22-02

Merritt LS, L.L.C. 2004 N. 12th St., #4, Grand Junction, CO. 81501 PHONE (970) 255-7386 FAX (970) 243-8515

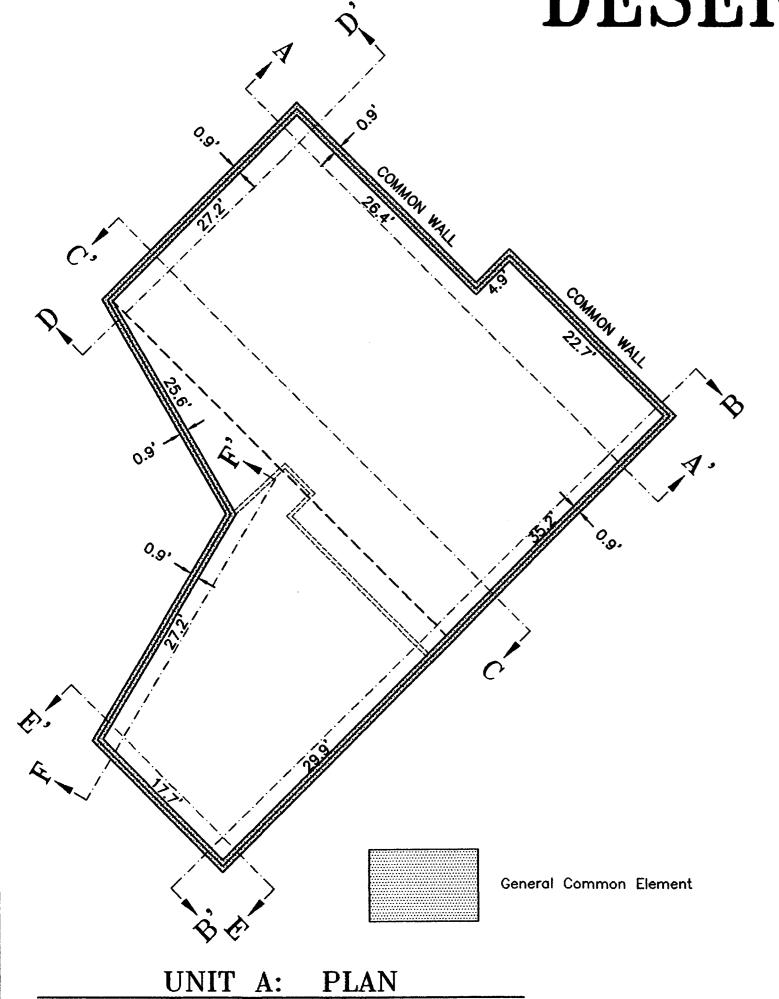
### DESERT PEAKS BUSINESS COMPLEX CONDOMINIUM

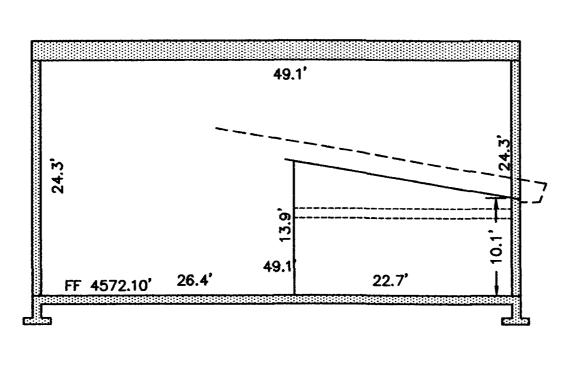
in the SW 1/4 Section 3 Township 1 South, Range 1 West Ute Meridian, Mesa County, Colorado

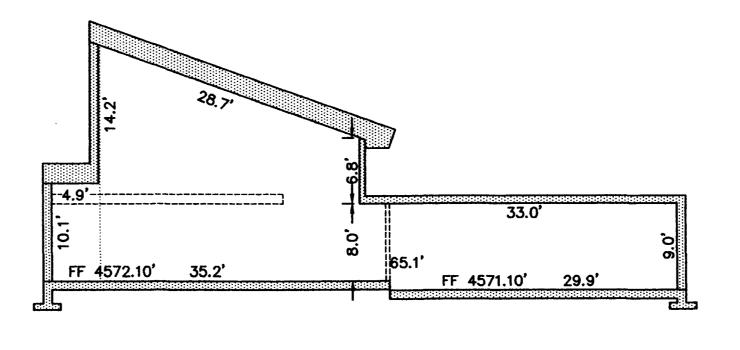
DATE: August 8, 2002 SCALE 1" = 20'DRAWN: JBH/TWS CHK: RAL PROJECT NO: 0215 REVISED: -SHEET 1 OF 3

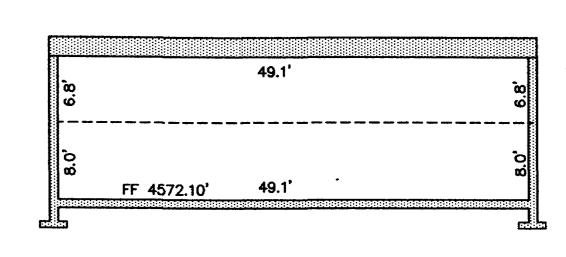
01277601.tif

# DESERT PEAKS BUSINESS COMPLEX CONDOMINIUM





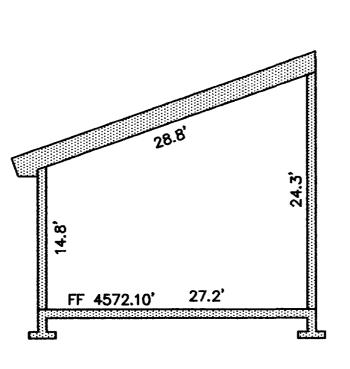


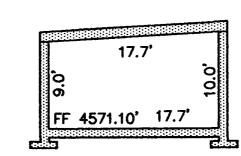


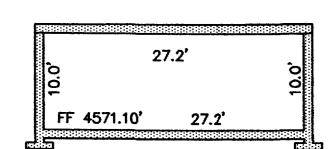
UNIT A: SECTION AA'

UNIT A: SECTION BB'

UNIT A: SECTION CC'



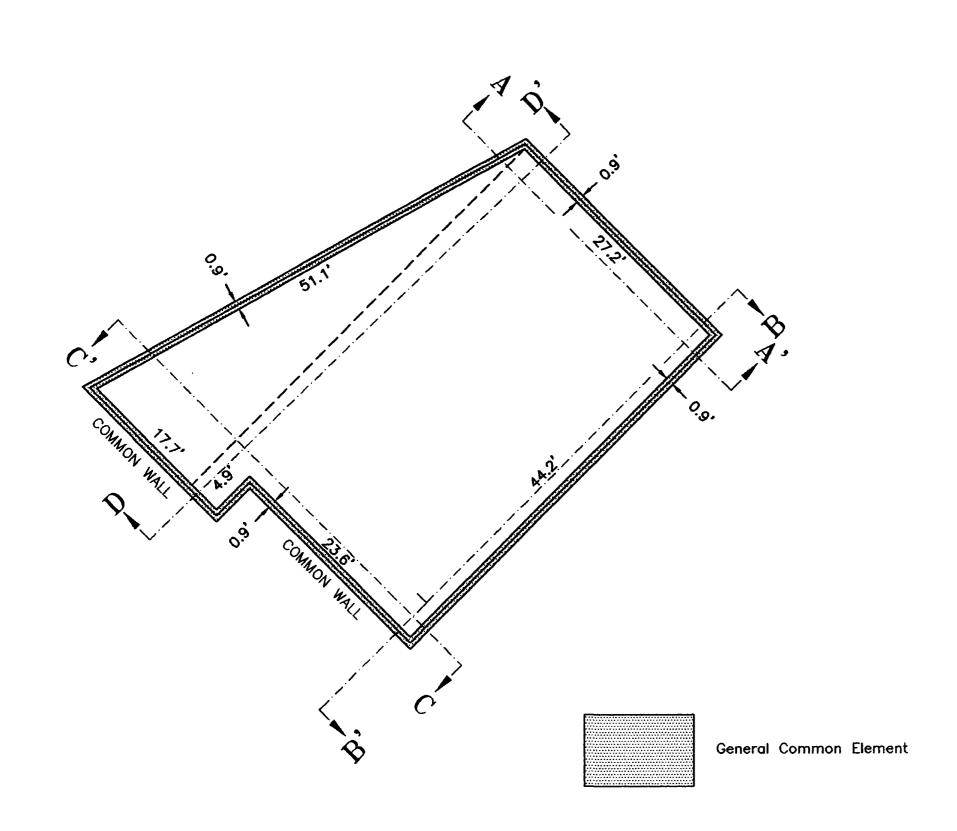




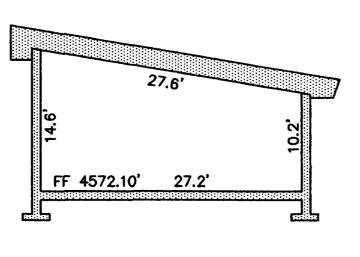
UNIT A: SECTION DD'

UNIT A: SECTION EE'

UNIT A: SECTION FF'

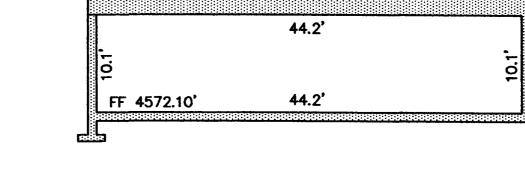


UNIT B: PLAN



UNIT B: SECTION AA'

UNIT B: SECTION CC'



UNIT B: SECTION BB'





2004 N. 12th St., #4, Grand Junction, CO. 81501 PHONE (970) 255-7386 FAX (970) 243-8515 DESERT PEAKS BUSINESS COMPLEX CONDOMINIUM

Merritt LS, L.L.C.

GRAPHIC SCALE

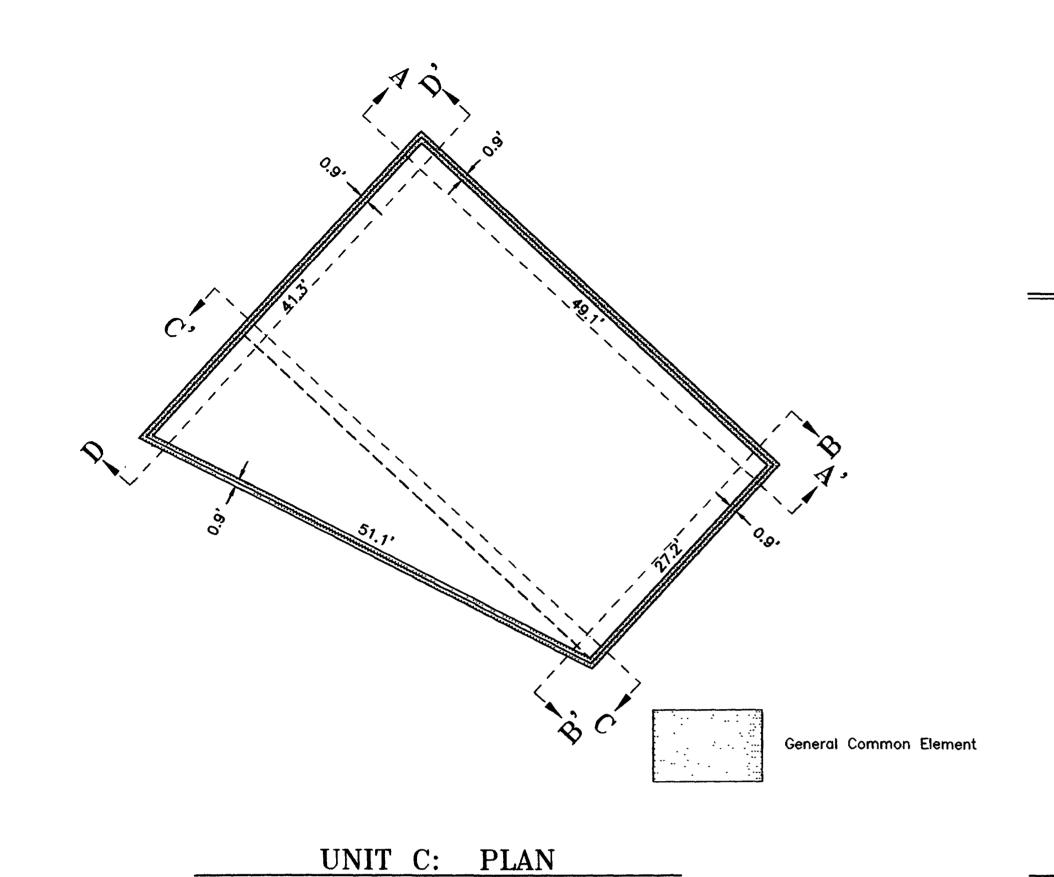
( IN FEET )
1 inch = 10 ft.

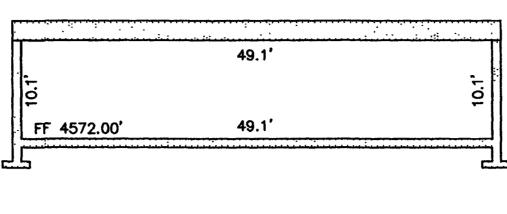
in the SW1/4 Section 3 Township 1 South, Range 1 West Ute Meridian, Mesa County, Colorado

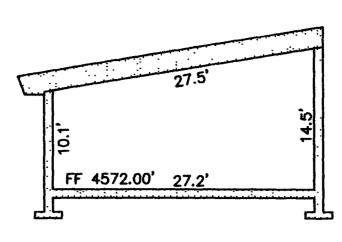
UNIT B: SECTION DD'

# DESERT PEAKS BUSINESS COMPLEX CONDOMINIUM

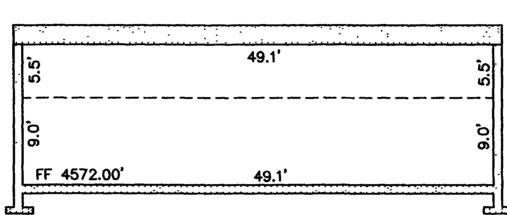
UNIT C: SECTION AA'

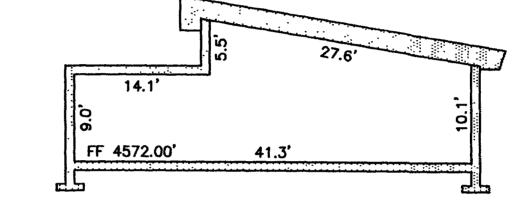






UNIT C: SECTION BB'

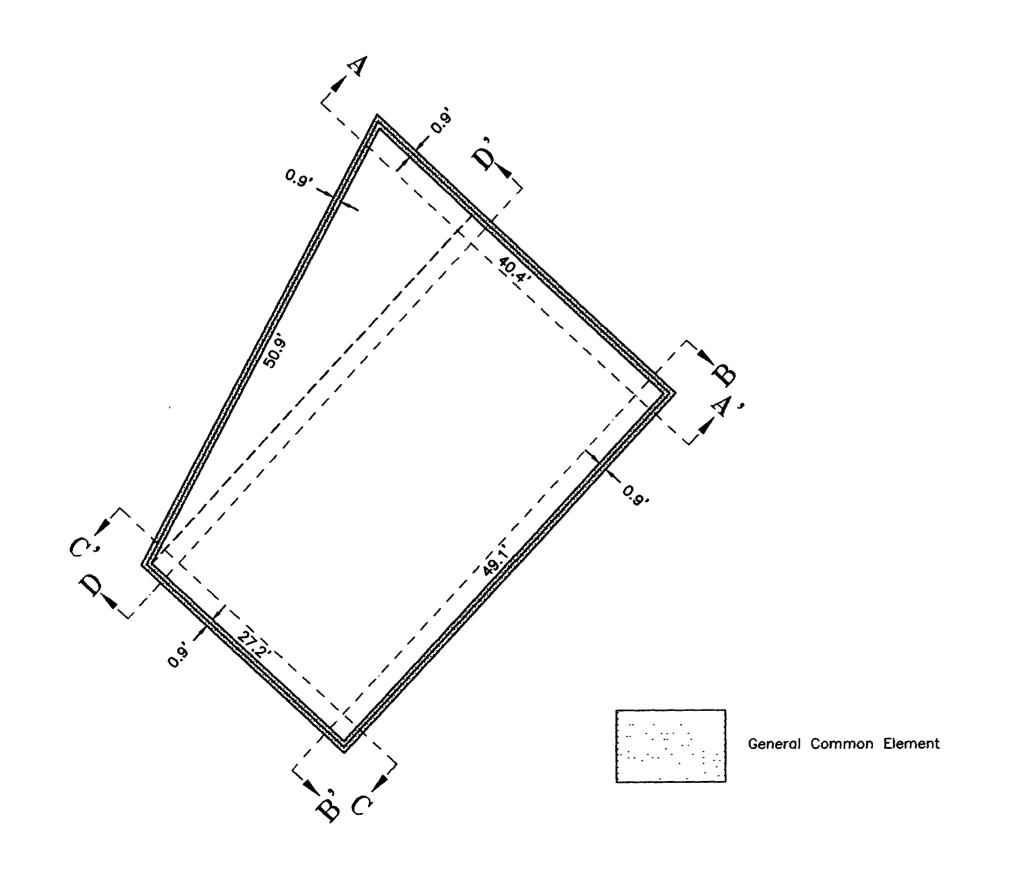




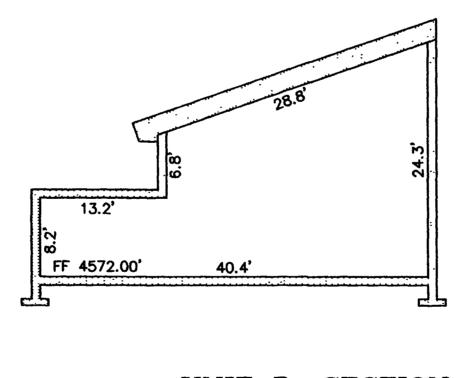
UNIT C: SECTION CC'

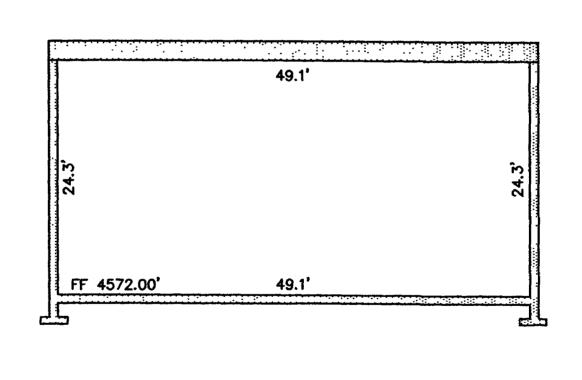
UNIT C: SECTION DD'

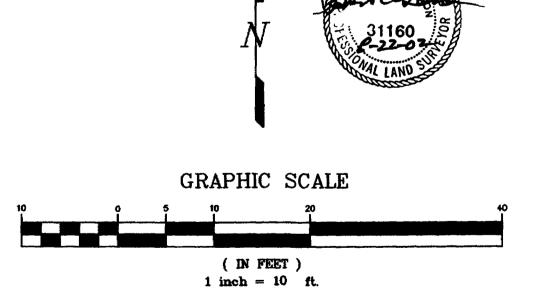
UNIT D: SECTION BB'



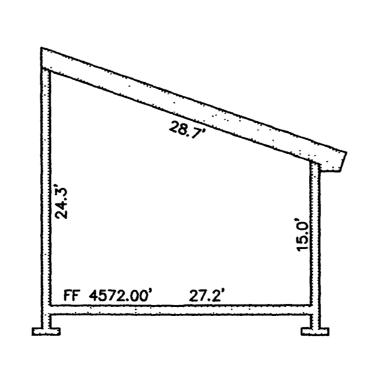
UNIT C: PLAN

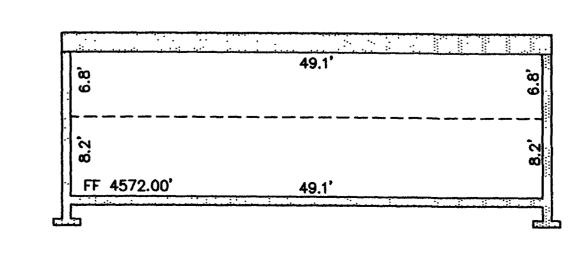






UNIT D: SECTION AA'





Merritt LS, L.L.C.

2004 N. 12th St., #4, Grand Junction, CO. 81501
PHONE (970) 255-7386 FAX (970) 243-8515

DESERT PEAKS BUSINESS COMPLEX CONDOMINIUM

in the SW1/4 Section 3

Township 1 South, Range 1 West

Ute Meridian, Mesa County, Colorado

 DATE: August 8, 2002
 SCALE 1" = 10'

 DRAWN: JBH/TWS | CHK: RAL | PROJECT NO: 0215

 REVISED: SHEET 3 OF 3

UNIT D: SECTION CC'

UNIT D: SECTION DD'