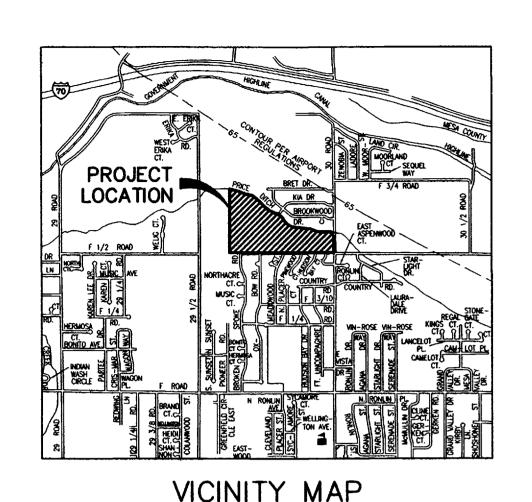
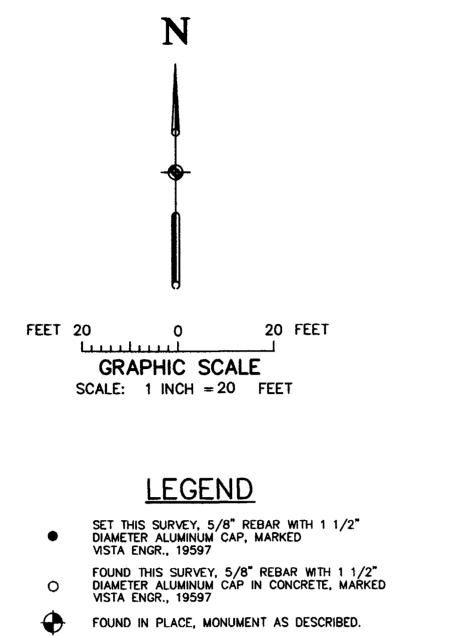
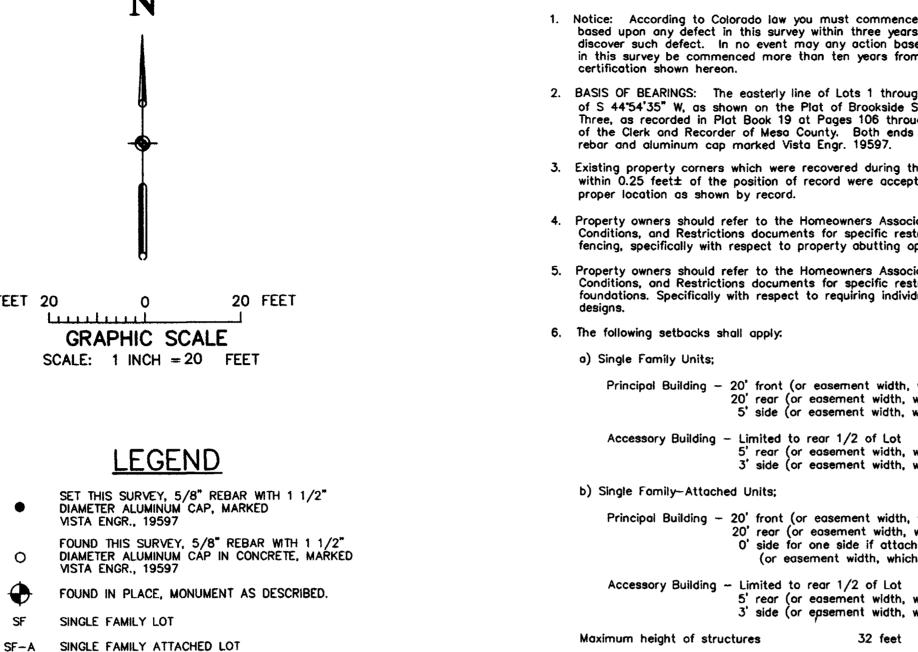
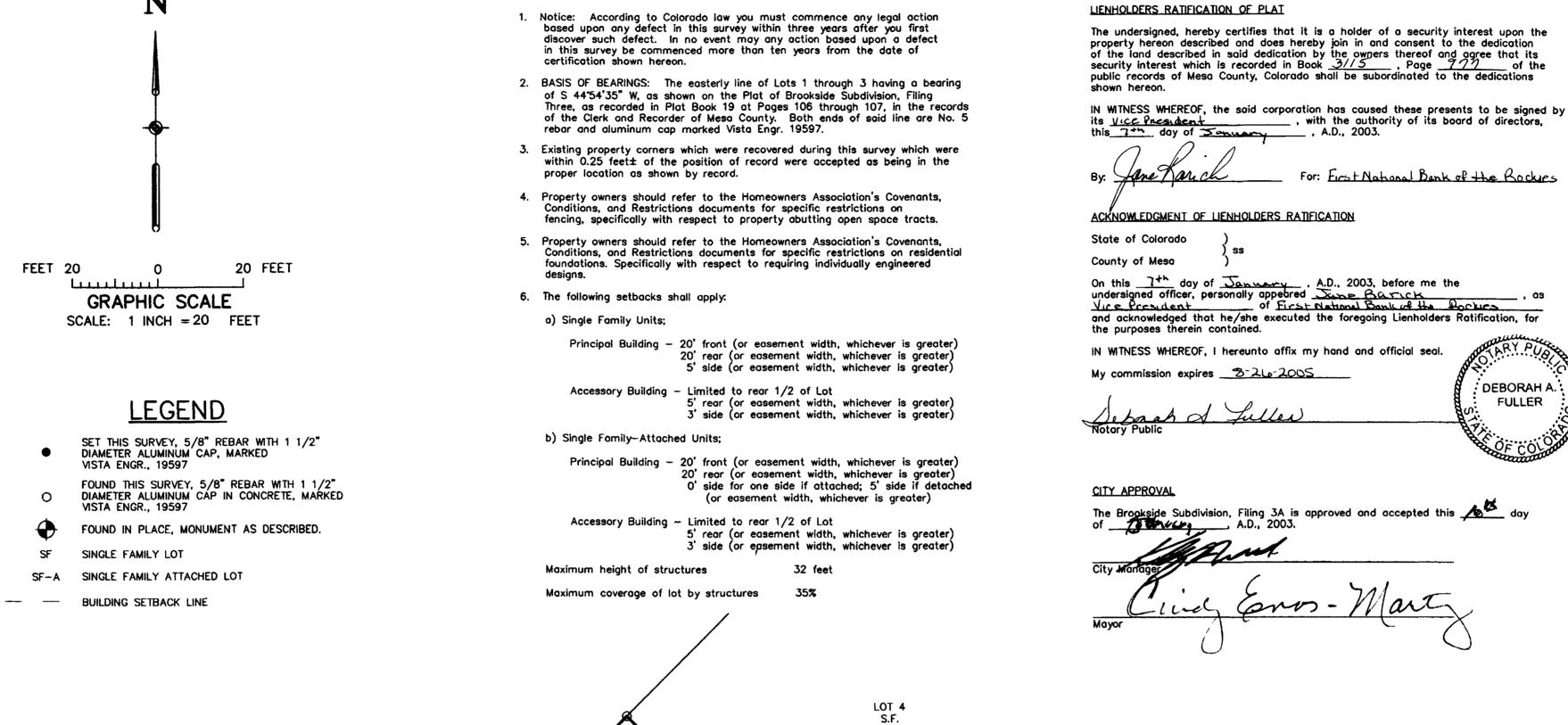
# BROOKSIDE SUBDIVISION, FILING 3A

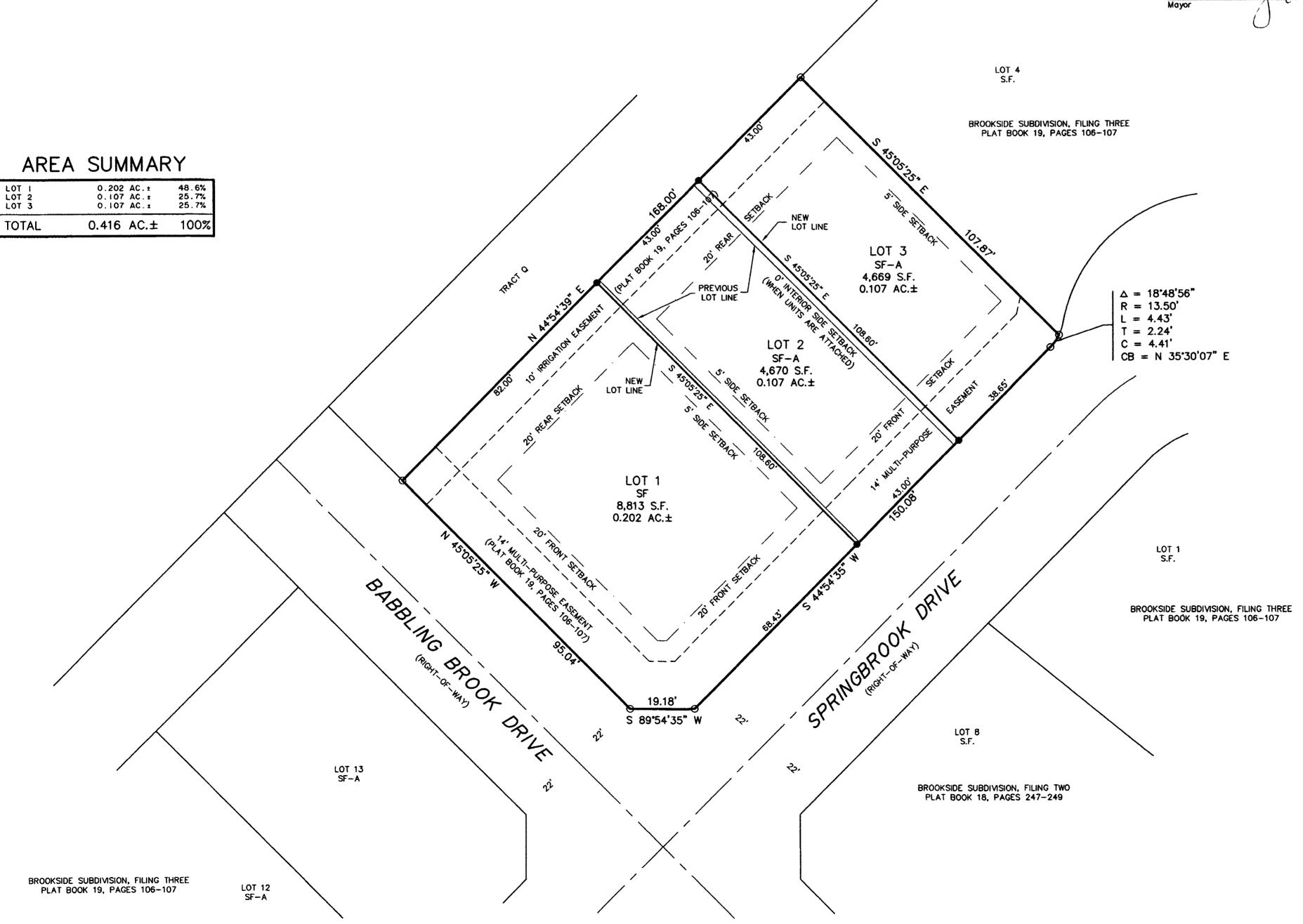
A REPLAT OF LOTS 1, 2, AND 3, BLOCK 1, BROOKSIDE SUBDIVISION, FILING THREE. SW 1/4, NE 1/4 OF SECTION 5, T.1 S., R.1 E., UTE MERIDIAN, COUNTY OF MESA, STATE OF COLORADO











### CERTIFICATE OF OWNERSHIP AND DEDICATION

KNOW ALL MEN BY THESE PRESENTS that Darter, LLC, being the owner in fee simple of Lots 1, 2, and 3, Block 1 of Brookside Subdivision, Filing Three, according to the Plat thereof recorded in Plat Book 19 at Pages 106 through 107 in the records of the office at the Mesa County Clerk and Recorder, does hereby plat said real property under the name and style of Brookside Subdivision, Filing 3A, a subdivision of a part of the City of Grand Junction, County of Mesa, Colorado.

#### DESCRIPTION OF BROOKSIDE SUBDIVISION, FILING 3A

Lots 1, 2 and 3, Block 1 of Brookside Subdivision, Filing Three, according to the Plat thereof recorded in Plat Book 19 at Pages 106 through 107, in the records of the Clerk and Recorder of Mesa County, Colorado, located in the SW 1/4 of the NE 1/4 of Section 5, Township 1 South, Range 1 East of the Ute Meridian, City of Grand Junction, County of Mesa, State of Colorado.

Brookside Subdivision, Filing 3A, as described above contains 0.416 acres more or less. (Lot 1, 0.204 ac. $\pm$  plus Lot 2, 0.100 ac. $\pm$  plus Lot 3, 0.112 ac. $\pm$  = 0.416 ac. $\pm$ )

DARTER, LLC	7 1
IN WITNESS WHERE	OF, I hereunto set my hand this 7 day of ANUARY A.D., 2003
Mar.	$\mathcal{L}$
Open	Laurence

### ACKNOWLEDGMENT OF OWNERSHIP

Terry Lawrence, Managing Member

State of Colorado	)
County of Mona	( ) ss

County of Mesa

On this 7th day of January A.D., 2003, before me the undersigned officer, personally appeared Terry Lawrence, Managing Member of DARTER, LLC, and acknowledged that he executed the foregoing Certificate of Ownership, for the purposes therein contained.

IN WITNESS WHEREOF, I hereunto affix my hand and official seal.

commission expires 8-26-2005	ori Dille
	TARY PUBL
De honah St. Fuller Stary Public	DEBORAH A.

#### **DECLARATIONS**

DEBORAH A.

**FULLER** 

The Declaration of Covenants and Restrictions are recorded in Book 2752 at Pages 921 through 933 in the records of the Mesa County Clerk and

### COUNTY CLERK AND RECORDER'S CERTIFICATE

County of	) s Meso )				
I hereby ce	rtify that this	instrument	was filed	for record in	the office of
County Cle	k and Record	er of Mesa	County at	2:53	<u>Р</u> .м.,
on the 10	6th day of	JANUAI	RY	, A.D. 2003	in Plat Book
No. 19	Page No	217	_, Reception	No. 2098	964
Drower No.	NN-37	. Fees	<b>\$10</b> .	00 + \$1.00	

Mesa	County	Clerk	and	Recorder	

State of Colorado )

### SURVEYOR'S CERTIFICATE

l, Dean E. Ficklin, an employee of Vista Engineering Corporation, Inc. and a Professional Land Surveyor, licensed under the laws of the State of Colorado, do hereby state that this survey and plat of Brookside Subdivision, Filing 3A shown hereon was prepared under my direct supervision and is in compliance with applicable City of Grand Junction Zoning and Development Codes and State of Colorado regulations and is true and accurate to the best of my knowledge and belief.

IN WITNESS WHEREOF, I hereunto affix my hand and seal this 27 day of December. A.D., 2002.

Dean E. Ficklin P.L.S., 19597

# BROOKSIDE SUBDIVISION, FILING 3A

A REPLAT OF LOTS 1, 2, AND 3, BLOCK 1, BROOKSIDE SUBDIVISION, FILING THREE, LOCATED IN THE SW 1/4, NE 1/4 OF SECTION 5, T.1 S., R.1 É., UTE MÉRIDIAN. COUNTY OF MESA, STATE OF COLORADO

VISTA ENGINEERING CORP. GRAND JUNCTION, COLORADO

SHEET NO: DATE: 1" = 20' |4018.03-07 | 12-27-02

1 of 1 01291101.tif