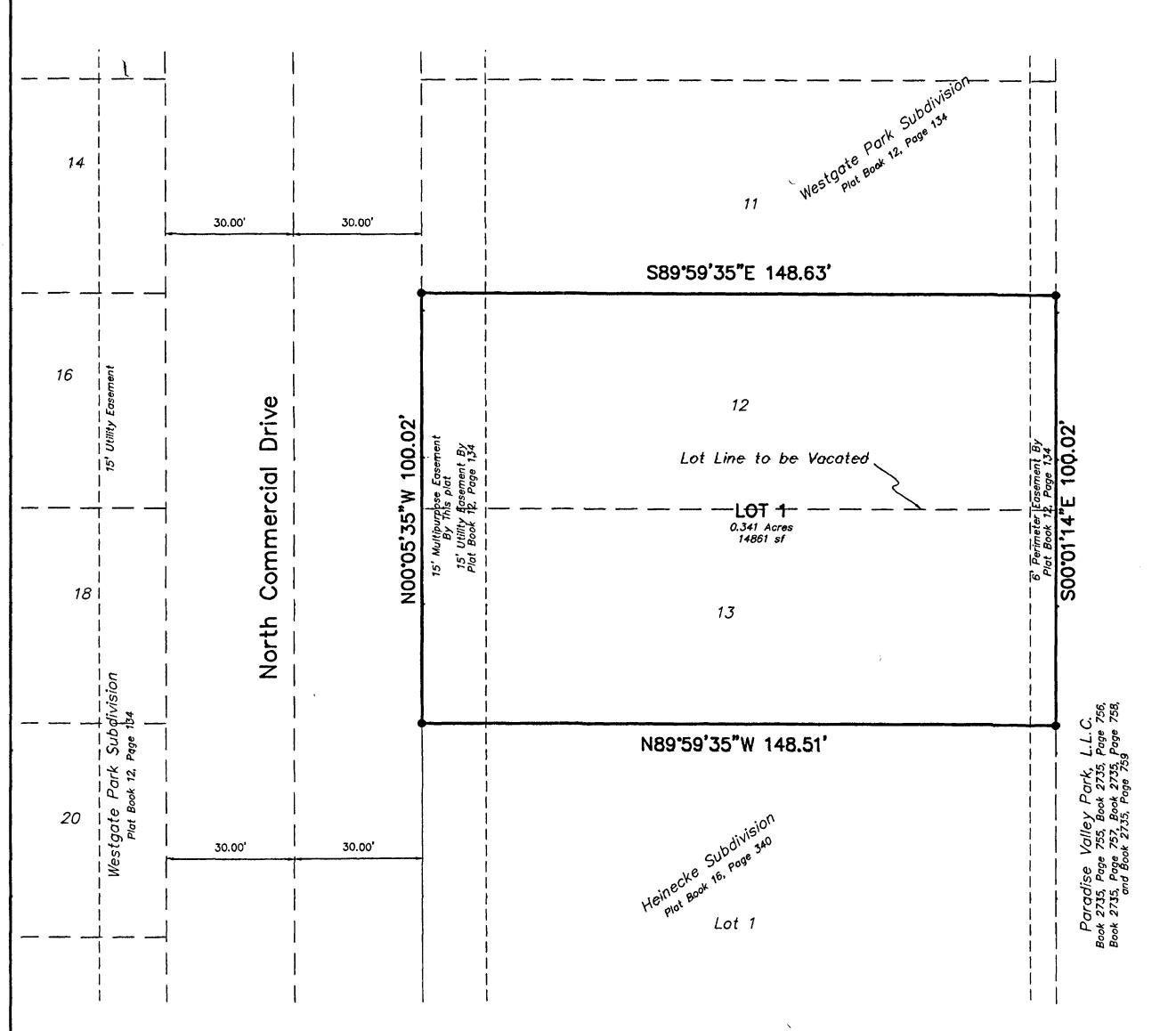
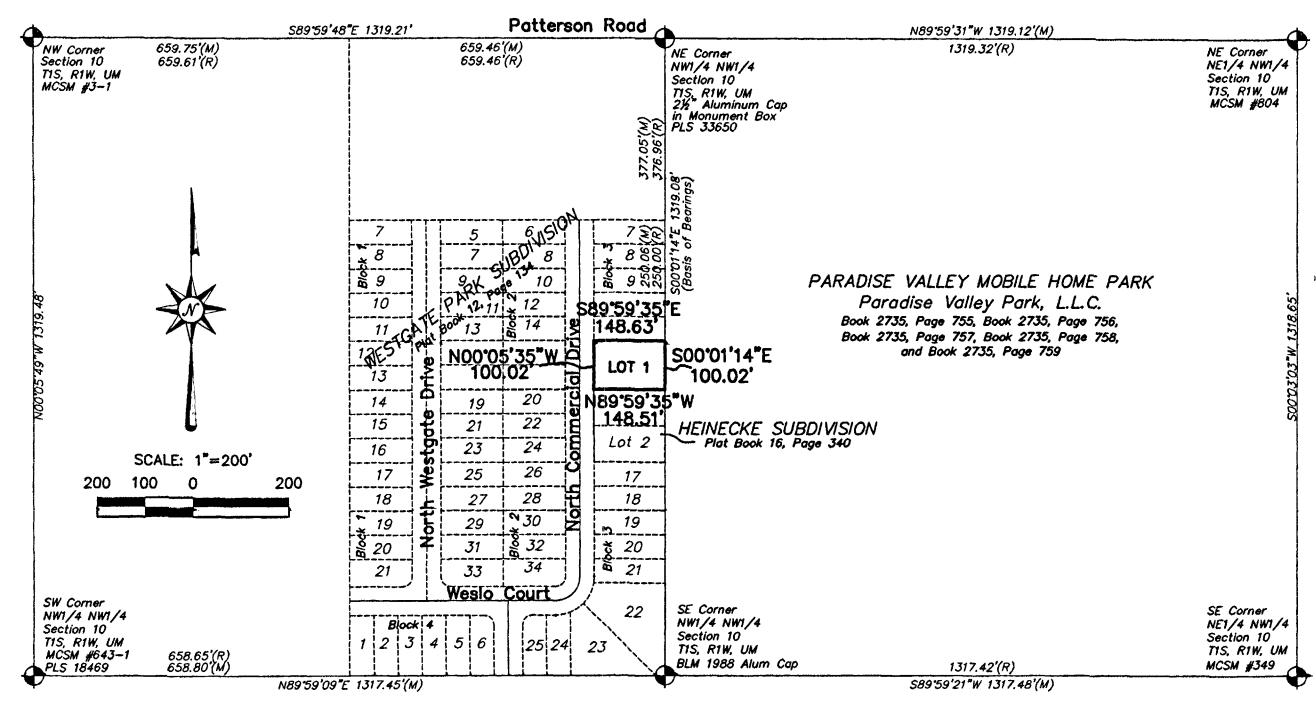
DESERT WEST SUBDIVISION





NOTICE: ACCORDING TO COLORADO LAW YOU MUST COMMENCE ANY LEGAL

ACTION BASED UPON ANY DEFECT IN THIS SURVEY WITHIN THREE YEARS

AFTER YOU FIRST DISCOVER SUCH DEFECT. IN NO EVENT, MAY ANY ACTION BASED UPON ANY DEFECT IN THIS SURVEY BE COMMENCED MORE

THAN TEN YEARS FROM THE DATE OF CERTIFICATION SHOWN HEREON.

AREA SUMMARY

= 0.341 Acres 100.00 % = 0.341 Acres 100.00%

DEDICATION

KNOW ALL MEN BY THESE PRESENTS:

That Elsteph Investment Company, L.L.C., a Colorado Limited Liability Company, is the owner of that real property located in part of the Northwest Quarter (NW¼) of Section 10, Township 1 South. Range 1 West of the Ute Meridian, Grand Junction, Mesa County, Colorado, being more particularly described as follows: (Original Warranty Deed Book 3155, Page 700.)

Lots 12 and 13, Block 3, WESTGATE PARK SUBDIVISION located in the NW1/4 Section 10, Township 1 South, Range 1 West, Ute Meridian, City of Grand Junction, Mesa County, Colorado, and shown on Plat recorded in Plat Book 12, Page 134, Mesa County records.

Said lot containing 14861 square feet, more or less.

That said owners have by these presents laid out, platted, and subdivided the above described real property into lots, blocks, and tracts, as shown hereon, and designated the same as DESERT WEST SUBDIVISION, a subdivision in the City of Grand Junction, Colorado, and hereby offers the following dedications and grants:

All Multipurpose-Easements to the City of Grand Junction for the use of City-approved: utilities and public providers as perpetual easements for the installation, operation, maintenance and repair of utilities and appurtenances including, but not limited to, electric lines, cable TV lines, natural gas pipelines, sanitary sewer lines, storm sewers, water lines, telephone lines, and also for the installation and maintenance of traffic control facilities, street lighting, landscaping, trees and grade

TUN, A.D. 2004.

(title) Monager


for: Elsteph Investment Company, L.L.C., a Colorado Limited Liability Company

NOTARY PUBLIC'S CERTIFICATE

STATE OF COLORADO SS COUNTY OF MESA

The foregoing instrument was acknowledged before me by EDISON S. LENHART (title) DIANAGER for Elsteph Investment Company, L.L.C., a Colorado Limited Liability Company this 287H day of JULY, A.D., 2004. Witness my hand and official seal:





SCALE: 1"=20"

LEGEND

ALIQUOT SURVEY MARKER, AS NOTED SET ALUMINUM CAP ON No. 5 REBAR, PLS 17845

PER CRS-38-51-105, IN CONCRETE FOUND REBAR, AS NOTED

ALUMINUM CAP ON No. 5 REBAR TO BE SET AT ALL LOT CORNERS, PRIOR TO SALE OF ANY LOTS, TO COMPLY WTH CRS-38-51-105

△ DELTA ANGLE OF ARC RADIUS OF ARC LENGTH OF ARC

Ch CHORD DISTANCE OF ARC

Brg CHORD BEARING OF ARC EQUAL SYMBOL

PERCENT SYMBOL AND SYMBOL

INTERSTATE HIGHWAY SYMBOL

STATE HIGHWAY SYMBOL US UNITED STATES

NTS NOT TO SCALE

CRS COLORADO REVISED STATUTES les scilicet, used in legal documents (latin - one half)

PLS PROFESSIONAL LAND SURVEYOR

No. NUMBER
LL.C. LIMITED LIABILITY COMPANY

ANNO DOMINI MORE OR LESS

DEGREES

MINUTES OR FEET
INCHES OR SECONDS
MCSM MESA COUNTY SURVEY MARKER
BLM BUREAU OF LAND MANAGEMENT

SURVEYOR'S CERTIFICATION

I, Patrick R. Green, do hereby certify that the accompanying plat of DESERT WEST SUBDIVISION, a subdivision of a part of the City of Grand Junction, Colorado, has been prepared under my direct supervision and represents a field survey of same. This plat conforms to the requirements for subdivision plats specified in the City of Grand Junction Development code and the applicable laws of the State of Colorado.

Date certified AUGUST 2, 250 4

LIENHOLDERS RATIFICATION OF PLAT

THE UNDERSIGNED, hereby certifies that it is a holder of a security interest upon the property described hereon described and does hereby join in and consent to the dedication of the land described in said dedication by the owners thereof, and agree that its' security interest, as shown in document recorded at Book 3155, Pages 701

that its security interest, as shown in document recorded at Book 3155, Pages 701 through 710, public records of Mesa County, Colorado, shall be subordinated to the dedications shown hereon. Wells for the West, N.A

IN WITNESS WHEREOF, the said corporation has caused these presents to be signed by its' Vice resident, with the authority of its' Board of Directors, this day of July, 2001.

NOTARY PUBLIC CERTIFICATION

STATE OF COLORADO SS COUNTY OF MESA

The foregoing instrument was acknowledged before me by JEFFREY F. PAMERER LICE PRES. for LELLS FARGO this ABTH day of JULY. A.D., 2004. BANK INCEST, N.A.

HOTARL

PUBLIC

Witness my hand and official seal:

Tiba J. Chape Notory Public

4.18.2007 My Commission Expires

TITLE CERTIFICATION

STATE OF COLORADO } ss COUNTY OF MESA

We, Stewart Title of Grand Tunction, a title insurance company, as duly licensed in the state of Colorado, hereby certify that we have examined the title to the hereon described property, that we find the title to the property is vested to Elstenh Threshment Company that the current taxes have been paid; that all mortgages not satisfied or released of record nor otherwise terminated by law are shown hereon and that there are no other encumbrances of record; that all easements, reservations and rights of way of record are shown hereon.

alie E. Duice, VP of Operations Date: 7-28-2004 for: Steward Title of Grand Junction

GENERAL NOTES

Basis of bearings assume the East line of the NW1/4 NW1/4 of Section 10 to bear South 00 degrees 01 minutes 14 seconds East, a distance of 1319.08 feet. Both monuments on this line are BLM Survey Markers.

Note: Property corners located during this survey that were within 0.25± feet of the calculated point were accepted as being "in position".

Easement and Title Information provided by Stewart Title Guaranty Company, Commitment No. 03007119A-C2, dated June 10, 2004.

CITY OF GRAND JUNCTION APPROVAL

This plat of DESERT WEST SUBDIVISION, a subdivision of a part of the City of Grand Junction. County of Mesa, State of Colorado, is approved and accepted this day of August A.D., 2004.

City Manager

CLERK AND RECORDER'S CERTIFICATE


STATE OF COLORADO SS SS

I hereby certify that this instrument was filed in my office at $\frac{4:32}{}$ o'clock

P.M., August 2, A.D., 2005, and was duly recorded in Book 3957

Page No. 431 Reception No. 2267365 Drawer No. RR-11 Fees: 410.00 + 1.00

Clerk and Recorder



OLORADO PROFESSIONAL LAND SURVEYOR

DESERT WEST SUBDIVISION

OF LOTS 12 AND 13 LOCATED IN BLOCK 3, WESTGATE PARK SUBDIVISION NW1/4 SECTION 10, T1S, R1W, UM GRAND JUNCTION, MESA COUNTY, COLORADO

LANDesign[©]

DATE: May, 2004

ENGINEERS . SURVEYORS . PLANNERS 244 NORTH 7th STREET
GRAND JUNCTION, COLORADO 81501 (970) 245-4099 PROJ. NO. 2003-60 SURVEYED DRAWN CHECKED SHEET

> RAD RSK