# condominium map of MONUMENT PARK CONDOMINIUM No. 2

#### CERTIFICATION

Monument Park Condominium Association Inc, a Colorado non-profit corporation is the owner of a tract of land situated within the City of Grand Junction, Mesa County, Colorado, being more particularly described as follows:

All of MONUMENT PARK CONDOMINIUM as recorded in Book 4079 at Pages 409 -411, Reception No. 2297497, of the Mesa County records, EXCEPT Condominium Units A1, A2 and A3.

The owners certify that this Condominium Map of Monument Park Condominium No. 2 has been prepared pursuant to the purposes stated in the Declaration for Monument Park Condominium No. 2 as recorded in Book <u>4/37</u> Pages <u>7-9</u> in the Clerk and Recorder's Office of Mesa County, Colorado.

Monu	ument	Park C	ondo <del>mini</del>	um Asso	ociation	Inc.
	$\bigwedge$	10		2 D		
By:	U.	oth	~~~~~~~~~~~~~~~~~~~~~~~~~~~~~~~~~~~~~~	tet		
Title:	M	ana	eer			
		(	5			

STATE OF COLORADO) COUNTY OF MESA ) The foregoing owner's certificate was acknowledged before me this 13<sup>th</sup> of <u>April</u> A.D., 2005 by <u>Arthur Paste</u> Witness my hand and official sea Address 786 Valley Cl. Grand Junction Co pisos My commission expires 4-21.09 JOHN.

#### LIENHOLDERS RATIFICATION OF PLAT

The undersigned, hereby certifies that it is a holder of a security interest upon the property hereon described and does hereby join in and consent to the dedication of the land described in said dedication by the owners thereof and agrees that its security interest which is recorded in Book 3869 at Page 463 of the public records of Mesa County, Colorado, shall be subordinated to the dedications shown hereon.

By:	Main	0005 1992 TH	AUST		
Title:	Trustee	Views			
STATE OF Colorad					
COUNTY OF MESA	) ss )				
The foregoing Lien	holders Ratifica	ition was ackno	wledged be:	fore me this 13	;th
	A.D., 2005 by_	Nan Wood	wledged bei IS	fore me this <u>13</u>	;th
of <u>April</u> Witness my hand an	A.D., 2006 by d official seal	Nan Wood	ls ·	6	;th 
of <u>April</u> Witness my hand an Address <u>486 V</u>	A.D., 2006 by_ d official seal alley C4G	Nan Wood Sli I. mand Junctin	ls ·	6	;th 
of <u>April</u> Witness my hand an	A.D., 2006 by_ d official seal alley C4G	Nan Wood Sli I. mand Junctin	ls ·	6	;th
of <u>April</u> Witness my hand an Address <u>486 V</u>	A.D., 2006 by_ d official seal alley C4G	Nan Wood Sli I. mand Junctin	ls ·	6	<i>th</i>
of <u>April</u> Witness my hand an Address <u>486 V</u>	A.D., 2006 by_ d official seal alley C4G	Nan Wood Sli I. mand Junctin	ls ·	6	5

NOTICE: According to Colorado law you must commence any legal action based upon any defect in the survey within three years after you first discover such defect. In no event may any action based upon any defect in this survey be commenced more than ten years from the date of this certification/statement shown hereon.  

 State of Colorado County of Mesa

 We, Meridian Land Title, LLC a title insurance company, as duly licensed in the State of Colorado, hereby certify that we have examined the title to the hereon described property, that we find the title to the property is vested in Monument Park Condominium Association, Inc. a Colorado non-Poriti corporation; that the current taxes have been paid; that all mortgages not satisfied or released of record or otherwise terminated by law are shown hereon and that there are no other encumbrances of record; that all easements, reservations and right-of-ways of record are shown hereon.

 Date:
 AfRIL 12, 2004

 Meridian Land Title, LLC

 Wr.
 Meridian Land Title, LLC

 Date:
 AfRIL 12, 2004

 Meridian Land Title, LLC

 Under the company of record are shown hereon.

 Date:
 AfRIL 12, 2004

 Meridian Land Title, LLC

 Wr.
 Meridian Land Title, LLC

 Wr.
 Title:
 LAWRENCE 3. VENT

 Title:
 Title EXAMINER
 2. VENT

 This condominium map of MONUMENT PARK CONDOMINIUM No. 2 a condominium in the City of Grand Junction, County of Mesa, State of Colorado, is approved and accepted on the of day of April
 2005.

#### CLERK AND RECORDER'S CERTIFICATE

I hereby certify that this instrument was filed for recording in my office at <u>8:34</u> o'clock<u>A.M.</u>, this <u>19th</u> day of <u>April</u> A.D. 2006, and is duly recorded in Book No.<u>4137</u> at pages <u>4-6</u>. Reception No. <u>2312279</u>. Fee<u>\$ 30.00 + 1.00</u> Drawer No. <u>KK-102</u>

Deputy

City Manager

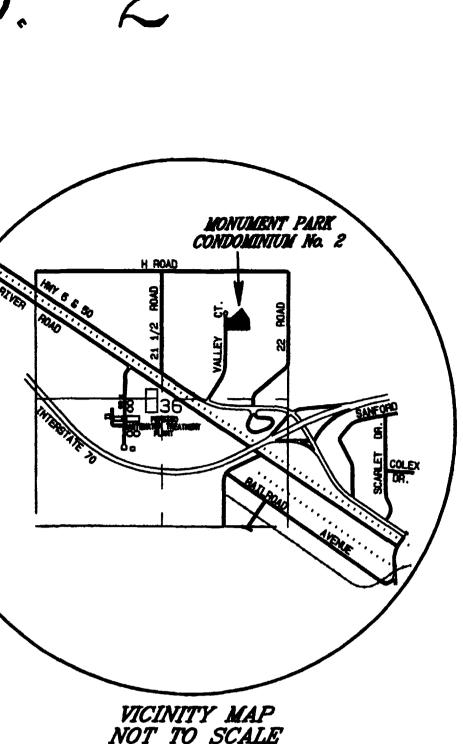
Clerk and Recorder

#### CONDOMINIUM NOTES

Except for the Units, everything within the condominium boundary will be classified as General Common Element.

NOTICE: According to Colorado law you must commence any legal action based upon any defect in the survey within three years after you first discover such defect. In no event may any action based upon any defect in this survey be commenced more than ten years from the date of the certification / statement shown hereon.



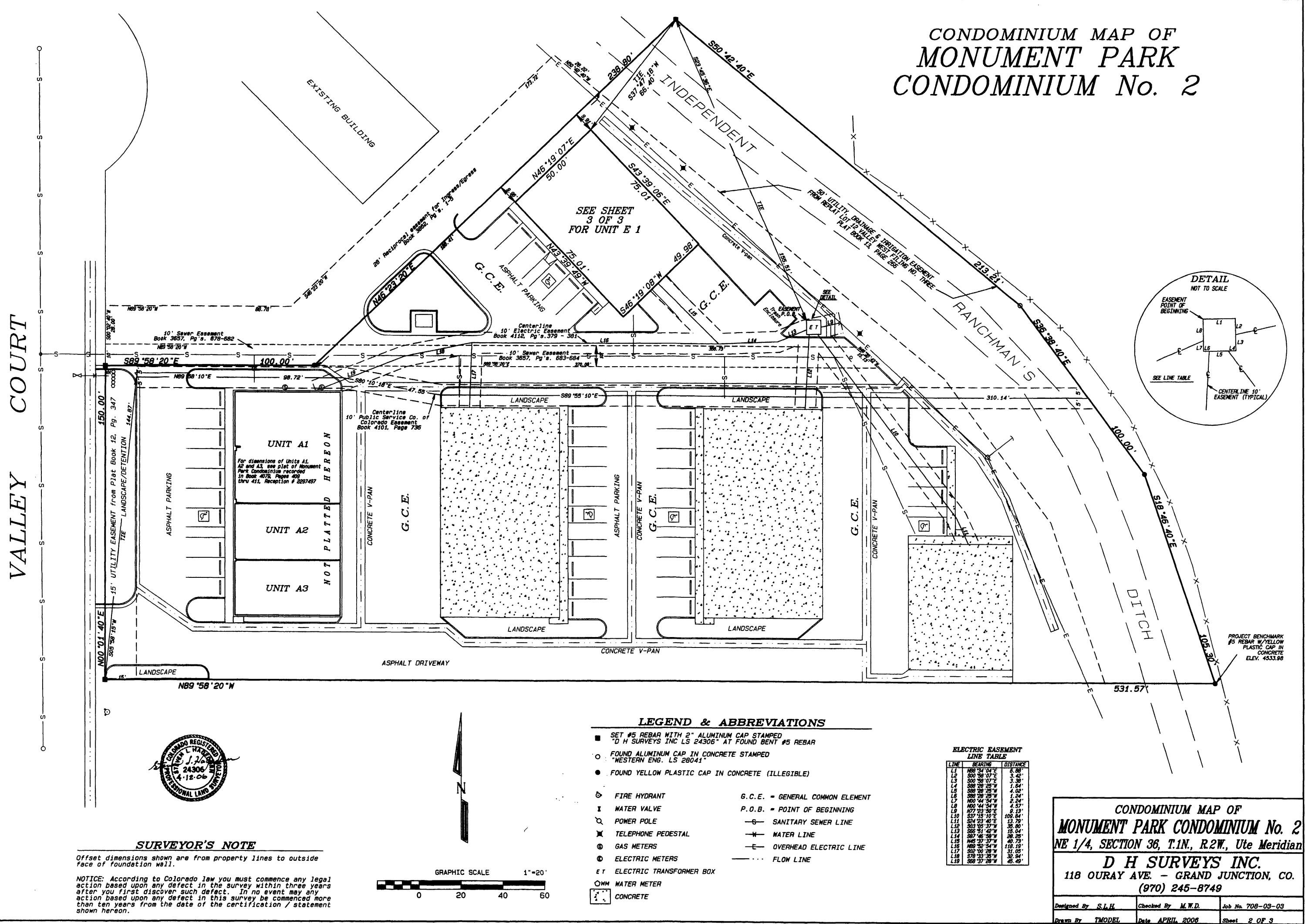


### SURVEYOR'S STATEMENT

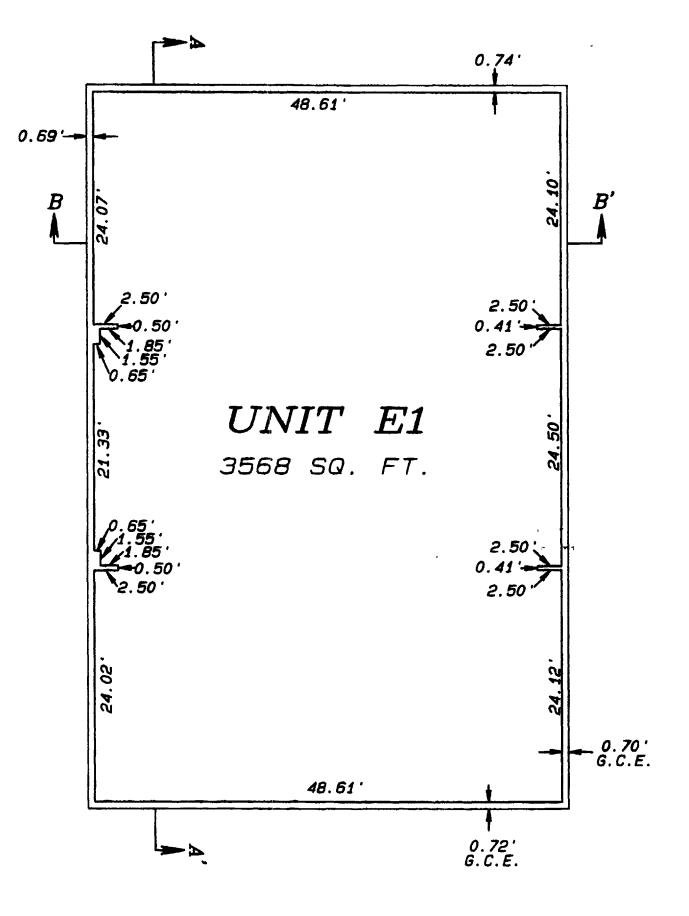
I. Steven L. Hagedorn, a Professional Land Surveyor licensed in the State of Colorado, do hereby state that this map was prepared under my direct supervision, that it depicts the vertical and horizontal locations of each unit shown hereon, and that it was made from measurments upon and within the existing structures. This map contains all the information required by C.A.S. 38-33.3-209. The improvements and units shown hereon are substantially complete.



MONUMENT I NE 1/4, SECTIO D I	IDOMINIUM MAI PARK CONDOM N 36, T.1N., R.2 I SURVEY AVE. – GRAND (970) 245–874	INIUM No. 2 W., Ute Meridian S INC. JUNCTION, CO.
Designed By S.L.H.	Checked By M.W.D.	JOB NO. 708-03-03
Drawn By TMODEL	Date APRIL, 2006	Sheet 1 OF 3
	0	1313801.tif



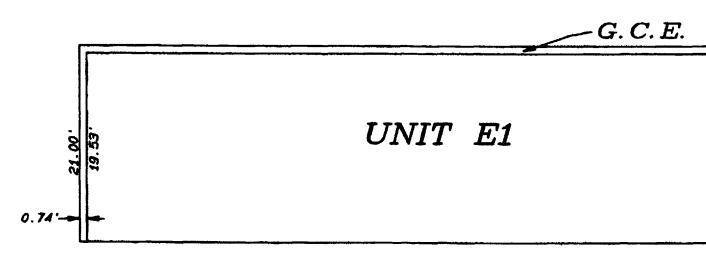
01313802 fif

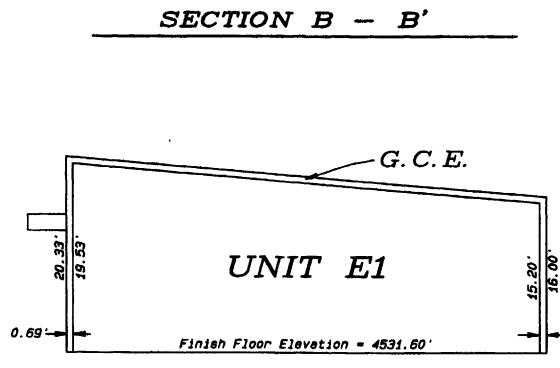


NOTICE: According to Colorado law you must commence any legal action based upon any defect in the survey within three years after you first discover such defect. In no event may any action based upon any defect in this survey be commenced more than ten years from the date of this certification/statement shown hereon.

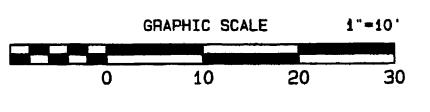
## CONDOMINIUM MAP OF MONUMENT PARK CONDOMINIUM No. 2

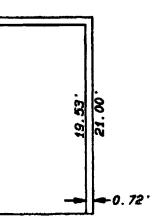
SECTION A - A'











CONDOMINIUM MAP OF						
MONUMENT PARK CONDOMINIUM No. 2						
NE 1/4, SECTIO	N 36, T.1N., R.2	W., Ute Meridian				
D H SURVEYS INC. 118 OURAY AVE. – GRAND JUNCTION, CO. (970) 245–8749						
Designed By S.L.H.	Checked By M.W.D.	Job No. 708-03-03				
Drawn By TMODEL	Date APRIL 2006	Sbeet 3 OF 3				