### CONDOMINIUM MAP OF

# MONUMENT PARK CONDOMINIUM No. 5

#### CERTIFICATION

Monument Park Condominium Association Inc, a Colorado non-profit corporation is the owner of a tract of land situated within the City of Grand Junction, Mesa County, Colorado, being more particularly described as follows:

All of MONUMENT PARK CONDOMINIUM as recorded in Book 4079 at Pages 409 - 411, Reception No. 2297497, of the Mesa County records, EXCEPT Condominium Units A1, A2, A3 as recorded in Book 4079 at Pages 409-411, Reception No. 2297497, Unit E1, as recorded in Book 4137 at Pages 4-6, Reception No. 2312279, Unit D1 as recorded in Book 4169 at Pages 120-122, Reception No. 2320001 and Units B1, B2, B3, and B4 as recorded in Book 4209 at Pages 473-475, Reception No. 2329139.

The owners certify that this Condominium Map of Monument Park Condominium No. 5 has been prepared pursuant to the purposes stated in the Declaration for Monument Park Condominium No. 5 as recorded in Book <u>#231</u> Pages <u>301-303</u> in the Clerk and Recorder's Office of Mesa County, Colorado.

Monument Park Condominium Associa	tion Inc.
By: \ \ \ \ \ \ \ \ \ \ \ \ \ \ \ \ \ \ \	
of the all	
itle: (101.6) 05-	


STATE OF COLORADO)
) 55
COUNTY OF MESA )

The foregoing owner's certificate was acknowledged before me this 3th day of Avgust A.D., 2006 by Arthur Pastel

Witness my hand and official seal Notary Public

Address Ho Valley Ct. CT CO 81505

My commission expires 4:21.09



#### LIENHOLDERS RATIFICATION OF PLAT

The undersigned, hereby certifies that it is a holder of a security interest upon the property hereon described and does hereby join in and consent to the dedication of the land described in said dedication by the owners thereof and agrees that its security interest which is recorded in Book 3869 at Page 463 of the public records of Mesa County, Colorado, shall be subordinated to the dedications shown hereon.

WOODS 1992 TRUST

Title: Trustee



COUNTY OF Mesa }s

The foregoing Lienholders Ratification was acknowledged before me this 1311 day of A.D., 2006 by Non Woods

Witness my hand and official seal

Address How Vally Ct CT (0 81505)

My commission expires 4:21:2005.

We, Meridian Land Title, LLC a title insurance company, as duly licensed in the State of Colorado, hereby certify that we have examined the title to the hereon described property, that we find the title to the property is vested in Monument Park Condominium Association, Inc. a Colorado non-profit corporation; that the current taxes have been paid; that all mortgages not satisfied or released of record or otherwise terminated by law are shown hereon and that there are no other encumbrances of record; that all easements, reservations and right-of-ways of record are shown hereon.

TITLE CERTIFICATION

Date: AUGUST 16, 2006

State of Colorado County of Mesa

By:

LAWRENCE D. VENT

Title: EXAMINER/ MERIDIAN LAND THE, LLC

CITY APPROVAL

This condominium map of MONUMENT PARK CONDOMINIUM No. 5 a condominium in the City of Grand Junction, County of Mesa, State of Colorado, is approved and accepted on the 17 day of August 2006.

Daved Varby City Managery

City Mayor

#### CLERK AND RECORDER'S CERTIFICATE

I hereby certify that this instrument was filed for recording in my office at 10:48 o'clock AM., this 22nd day of August A.D. 2006, and is duly recorded in Book No. 4231 at page 298-300.

Reception No. 2334017 . Fee\$ 30.00 + 1.00 Drawer No. KK-111

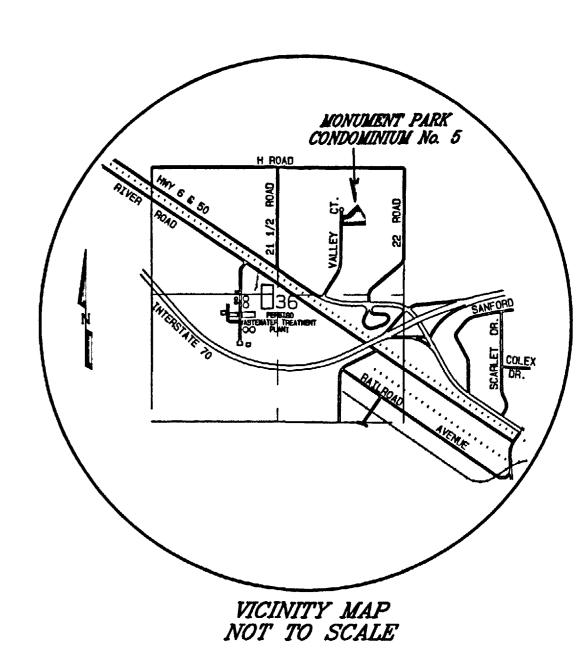
Deputy

Clerk and Recorder

#### CONDOMINIUM NOTES

Except for the Units, everything within the condominium boundary will be classified as General Common Element.

NOTICE: According to Colorado law you must commence any legal action based upon any defect in the survey within three years after you first discover such defect. In no event may any action based upon any defect in this survey be commenced more than ten years from the date of the certification / statement shown hereon.



#### SURVEYOR'S STATEMENT

I, Steven L. Hagedorn, a Professional Land Surveyor licensed in the State of Colorado, do hereby state that this map was prepared under my direct supervision, that it depicts the vertical and horizontal locations of each unit shown hereon, and that it was made from measurments upon and within the existing structures. This map contains all the information required by C.R.S. 38-33.3-209. The improvements and units shown hereon are substantially complete.



TMODEL

CONDOMINIUM MAP OF

MONUMENT PARK CONDOMINIUM No. 5

NE 1/4, SECTION 36, T.1N., R.2W., Ute Meridian

D H SURVEYS INC.

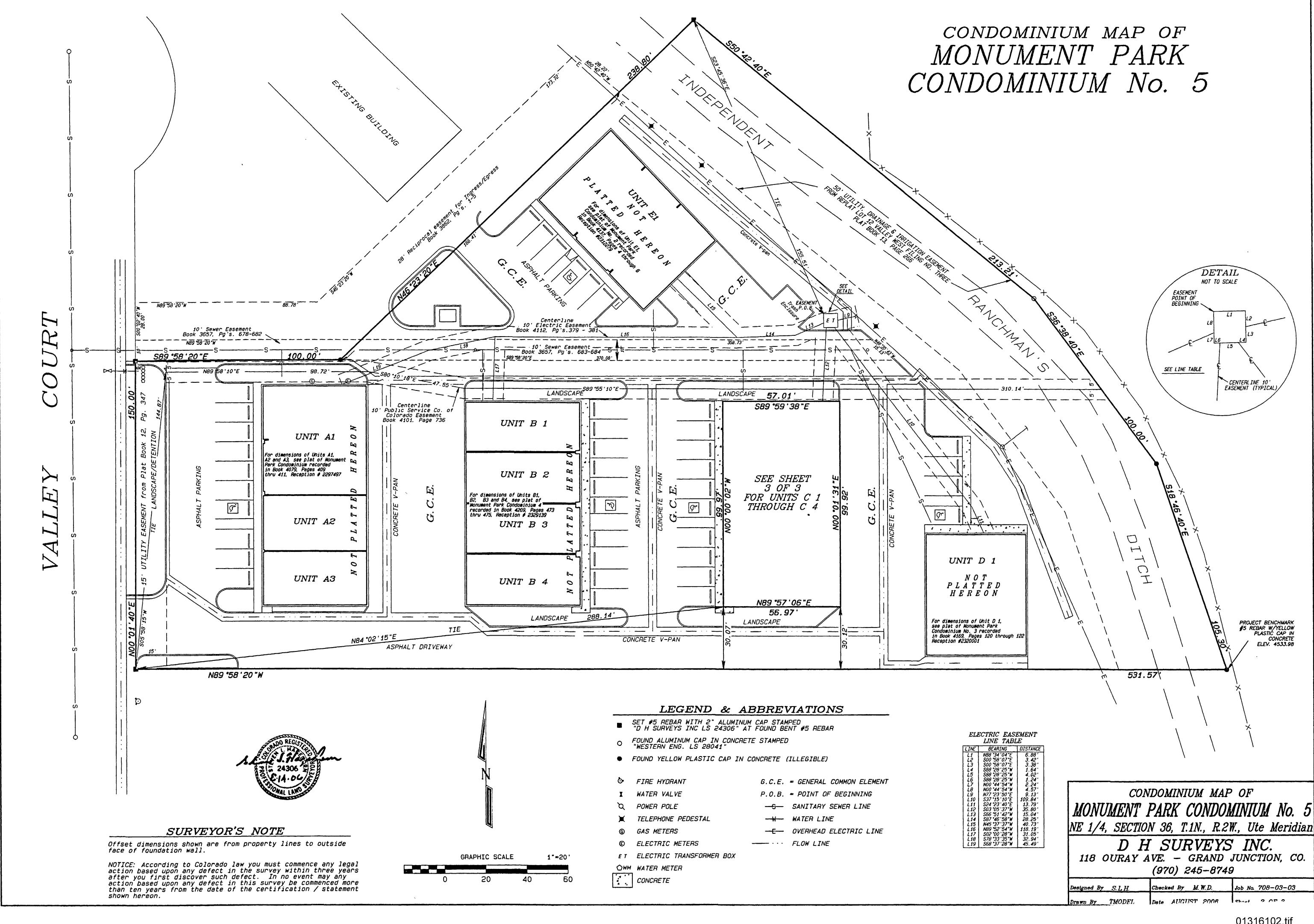
118 OURAY AVE. — GRAND JUNCTION, CO.

(970) 245-8749

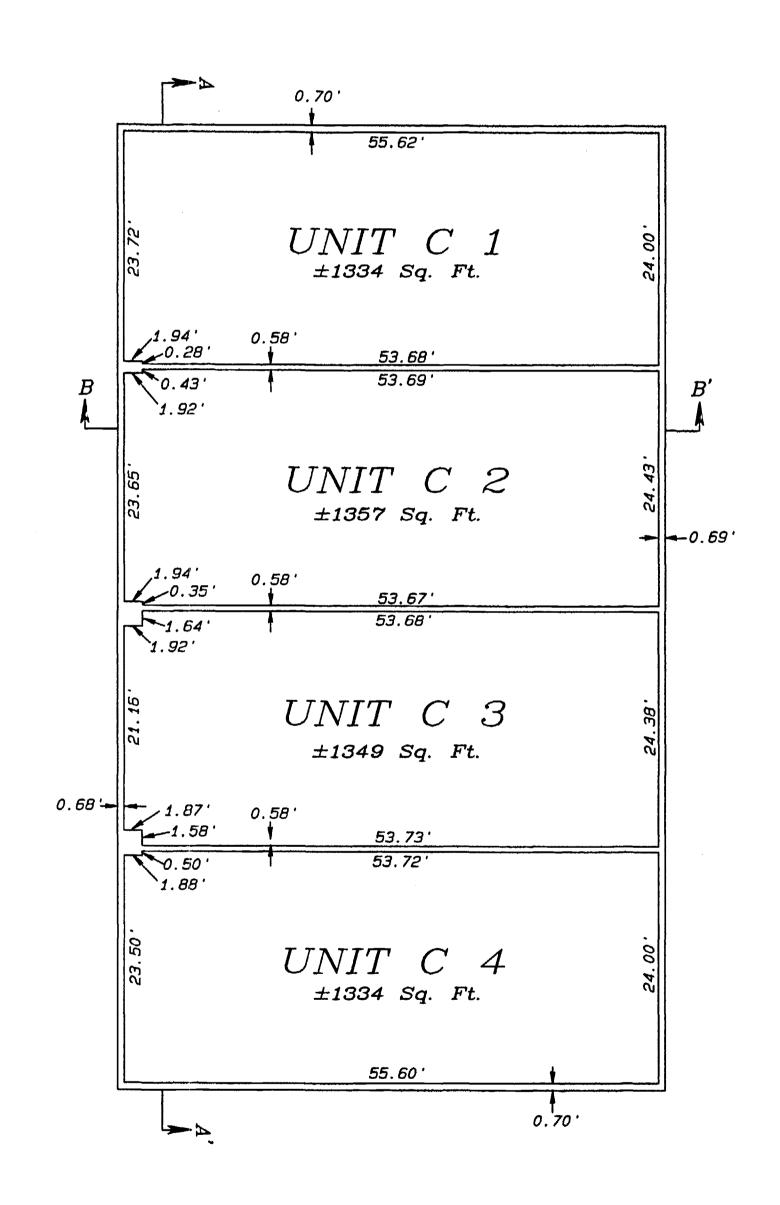
Designed By S.L.H. Checked By M.W.D. Job No. 708-03-03

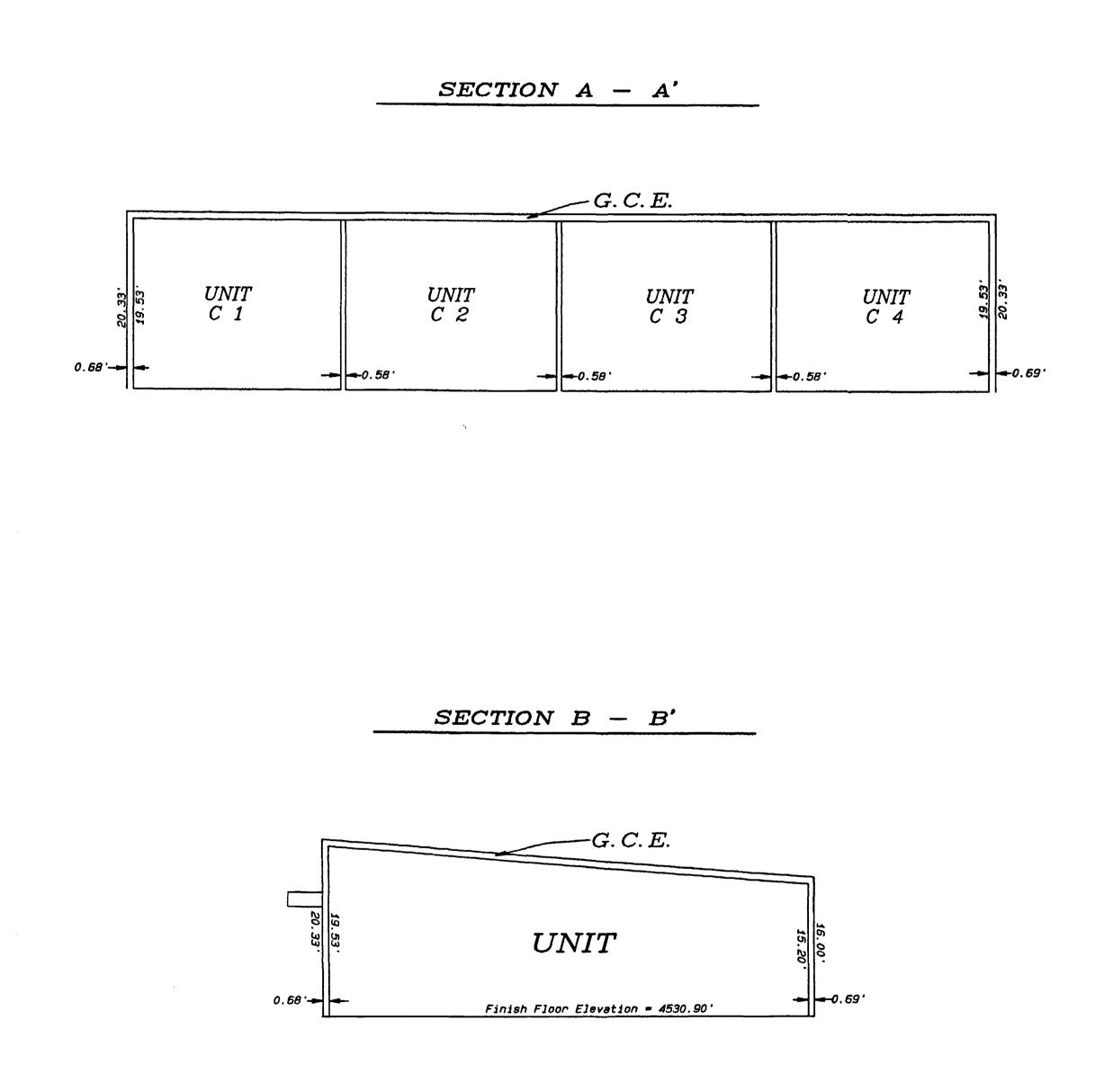
Date AUGUST, 2006


Sheet 1 OF 3



## MONUMENT PARK CONDOMINIUM No. 5









CONDOMINIUM MAP OF MONUMENT PARK CONDOMINIUM No. 5 NE 1/4, SECTION 36, T.1N., R.2W., Ute Meridian D H SURVEYS INC.
118 OURAY AVE. - GRAND JUNCTION, CO. (970) 245-8749

Designed By S.L.H.

Checked By M. W.D. Job No. 708-03-03 Drawn By TMODEL 01316103 tif

NOTICE: According to Colorado law you must commence any legal action based upon any defect in the survey within three years after you first discover such defect. In no event may any action based upon any defect in this survey be commenced more than ten years from the date of this certification/statement shown hereon.