CONDOMINIUM MAP OF RIDGE PROPERTY CONDOMINUM

SW 1/4, SECTION 8, T1S, R1E, UTE MERIDIAN City of Grand Junction, Mesa County, Colorado

CERTIFICATION

Jurenda Homes LLC ("Declarant") is the owner of a tract of land situated in the SW 1/4 of Section 8, Township 1 South, Range 1 East of the Ute Meridian, City of Grand Junction, Mesa County, Colorado, being more particularly described as follows:

Lot 2 of Ridge Property Simple Subdivision as recorded in Book 3976 at Page 966 of the Mesa County records.

The owner certifies that this Condominium Map of Ridge Property Condominium, has been prepared pursuant to the purposes stated in the Declaration for Ridge Property Condominium.

Davis Managing

MERRIE SARLEY

STATE OF COLORADO)
(COUNTY OF MESA)

The foregoing owner's certificate was acknowledged before me this dof Sect A.D., 2006 by Jurenda Homes LLC

Witness my hand and official seal Notary Public

Address 359 Notary Public

My commission expires 6-6-99

CONDOMINIUM NOTES

The vertical boundary of each unit continues through the roof of the single story structure.

NOTICE: According to Colorado law you must commence any legal action based upon any defect in the survey within three years after you first discover such defect. In no event may any action based upon any defect in this survey be commenced more than ten years from the date of the certification / statement shown hereon.

To be completed by the City of Grand Junction personnel.
The accuracy of this information is the responsibility
of the City of Grand Junction.

in Book <u>4245</u> at Pages <u>18/</u>

TITLE CERTIFICATION

State of Colorado County of Mesa

We, Meridian Land Title, LLC a title insurance company, as duly licensed in the State of Colorado, hereby certify that we have examined the title to the hereon described property, that we find the title to the property is vested to Jurenda Homes LLC; that the current taxes have been paid; that all mortgages not satisfied or released of record or otherwise terminated by law are shown hereon and that there are no other encumbrances of record; that all easements, reservations and right-of-ways of record are shown hereon.

Date: Aucust 31, 2004

BY: LAWRENCE D. VENT/EXAMINER MERIDIAN LAND TITLE, LLC

CITY APPROVAL

This condominium map of RIDGE PROPERTY CONDOMINIUM a condominium in the City of Grand Junction, County of Mesa, State of Colorado, is approved and accepted on the $\underline{6^{M}}$ day of $\underline{September}$, 2006

Acting City Manager

City Mayor

CLERK AND RECORDER'S CERTIFICATE

I hereby certify that this instrument was filed for recording in my office at 4:13 o'clock P.M., this 11 th day of September A.D. 2006, and is duly recorded in Book No. 4245 at page 177-178 Reception No. 2337174 . Fee\$ 20.00 + 1.00 Drawer No. KC-1/3

Deputy

Clerk and Recorder

LIENHOLDERS RATIFICATION OF PLAT

The undersigned, Wells Fargo Bank, National Association hereby certifies that it is a holder of a security interest upon the property hereon described and does hereby join in and consent to the dedication of the land described in said dedication by the owners thereof and agrees that its security interest which is recorded in Book 4093 at Page 799 and Book 4093 at Page 810 of the public records of Mesa County, Colorado shall be subordinated to the dedications shown hereon.

Its: Vice hinds

__ FOR: Wells Fargo Bank, National Assertat

STATE OF COLORADO)

COUNTY OF MESA)

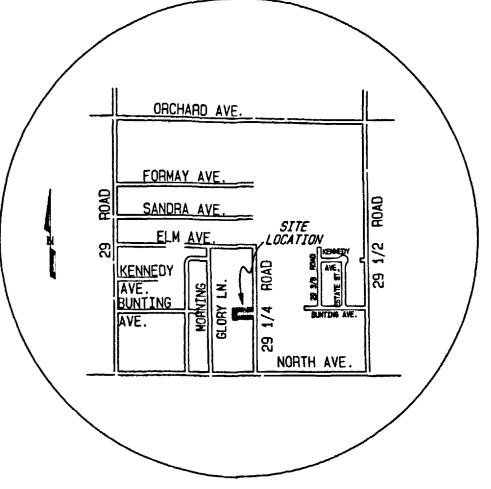
of Sept A.D., 2006 by Thomas Rentural

Wells Fargo Bank as its V. P.

Witness my hand and official seal Notary Public Address 359 Cair Street

My commission expires 6-16-2009

Notary Public



VICINITY MAP NOT TO SCALE

SURVEYOR'S STATEMENT

I, Steven L. Hagedorn, a Professional Land Surveyor licensed in the State of Colorado, do hereby state that this map was prepared under my direct supervision, that it depicts the vertical and horizontal locations of each unit shown hereon, and that it was made from measurments upon and within the existing structures. This map contains all the information required by C.R.S. 38-33.3-209. The improvements and units shown hereon are substantially complete.



RIDGE PROPERTY CONDOMINIUM

SW 1/4, SECTION 8, TIS, RIE, UTE MERIDIAN City of Grand Junction, Mesa County, Colorado

D H SURVEYS INC.

118 OURAY AVE. - GRAND JUNCTION, CO. (970) 245-8749

Designed By S.L.H. Checked By M.W.D. Job No. 212-05-04

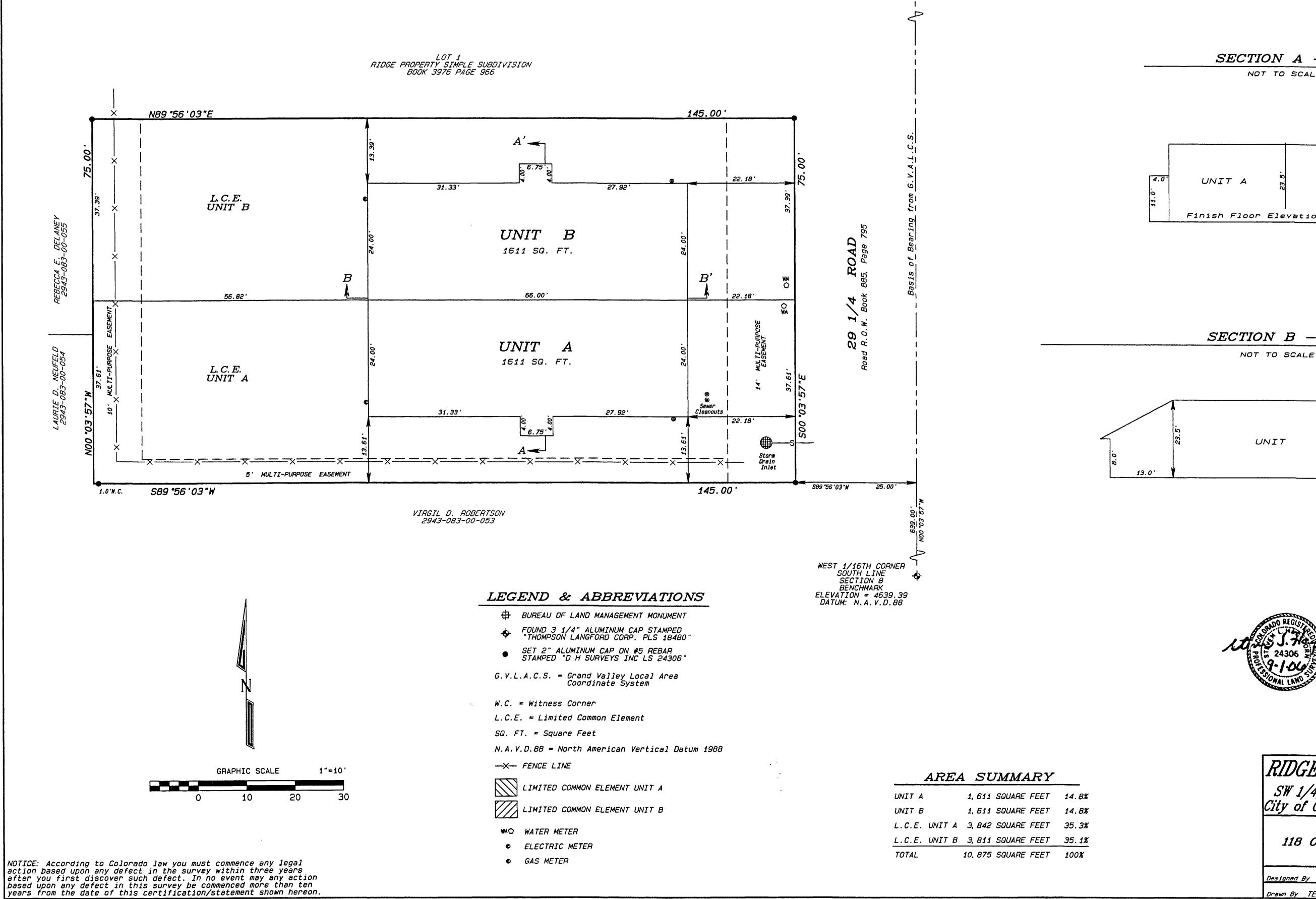
Drawn By TERRAMODEL Date AUGUST, 2006 Sheet 1 OF 2

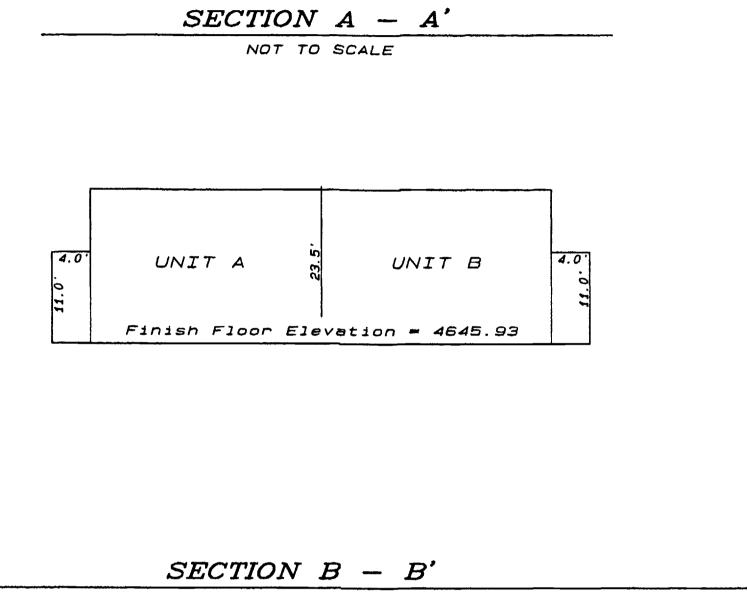
See Sheet 2 of 2 for Condominium Map. Cross-sections and Legend.

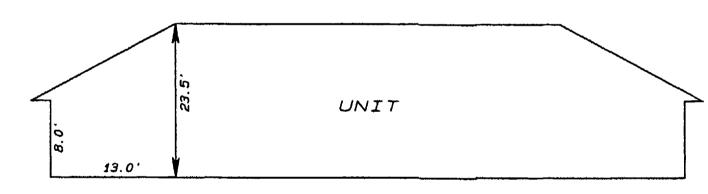
CONDOMINIUM MAP OF RIDGE PROPERTY CONDOMINIUM

SW 1/16TH CORNER SECTION 8

SW 1/4, SECTION 8, T1S, R1E, UTE MERIDIAN City of Grand Junction, Mesa County, Colorado









RIDGE PROPERTY CONDOMINIUM SW 1/4, SECTION 8, TIS, RIE, UTE MERIDIAN City of Grand Junction, Mesa County, Colorado

D H SURVEYS INC. 118 OURAY AVE. - GRAND JUNCTION, CO.

(970) 245-8749 Designed By S.L.H. Checked By M. W. D. Job No. 212-05-04