RECORDED IN BOOK 4344 AT PAGE 798 & 799

CERTIFICATION

Wylie R. Miller and Carrie J. Miller("Declarant") are the owners of a tract of land situated in the SW 1/4 SE 1/4 of Section 4, Township 1 South, Range 1 West of the Ute Meridian, City of Grand Junction, Mesa County, Colorado, being more particularly described as follows:

Unit A, Monument Plaza Condominiums Phase I, as recorded in Book 4344 at Page 798 & 799, City of Grand Junction, Mesa County, Colorado. Said unit contains 1.25 acres more or less.

The owners certify that this Condominium Map of Monument Plaza Condominiums, Phase II has been prepared pursuant to the purposes stated in the Condominium Declaration of Monument Plaza Condominiums.

Owner further certifies that there are no lienholders of record.

STATE OF COLORADO))ss COUNTY OF MESA

The foregoing owner's certificate was acknowledged before me this $\underline{\mathcal{M}}$ day of May _____A.D., 2007 by Wylie R. Miller and Carrie J. Miller. Witness my hand and official seal (incli las

Notary Public

Address Grand Jot Co My commission expires 9-29-2007



CONDOMINIUM MAP OF MONUMENT PLAZA CONDOMINIUMS, PHASE II A REPLAT OF UNIT A, MONUMENT PLAZA CONDOMINIUMS, PHASE I

TITLE CERTIFICATION

State of Colorado County of Mesa

We, Land Title Guarantee Company, a title insurance company, as duly licensed in the State of Colorado, hereby certify that we have examined the title to the hereon described property, that we find the title to the property is vested to Wylie R. Miller and Carrie J. Miller; that the current taxes have been paid; that all mortgages not satisfied or released of record or otherwise terminated by law are shown hereon and that there are no other encumbrances of record; that all easements, reservations and right-of-ways of record are shown hereon.

Date: May 9, 1007

ER/LANY TITLE MARANTEE CAMPANY

CITY APPROVAL

This condominium map of MONUMENT PLAZA CONDOMINIUMS, PHASE II, a condominium in the City of Grand Junction, County of Mesa, State of Colorado, is approved and accepted on the <u>11</u> day of <u>MAY</u> _____ 2007.

City Manager

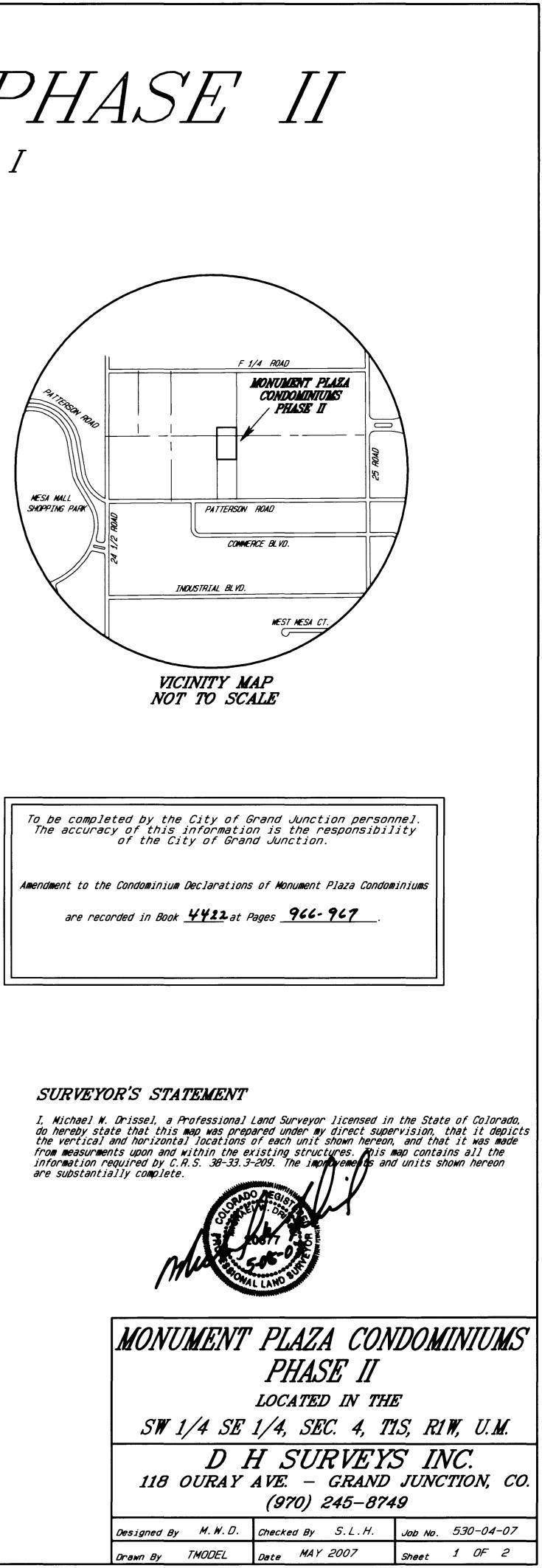
CLERK AND RECORDER'S CERTIFICATE

This plat was accepted for filing in the office of the Clerk and Recorder of Mesa County, Colorado at <u>3:15</u> o'clock P.M., on this <u>1</u> day of <u>MAY</u> A.D. 2007, and was recorded at Reception No. 2380132 Book 4422 and Page 94-95 Drawer No. UU-13 and Fees 10# / C

CONDOMINIUM NOTES

1.) The Condominium Declarations of Monument Plaza Condominiums are recorded in Book 4344 at Page 731. 2.) The Project Benchmark is the S 1/4 corner being a found Mesa County survey marker with an elevation of 4460.48 / NAVD 88. 3.) Except for the Units, the entire condominium boundary will be classified as General Common Element, including walls between units.

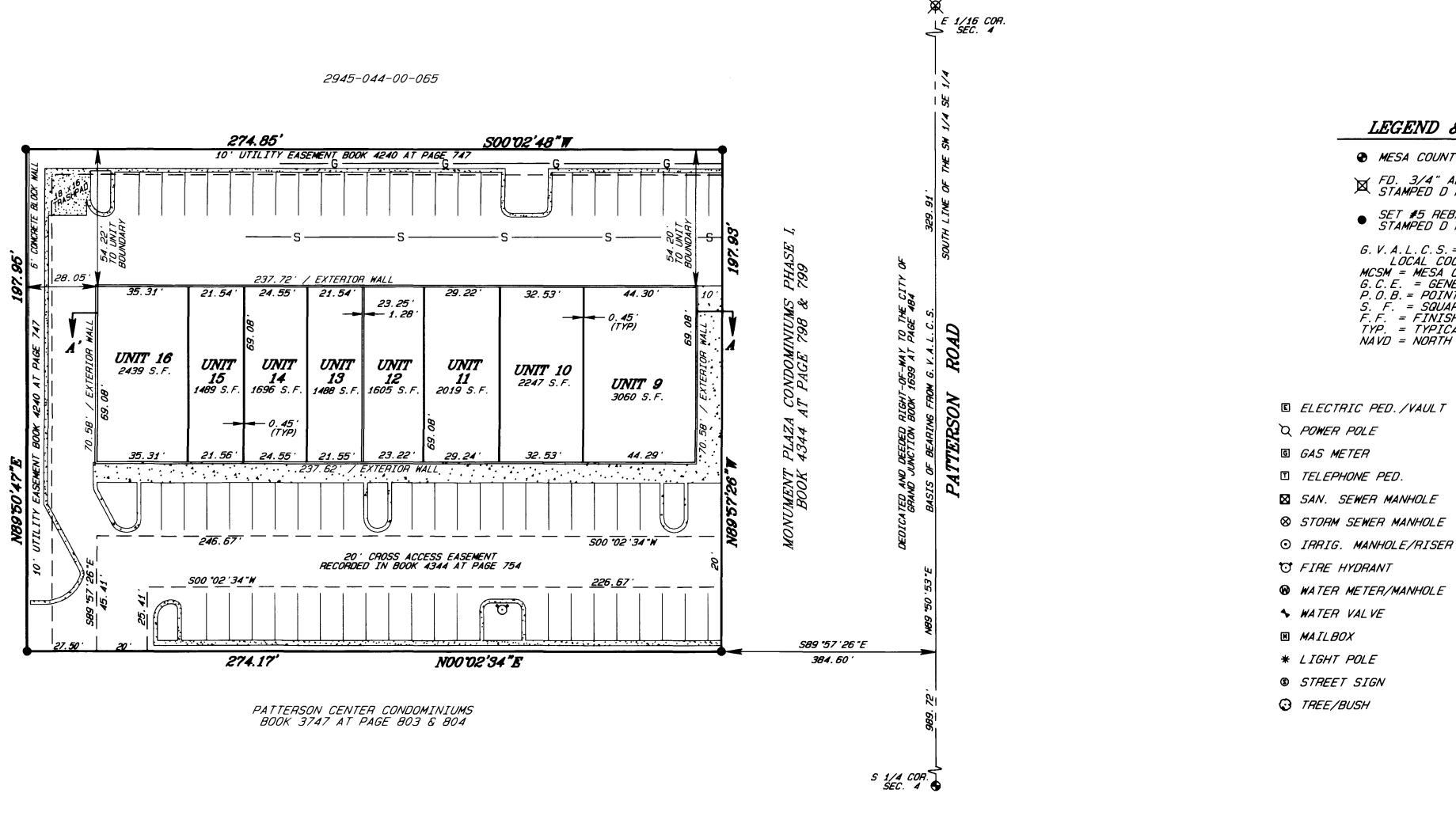
NOTICE: According to Colorado law you must commence any legal action based upon any defect in the survey within three years after you first discover such defect. In no event may any action based upon any defect in this survey be commenced more than ten years from the date of the certification / statement shown hereon.

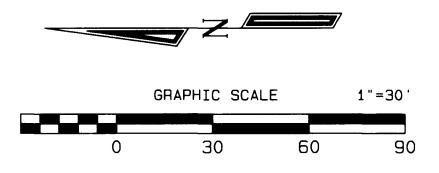


CANYON VIEW

LENS AI

THE GL BOOK



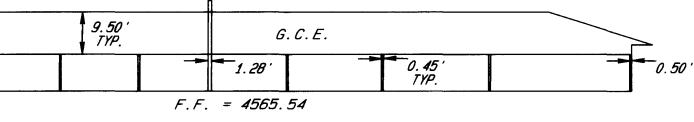


NOTICE: According to Colorado law you must commence any legal action based upon any defect in the survey within three years after you first discover such defect. In no event may any action based upon any defect in this survey be commenced more than ten years from the date of the certification / statement shown hereon.

0.50' 10.79

CONDOMINIUM MAP OF MONUMENT PLAZA CONDOMINIUMS, PHASE II

A REPLAT OF UNIT A, MONUMENT PLAZA CONDOMINIUMS, PHASE I RECORDED IN BOOK 4344 AT PAGE 798 & 799



CROSS SECTION A - A' SCALE 1" = 30'



LEGEND & ABBREVIATIONS

• MESA COUNTY SURVEY MARKER ₩ FD. 3/4" ALUM. CAP ON 3/4" ALUM. ROD STAMPED D H SURVEYS LS 24306 • SET #5 REBAR W/2" ALUM. CAP STAMPED D H SURVEYS LS 24306

G. V. A. L. C. S. = GRAND VALLEY AREA LOCAL COORDINATE SYSTEM MCSM = MESA COUNTY SURVEY MARKER G.C.E. = GENERAL COMMON ELEMENT P.O.B. = POINT OF BEGINNING S. F. = SQUARE FEET F.F. = FINISH FLOOR TYP. = TYPICAL NAVD = NORTH AMERICAN VERTICAL DATUM

-----T----- TELEPHONE/CABLE LINE ---G--- GAS LINE

– IRR – IRRIGATION LINE ----- LIMITS OF ASPHALT - DIRECTION OF FLOW CONCRETE

----E---- ELECTRIC LINE

MONUMENT	" PLAZA COT PHASE II	VDOMINIUMS
LOCATED IN THE		
SW 1/4 SE	1/4, SEC. 4, T	1 <i>S, R1W, U.M.</i>
D H SURVEYS INC. 118 OURAY AVE. – GRAND JUNCTION, CO. (970) 245–8749		
Designed By M.W.D.	Checked By S.L.H.	JOD NO. 530-04-07
Drawn Ry TMODEL	Date MAY 2007	Sheet 2 OF 2