RECEPTION #: 2475115, BK 4791 PG 246 02/06/2009 at 03:53:20 PM, 1 OF 2, R \$20.00 S \$1.00 Janice Rich, Mesa County, CO CLERK AND RECORDER

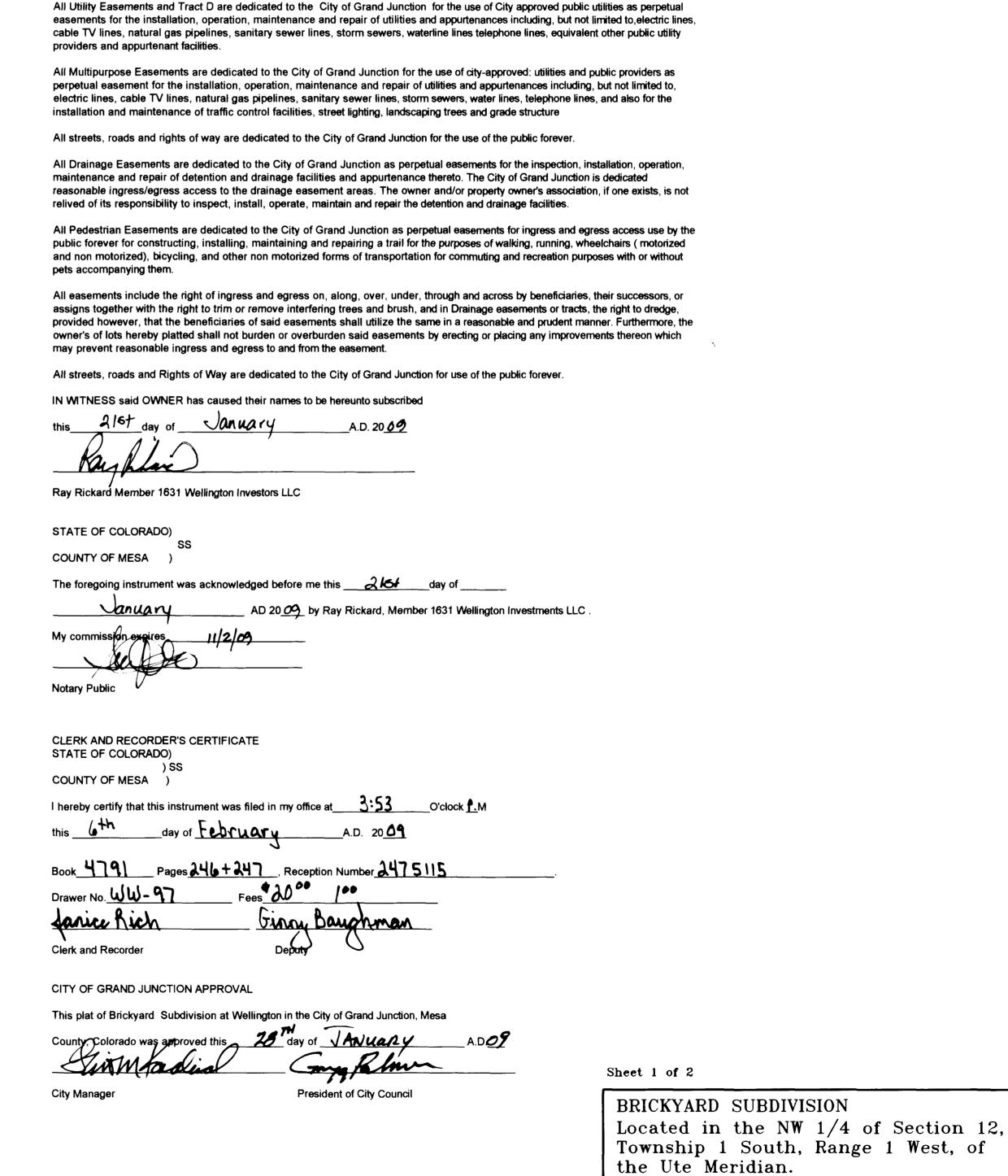
BRICKYARD AT WELLINGTON

A REPLAT OF LOT 2 OF BRICKYARD SUBDIVISION RECORDED IN BOOK 4327 AT PAGE 515 LOCATED IN THE NE 1/4 NW 1/4 OF SECTION 12 TOWNSHIP 1 SOUTH, RANGE 1 WEST OF THE UTE MERIDIAN

SURVEYOR'S CERTIFICATE	
Cecil D. Caster, do hereby certify that the accompanying plat of Brickyard City of Grand Junction and Mesa County Colorado has been prepared under represents a field survey of the same. Cecil D. Caster P. I. S. Number 24	
P.L.S. Number 24943 WALLAND	
Basis of Bearing: A bearing of S89°56'00"E is recorded in Plat Book 15 at F Recorder's Office, between the Mesa County Survey Monuments located at N 1/4 corner of Section 12, Township 1 South, Range 1 West of the Ute Merid	the W 1/16 corner on the North line and
Legal Description and Easements of Record provided by Meridian Land Title	File Number 79810.
FOR CITY USE ONLY	
Type of Document	Book Page
Type of Document Irrigation Easements granted to Brickyard at Wellington Home Owner Associations Type of Document Irrigation Easements granted to Brickyard at Wellington Home Owner Association Type of Document Irrigation Easements granted to Brickyard at Wellington Home Owner Association Type of Document Irrigation Easements granted to Brickyard at Wellington Home Owner Association Type of Document Irrigation Easements granted to Brickyard at Wellington Home Owner Association Type of Document Irrigation Easements granted to Brickyard at Wellington Home Owner Association Type of Document Irrigation Easements granted to Brickyard Irrigation Easements Irrigation Irrigation Irrigation Irrigation Ir	
Irrigation Easements granted to Brickyard at Wellington Home Owner Association Tracts A, B, C, E and F granted to Brickyard at Wellington Home Owners	ation <u>479/ 258</u>

We Meridian Land Title as duly licensed in the State of Colorado, hereby certify that we have examined the Title to the hereon described property, that we find the title to the property vested to 1631 Wellington Investors LLC, the current taxes have been paid; that all mortgages not satisfied or released of record nor otherwise terminated by law are shown hereon and that there are no other encumbrances of record; that all easements, reservations and rights of way of record are shown hereon
Meridian Land Title-LLE GLARMITE COMMNY-GJ
By: Karen a Crisque
Title Examiners signature
Printed Name KAREN A. CRESTIN
Executed this day of
LIEN HOLDER RATIFICATION OF PLAT
The Undersigned hereby certifies that it is a holder of a Security Interest upon the property hereon described and does hereby join in and consent to the dedication of the land described in said dedication by the owners thereof and agree that its security interests which is recorded in Book 4097 at Page 798 of the public records of Mesa County, Colorado shall be subordinated to the dedication shown hereon.
In witness whereof, the said Corporation has caused these presents to be signed by Richard A. Hansen, as Manager
with the authority of its Board Of Directors, this 2D Day of
JANAMEY 2009.
By: for R&B Hansen Investments LLC
State of)
) SS County of
DANUARY 2009 by Richard A, Hansen, as Manager of R&B Hansen Investments.
My commission expires AUGUST 24, 2009
RACHEL S. HAITH

TITLE CERTIFICATION



Know all men by these presents that 1631 Wellington Investors, LLC is the owner of that real property as recorded in Book 4327 at Page

Said real property described as: Lot 2 Brickyard Subdivision as recorded in Book 4327 at page 515, City of Grand Junction, County of

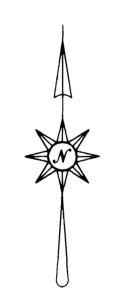
That said owners does hereby dedicate and set apart that real property as labeled on the accompanying plat as follows:

That said owners has caused that real property to be laid out and surveyed as Brickyard Subdivision at Wellington.

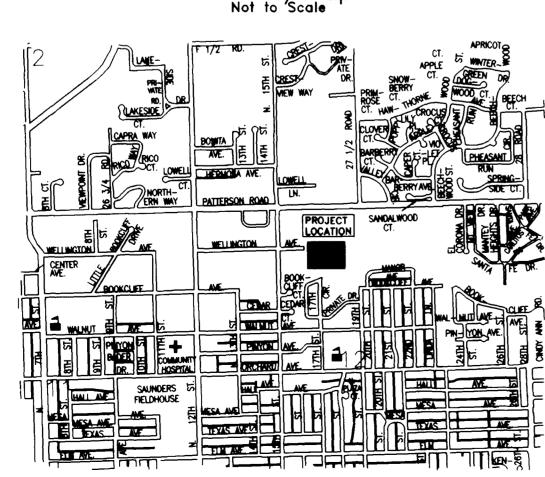
515, in the Mesa County Clerk and Recorder's Office.

That said owners state that all lien holders are represented hereon.


Tracts A, B, C, E and F granted to the Brickyard at Wellington Home Owners Association



Vicinity Map



NOTICE: According to Colorado law you must commence any legal action based upon any defect in this survey within three years after you first discover such defect. In no event, may any action based upon any defect in this survey be commenced more than ten years from the date of the certification shown



Monument Surveying Inc.
741 Rood Ave.
Grand Junction, CO 81501
(970) 245-4189 Fax (970) 245-4674

DESIGNED______FIELD APPROVAL__BKH

DRAWN___CDC ___TECHNICAL APPROVAL_____
CHECKED_CDC __APPROVED_____

PREPARED FOR: Ray Rickard JOB NO.

JOB NO. 05-74

RECEPTION #: 2475115, BK 4791 PG 246 02/06/2009 at 03:53:20 PM, 2 OF 2, R \$20.00 S \$1.00 Janice Rich, Mesa County, CO CLERK AND RECORDER

BRICKYARD AT WELLINGTON

