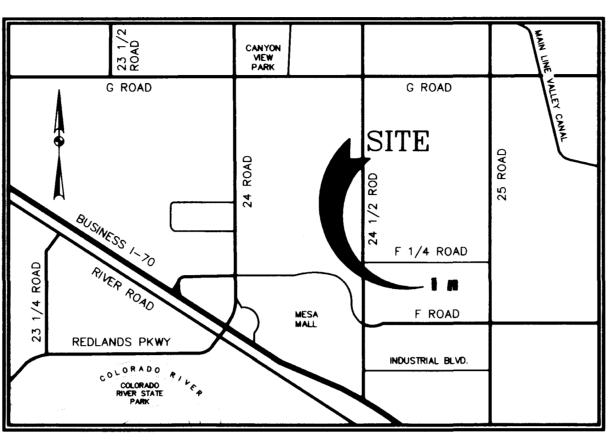
## SUNDANCE VILLAGE SUBDIVISION REPLAT NO. 1

### A REPLAT OF LOTS 31-40, LOTS 76-84 & LOTS 111-119 OF

BLOCK 2, PHASE 2 OF SUNDANCE VILLAGE SUBDIVISION AS RECORDED IN BOOK 4727 AT PAGE 587 LOCATED IN THE SOUTH HALF OF THE SOUTHEAST ONE-QUARTER OF SECTION 4, T. 1 S., R. 1 W. OF THE UTE MERIDIAN, CITY OF GRAND JUNCTION, COUNTY OF MESA, STATE OF COLORADO

SHEET 1 OF 2



VICINITY MAP SCALE: 1"=2000'

<u>OR</u>	CIT	<u>Y 1</u>	JSE	ON	LY	

Associated Recorded Documents Book Page Type						
<u>Book</u>	<u>Page</u>	Type				
	<del></del>					

LAND USE S	UMMARY		
LOTS	1.220	ACRES	100.00%
ROADS	0.000	ACRES	00.00%
TRACTS	0.000	ACRES	00.00%
TOTAL	1.220	ACRES	100.00%

#### STATEMENT OF OWNERSHIP AND DEDICATION

KNOW ALL MEN BY THESE PRESENTS:

The undersigned, Sundance Village, LLC, is the owner of that real property situated in the South Half of the Southeast One—Quarter of Section 4, Township 1 South, Range 1 West Ute Meridian, Mesa County, Colorado, the evidence of ownership of which is demonstrated in an instrument recorded in Book 4119 at Page 41, Reception No. 2308087 of the Mesa County records; said property being more particularly described as follows:

Lots 31—40, Lots 76—84, and Lots 111—119 of Block 2, Phase 2 of Sundance Village Subdivision as recorded in Book 4727, Page 587.

That said owners have by these presents laid out and caused to be surveyed the above described real property as shown hereon, and designates the same as Sundance Village Subdivision Replat No. 1, a subdivision of the City of Grand Junction, County of Mesa, State of Colorado.

That Multi—Purpose Easements and Drainage Easements were dedicated and set apart on the plat of Sundance Village Subdivision as recorded in Book 4727, Page 587 which effect and are depicted on the following lots on this plat: Lots 511 thru 519 and Lot 576.

No new easements or rights-of-way are being dedicated by this plat

Executed this 5th day of March 2009

By: Lordson Corporation, Mngr, by Todd DeNeuic State of Colorado President

County of Mesa )

March 2009 for the aforementioned purposes.

Notary Public

My commission expires:

#### SURVEYOR'S STATEMENT

I, LYNN D. LANTZ, A REGISTERED PROFESSIONAL LAND SURVEYOR IN THE STATE OF COLORADO, DO HEREBY STATE THAT THE PLAT OF SUNDANCE VILLAGE SUBDIVISION REPLAT NO. 1, A SUBDIVISION OF A PART OF THE CITY OF GRAND JUNCTION, STATE OF COLORADO, HAS BEEN PREPARED BY ME AND/OR UNDER MY DIRECT SUPERVISION AND REPRESENTS A FIELD SURVEY OF THE SAME. TO THE BEST OF MY KNOWLEDGE AND BELIEF THIS PLAT CONFORMS TO THE REQUIREMENTS FOR SUBDIVISION PLATS SPECIFIED IN THE CITY OF GRAND JUNCTION LAND DEVELOPMENT CODE AND THE APPLICABLE LAWS OF THE STATE OF COLORADO. THIS STATEMENT IS APPLICABLE ONLY TO THE SURVEY DATA REPRESENTED HEREON, AND DOES NOT REPRESENT A WARRANTY OR OPINION AS TO OWNERSHIP, LIENHOLDERS, OR QUALITY OF TITLE. THIS STATEMENT IS NOT A GUARANTY, EITHER EXPRESSED OR IMPLIED.

LYNN D. LANTZ COLORADO PLS 12046

#### GENERAL NOTES

1) Existing easements shown per plat of Sundance Village Subdivision

2) This survey does not constitute a title search by this surveyor or Souder Miller and Associates. All information regarding ownership, rights—of—way, easements of record, adjoiners, and other documents that may affect the quality of title to this property is from a title commitment prepared by First American Title Company, No. 911—H0109406—900—GTO, Amendment No. 1, dated August 25, 2008.

3) This plat is a representation of the professional opinion of the undersigned surveyor of the location of the property as described in the title documents referenced hereon. The bearings of the boundary lines on the drawing represent the title description rotated to grid north of the Mesa County Local Coordinate System (MCLCS).

#### TITLE CERTIFICATE

State of Colorado

County of Mesa

We, First American Heritage Title Company of Mesa County Inc., a title insurance company, as duly licensed in the State of Colorado, hereby certify that we have examined title to the hereon described property, that we find the title to the property is vested to Sundance Village, LLC; that the current taxes have been paid; that all easements, reservations, and rights of way of record are shown hereon.

Date: 3-5-2009

By: Serathan Berry Examiner

Name and Title

First American Heritage Title Company of Mesa County Inc.

#### CITY APPROVAL

This plat of Sundance Village Subdivision Replat No. 1, a subdivision of the City of Grand Junction, County of

### CLERK AND RECORDERS CERTIFICATE

State of Colorado )

County of Mesa

This Plat was filed for the record in the office of the Clerk and Recorder of Mesa County,


Colorado, at 9:27 o'clock A M., on this 1644 day of March 2009

A.D., and was recorded at Reception No. 2480028 Book 48/2 Page 876.876 Drawer No. 1010-1/16 Fees 2000-1100

By: Janie Frich Dektas Hore
Clerk and Recorder Deputy

#### DECLARATION OF COVENANTS

This property is subject to Covenants, Conditions and Restrictions as set forth in an instrument recorded in Book 4727 at Pages 684 of the Mesa County records.



# SUNDANCE VILLAGE SUBDIVISION REPLAT NO.1

LOCATED IN SE 1/4, SECTION 4
TOWNSHIP 1S, R1W, UTE MERIDIAN
GRAND JUNCTION, MESA COUNTY, COLORADO

DATE:02/06/09 SURVERYED BY: SHEET: 1 OF 2 DRAWNING: JJL



SOUDER, MILLER & ASSOCIATES
529 25½ Road, Stuite B210
Grand Junction, Colorado 81505
Tel: 970-243-6067 - Fax: 970-241-2845
www.soudermiller.com

Serving the Southwest & Rocky Mountains

Albuquerque - Farmington - Las Cruces - Roswell - Santa Fe, NM

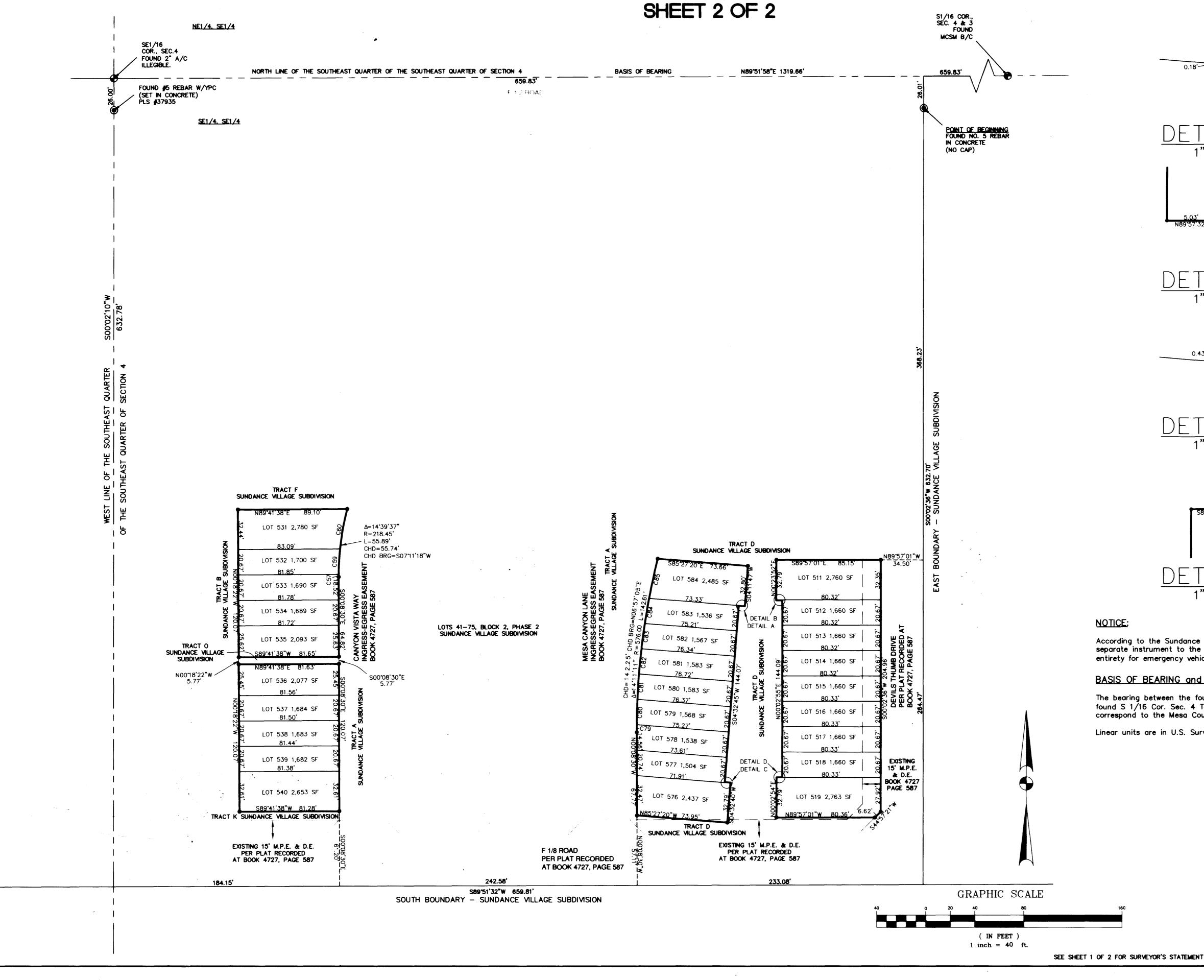
Cortez - Grand Junction - Montrose, CO - Safford, AZ - Monticello, UT

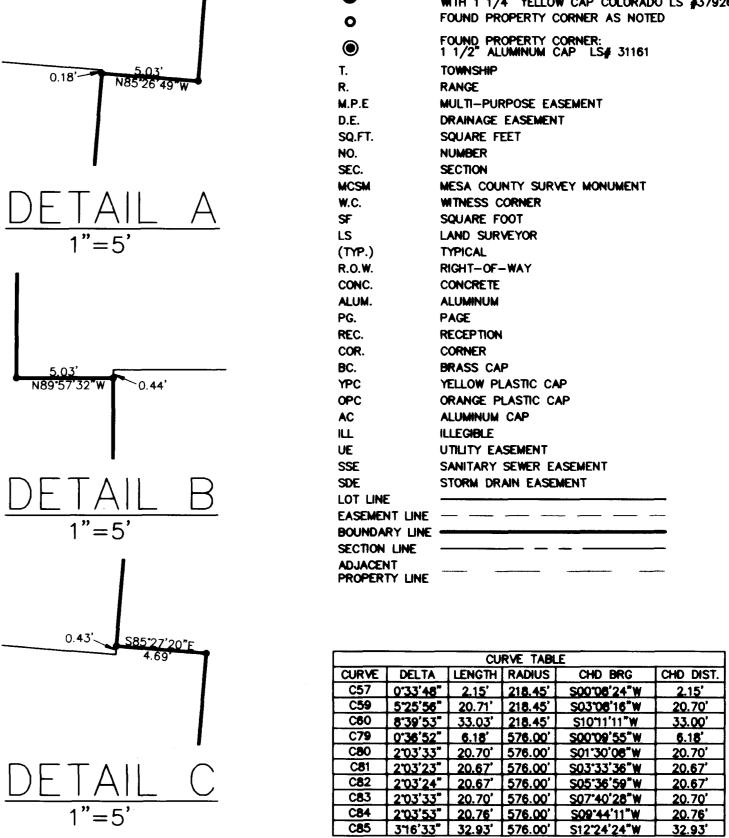
#### NOTICE:

## SUNDANCE VILLAGE SUBDIVISION REPLAT NO. 1

A REPLAT OF LOTS 31-40, LOTS 76-84 & LOTS 111-119 OF

BLOCK 2, PHASE 2 OF SUNDANCE VILLAGE SUBDIVISION AS RECORDED IN BOOK 4727 AT PAGE 587 LOCATED IN THE SOUTH HALF OF THE SOUTHEAST ONE-QUARTER OF SECTION 4, T. 1 S., R. 1 W. OF THE UTE MERIDIAN, CITY OF GRAND JUNCTION, COUNTY OF MESA, STATE OF COLORADO






	LEGEND
•	MCSM SET PROPERTY CORNER #5 REBAR WITH 1 1/4" YELLOW CAP COLORADO LS #3" FOUND PROPERTY CORNER AS NOTED
T. R. M.P.E D.E. SQ.FT. NO. SEC. MCSM W.C. SF LS (TYP.) R.O.W. CONC. ALUM. PG. REC. COR. BC. YPC OPC	WITH 1 1/4" YELLOW CAP COLORADO LS #37 FOUND PROPERTY CORNER AS NOTED  FOUND PROPERTY CORNER: 1 1/2" ALUMINUM CAP LS# 31161  TOWNSHIP RANGE MULTI-PURPOSE EASEMENT DRAINAGE EASEMENT SQUARE FEET NUMBER SECTION MESA COUNTY SURVEY MONUMENT WITNESS CORNER SQUARE FOOT LAND SURVEYOR TYPICAL RIGHT-OF-WAY CONCRETE ALUMINUM PAGE RECEPTION CORNER BRASS CAP YELLOW PLASTIC CAP ORANGE PLASTIC CAP
AC ILL UE SSE SDE LOT LINE EASEMENT LINE BOUNDARY LINE SECTION LINE ADJACENT PROPERTY LINE	ALUMINUM CAP ILLEGIBLE UTILITY EASEMENT SANITARY SEWER EASEMENT STORM DRAIN EASEMENT

According to the Sundance Village Subdivision Plat recorded at Book 4727, Page 587, "Tracts A-O will be conveyed by separate instrument to the owners association for this subdivision. Tracts A—C are a public easement across their entirety for emergency vehicle and personnel ingress and egress granted hereby."

#### BASIS OF BEARING and Linear Units

The bearing between the found SE 1/16 Cor. of Sec. 4, Township 1 South, Range 1 West, of the Ute Meridian, and the found S 1/16 Cor. Sec. 4 Township 1 South, Range 1 West, of the Ute Meridian is assumed to bear N89°51'58"E to correspond to the Mesa County Local Coordinate System.


Linear units are in U.S. Survey Feet defined as exactly one Meter equals 3937/1200 ft.



#### SUNDANCE VILLAGE SUBDIVISION **REPLAT NO.1**

LOCATED IN SE 1/4, SECTION 4 TOWNSHIP 1S, R1W, UTE MERIDIAN GRAND JUNCTION, MESA COUNTY, COLORADO

DATE:02/06/09 SURVERYED BY: SHEET: 1 OF 2 DRAWNING: JJL



#### SOUDER, MILLER & ASSOCIATES 529 25½ Road, Stuite B210 Grand Junction, Colorado 81505

Tel: 970-243-6067 - Fax: 970-241-2845 www.soudermiller.com Serving the Southwest & Rocky Mountains Albuquerque - Farmington - Las Cruces - Roswell - Santa Fe, NM

Cortez - Grand Junction - Montrose, CO - Safford, AZ - Monticello, UT