
CONDOMINIUM MAP OF 516 PALACE ESTATES CONDOMINIUM 589 *59 '23 "E 103.97 UTILITY EASEMEN 38.28 XX X2 L. C. E. L. C. E. UNIT B UNIT B STATE OF COLORADO 516B 29 1/4 ROAD UNIT B GRAPHIC SCALE 1"=10' 30 R01 NOTICE: According to Colorado law you must commence any legal action based upon any defect in this survey within three years after you first discover such defect. In no event may any action based upon any defect in this survey be commenced more than ten years from the date of the certification shown hereon. Address ____ 1.01 589 *49 '08 "E 21.58' 27.65 516A 29 1/4 ROAD UNIT A LEGEND & ABBREVIATIONS L. C. E. L. C. E. ■ FD #5 REBAR W/2" ALUMINUM CAP STAMPED D H SURVEY LS 24306 UNIT A UNIT LECTRIC METER 38.25 C ELECTRIC PEDESTAL ▲ GAS METER **WATER METER** MULTI-PURPOSE EASEMENT CONCRETE 103.97 N89 *59^23 *W L.C.E. (LIMITED COMMON ELEMENT) UNIT A I hereby certify that this instrument was filed for recording in my office at <u>10:31</u> o'clock A.M. this <u>1st</u> day of <u>Sept.</u> A.D. 2006 and is duly recorded in Book No. <u>4139</u> at Page <u>193</u> Reception No. <u>2335784</u> fees #10.00-1.00 Drawer No. <u>KK-112</u> L.C.E. (LIMITED COMMON ELEMENT) UNIT B Janice Ward lerk and Recorder SURVEYOR'S STATEMENT



(SEE TABLE)

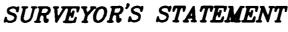
GMS, LLC ("Declarant") is the owner of the following described property, Lot 5, Block Three of Palace Estates Subdivision Filing No. Two, Mesa County, Colorado. The owner certifies that this Condominium Map of 516 PALACE ESTATES CONDOMINIUM has been prepared pursuant to the purposes stated in the Condominium Declaration for

516 Palace Estates Condominium as recorded in Book $\frac{4239}{160}$ at Pages $\frac{160-193}{160}$ in the Clerk and Recorder's Office of Mesa County, State of Colorado. KNOW ALL MEN BY THESE PRESENTS that the Declarant does hereby grant and submit the real property and the easements, together with all improvements thereon, to condominium common interest ownership under the style and name "516 Palace Estates Condominium" with the various portions of such real property and easements being designated for seperate and common ownership as shown on this map and in accordance with the Condominium Declaration.

In witness whereof, the said corporation has caused these presents to be signed by its Same Vice from Jest with the authority of its Board of Directors, this day of 2000.



The foregoing Lienholders Ratification was acknowledged before land Aranna Cliffon KMas Done W of Angent A.D., 2006 by_ Lor Vice Procident Equilable Savings and Lean Witness my hand and official seal Association Notary Public Address My commission expires 3-15-10 AUBLIC O



I, Steven L. Hagedorn a Professional Land Surveyor licensed in the State of Colorado, do herby state that this map was prepared under my direct supervision, that it depicts the vertical and horizontal locations of each unit shown hereon, and that it was made from measurments upon and within the existing structures. This map also contains all the information required by C.R.S. 38-33.3-209.



OWNER'S CERTIFICATION

Michael L. McGinnis, Member



COUNTY OF MESA)

The forgoing owner's certificate was acknowledged before me this AS ______day of A.D., 2006 by Michael L. McGinnis Witness my hand and official seal Agrica han Notary Public

My commission expires ______

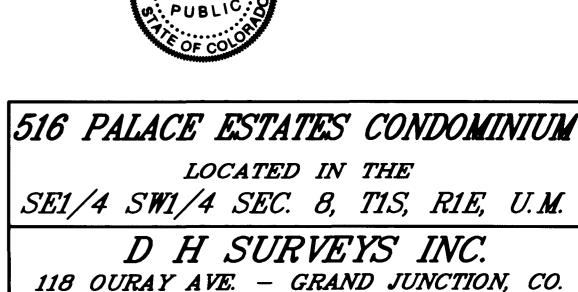
LIENHOLDERS RATIFICATION OF PLAT

The undersigned, Equitable Savings and Loan Association hereby certifies that it is a holder of a security interest upon the property hereon described and does hereby join in and consent to the dedication of the land described in said dedication by the owners thereof and agree that its security interest which is recorded in Book 4204 at Page 207 of the public records of Mesa County, Colorado shall be subordinated to the dedications shown hereon.

Equitable Savings and Lean Association

Its Server Vise Fresidan

STATE OF COLORADO COUNTY OF Lariner



Designed By A. VP. Checked By S.L.H.

Drawn By TMODEL

(970) 245-8749

Date AUGUST, 2006 Sheet 1 OF 1

Job No. 397-05-04

on,	that	it de	picts
	hat it		
also	o cont	aıns	all