#### CITY OF GRAND JUNCTION, COLORADO

### ORDINANCE NO. 2826

## AN ORDINANCE ANNEXING TERRITORY TO THE CITY OF GRAND JUNCTION, COLORADO

# NORTHRIDGE ADDITION ANNEXATION APPROXIMATELY .49 ACRES LOCATED AT 412 NORTHRIDGE DRIVE

WHEREAS, on the  $\underline{1st}$  day of  $\underline{February}$ , 1995 the City Council of the City of Grand Junction considered a petition for the annexation of the following described territory to the City of Grand Junction; and

WHEREAS, a hearing on the petition was duly held after proper notice on the 15th day of March, 1995; and

WHEREAS, the City Council determined that said territory was eligible for annexation and that no election was necessary to determine whether such territory should be annexed.;

NOW, THEREFORE, BE IT ORDAINED BY THE CITY COUNCIL OF THE CITY OF GRAND JUNCTION, COLORADO:

That the property situate in Mesa County, Colorado, and described to wit:

A parcel of land situate in the SW 1\4 of Section 2, Township 1 South, Range 1 West of the Ute Meridian, Mesa County, Colorado, being more particularly described as follows:

Beginning at the northeast corner of Lot 8, Block 6 of Northridge Estates Filing No. Three as recorded in Plat Book 11 at Pages 327 and 328 of the records of the Mesa County Clerk and Recorder, whence the West 1\4 corner of Section 2, Township 1 South, Range 1 West of the Ute Meridian bears N 69°03'32" W, 1407.76 feet; thence along the southerly Right-of-Way of the Grand Valley Canal S 85°37'21" E, 151.25 feet to a point; thence along the west line of a parcel of land as described in Book 1830 at Page 580 of the records of the Mesa County Clerk and Recorder S 00°02'00" E, 134.80 feet to a point on the south line of a parcel of land as described in Book 1130 at Page 556 of the records of the Mesa County Clerk and Recorder; thence along said south and north Right-of-Way line of Northridge Drive S 89°51'27" W, 150.80 feet to the southeast corner of said Lot 8, Block 6; thence along the east line of said Lot 8, Block 6 N 00°02'10" W, 146.72 feet to the Point of Beginning. Said parcel contains 0.49 acres more or less

be and is hereby annexed to the City of Grand Junction, Colorado.

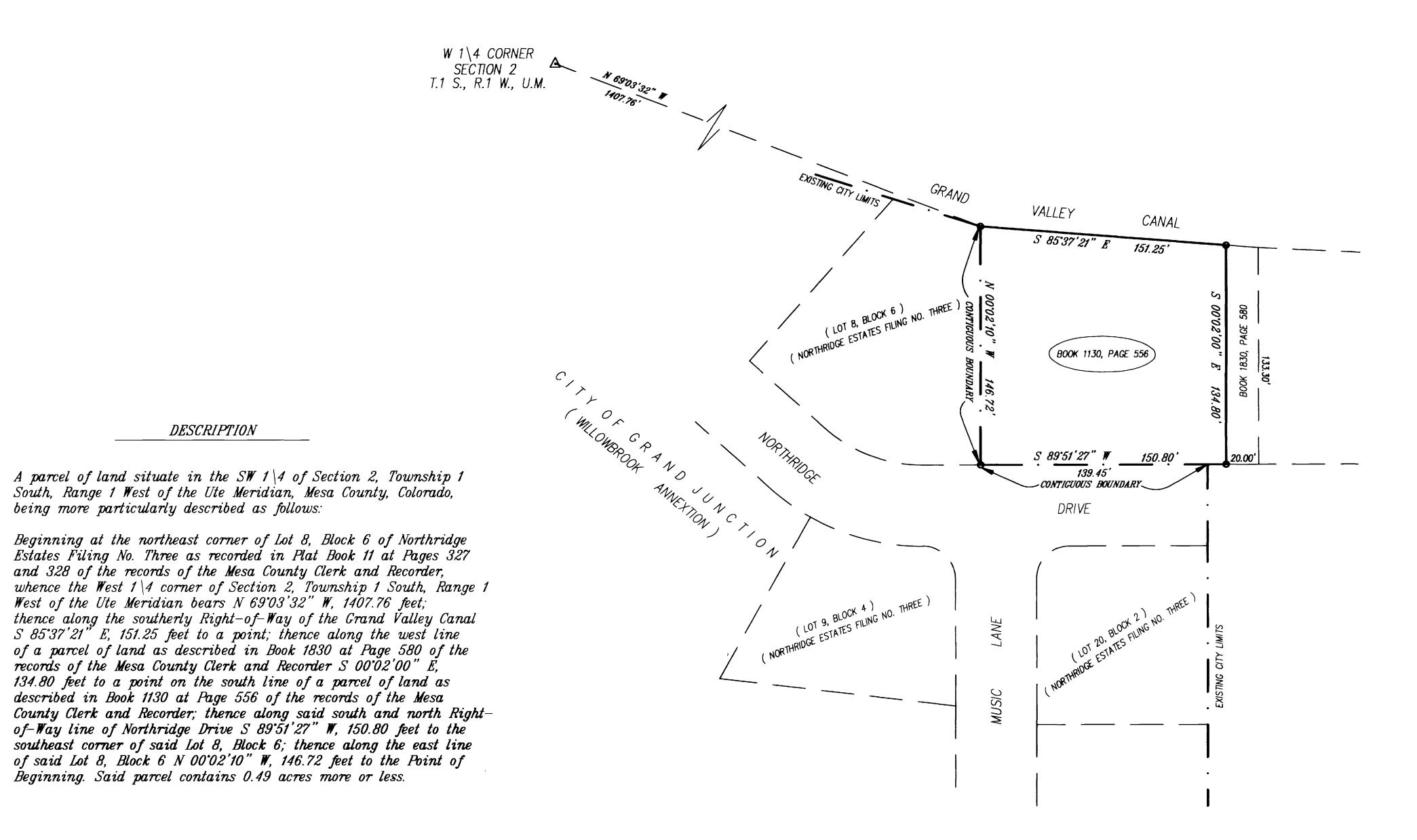
INTRODUCED on first reading on the 15th day of March, 1995


ADOPTED and ordered published this 5th day of April, 1995.

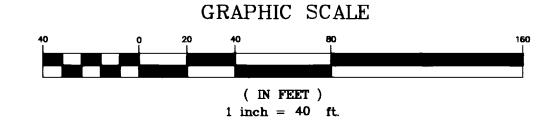
Attest:	/s/	R.T.	Mantlo
	President	of the Council	

 $\frac{\text{/s/ Stephanie Nye}}{\text{City Clerk}}$ 

### NORTHRIDGE ADDITION ANNEXATION







LEGEND

ANNEXATION BOUNDARY

EXISTING CITY LIMITS

AREA OF ANNEXATION

ANNEXATION PERIMETER

CONTIGUOUS BOUNDARY

538.52 FEET

AREA IN SQUARE FEET AREA IN ACRES

286.17 FEET 21227.05

0.49

ORDINANCE NUMBER

2826

DESCRIPTION

being more particularly described as follows:

A parcel of land situate in the SW 1\4 of Section 2, Township 1 South, Range 1 West of the Ute Meridian, Mesa County, Colorado,

of a parcel of land as described in Book 1830 at Page 580 of the

of said Lot 8, Block 6 N 00°02'10" W, 146.72 feet to the Point of Beginning. Said parcel contains 0.49 acres more or less.

records of the Mesa County Clerk and Recorder S 00.02'00" E, 134.80 feet to a point on the south line of a parcel of land as described in Book 1130 at Page 556 of the records of the Mesa

EFFECTIVE DATE

MAY 7, 1995

SCALE

1" = 40'

The Description(s) contained herein have been derived from subdivision plats and deed descriptions as they appear in the office of the Mesa County Clerk and Recorder. This plat does not constitute a legal survey, and is not intended to be used as a means for establishing or verifying property boundarylines.

JAMES L. SHANKS DIRECTOR OF PUBLIC WORKS & UTILITIES

DESCRIPTION	<u>DATE</u>	DRAWN BYSRP	DATE 01\10\95
REVISION A		CHECKED BY	_ DATE
REVISION 🛕REVISION 🟂		APPROVED BY	_ DATE
REVISION A		FIELD BOOK NO	_ PAGE

DEPARTMENT OF PUBLIC WORKS AND UTILITIES ENGINEERING DIVISION CITY OF GRAND JUNCTION, COLORADO

NORTHRIDGE ADDITION ANNEXATION

SHEET NO. \_\_\_\_1 OF \_\_\_\_1 FILE NO. NAA.DWG