## **Table of Contents**

File	e	1978-0060			
Dat	te	8/21/00 Pro	ject	Nam	ic: Spring Valley - #5
	-				
r e s e n	S c a n n e	ISYS retrieval system. In some instances, not all entries designated to be scanned are present in the file. They are also documents specific to certain files, not found on the standard list. For this reason, a checklist has been included.  Remaining items, (not selected for scanning), will be marked present on the checklist. This index can serve as			
•	a	quick guide for the contents of each file.			
		Files denoted with (**) are to be located using the ISYS (			
X	X	in full, as well as other entries such as Ordinances, Resolu *Summary Sheet – Table of Contents	tion	is, I	soard of Appeals, and etc.
	-	Application form			
	$\dashv$	Receipts for fees paid for anything			
$\dashv$	$\dashv$	*Submittal checklist			
$\dashv$	$\dashv$	*General project report			
	T	Reduced copy of final plans or drawings			
		Reduction of assessor's map			
_	_	Evidence of title, deeds			
_		*Mailing list Public notice cards			
$\dashv$	$\dashv$	<u> </u>			
$\dashv$	$\dashv$	Record of certified mail  Legal description			
$\dashv$		Appraisal of raw land			
	$\dashv$	Reduction of any maps – final copy			
		*Final reports for drainage and soils (geotechnical reports	s) _		
		Other bound or nonbound reports			
_		Traffic studies			
_		Individual review comments from agencies			
	_	*Consolidated review comments list  *Petitioner's response to comments			
		*Petitioner's response to comments  *Staff Reports  *Planning Commission staff report and exhibits  *City Council staff report and exhibits			
7	┪				
7					
		*Summary sheet of final conditions			
		*Letters and correspondence dated after the date of final	ap]	pro	val (pertaining to change in conditions or
		expiration date)  DOCUMENTS SPECIFIC TO TH	TE	TY	EVELODMENT FILE.
		DOCUMENTS SPECIFIC TO TH	112	יט	EVELOTIVENT FILE:
X	X	Follow-Up Form	X	X	Letter from Katy McIntyre to Paul Barru - 12/10/79
x		Review Sheets	X	х	Letter from Loring Knutson, Corn Construction to Paul Barru- 11/30/74
X	X	Letter from Karl Metzner to Paul Barru - 6/29/78	X	х	Letter from Ronald Rish to Robert Gerlofs - 7/3/78
X	x	Letter from James Wysocki to Paul Barru - 2/15/80	X	X	Planning Commission Minutes - ** - 6/27/78
X	x	Letter from Ronald Rish to Robert Gerlofs – 10/7/80 – List of physical deficiencies observed	X	X	Letter from Karl Metzner to Paul Barru – 6/29/78
Х	X	Letter from Ronald Rish to Robert Gerlofs - 10/21/80 - re: inspection	X		Sanitary Sewer Plans
X	X	Letter from Robert Gerlofs to Ron Rish – 12/3/79	X		Site Plan
X	X	Letter from Ronald Rish to David Durant - 3/2/78			
X	X	Letter from Ronald Rish to Paul Barru – 12/17/79			
X	X	Letter from James Patterson to Paul Barru – 1/2/80	L_		
X	X	Memo from Karl Mctzner to Ron Rish – 8/9/79	<u> </u>		
X	Х	Memo from Jim Patterson to Ron Rish – 12/27/79			
X	X	Letter from Paul Barru to Ronald Rish - 12/20/79	<u> </u>		

Karer please ! ( =



City of Grand Junction. Colorado 81501 250 North Fifth St., 303 243-2633

60-20-10

March 2, 1978

Mr. David C. Durant C. E. Maguire 760 Horizon Drive Grand Junction, CO 81501

Dear Dave:

Re: Spring Valley Subdivision-Filing No. 4

The streets and storm sewers constructed in the above subdivision were final inspected on November 28, 1977, and our recent reinspection showed that apparently all deficiencies have been corrected. We have received the required construction test results and they are satisfactory. We have also received the as-built drawings for the improvements.

The one remaining item of unfinished work is to construct the not yet curb, gutter and sidewalk on the east side of 27½ Road to the reen acceptance of the filing as shown on your plans. As discussed with you, this work will be completed no later than June 1, 1978. CE More in light of all the complete of a

In light of all the above, and with the understanding the unfinished work mentioned above will be completed as agreed, the street and stormdrainage facilities for Spring Valley Filing No. 4 are accepted by the City, and we are now responsible for the maintenance of those facilities.

Thanks for your cooperation in these matters.


Very truly yours,

Ronald P. Rish, P.E. City Engineer-Public Works

RPR/hm

cc - Paul Barru
Del Beaver
Doug Cline
Pharel Green
John Kenney
Jim Patterson

\_



## BARRU HOMES INC.

PIO BOX 368 - - GRAND JUNCTION, COLORADO 81501 OFFICE ADDRESS 728 South 10th Street - PHONE 303 - 245 4114

April 3, 1978

City of Grand Junction City Hall, 5th & Rood 250 North 5th Grand Junction, Colorado 81501

#### Gentlemen:

In order to comply with the resolution of the City Council of Dec. 21, 1977 accepting Spring Valley Filing #5 for final plating, we hereby commit ourselves and agree to do the following things:

- 1. On that portion of 28 Road that borders on the East side of the Spring Valley Subdivision, we stand prepared to install to City specifications vertical curb and gutter and patch in blacktop to the existing roadway upon anappropriately designed base; or participate in the total redevelopment of that road by providing vertical curb and gutter, road base and blacktop for up to one-half of a standard thirty four foot road section as prescribed in the City standards.
- 2. With a submission of filing #6 of the Spring Valley Subdivision, we will present the City Engineer a proposal for the final design of 28 Road for the entire length from the beginning of the Spring Valley Subdivision on the South to F 3/4 Road on the North.
- 3. In order to insure that we have the capability to do the work required, we will provide a letter of credit from our bank to cover the items we have committed to do in #1 above as they are called for by the City within the time frame limitations set forth in the section immediately following this.
- 4. Should we plat the entire remaining area of Spring Valley prior to the initiation of such a request by the City, we hereby agree, as called for in the above resolution, to stand ready to do this work for a period of one year after completion of development. The completion of development for purposes of defining the one year period shall be deemed not to begin until

Page Two April 3, 1978 City of Grand Junction

the final filing has been plated and the development work called for in that filing has been completed in accordance to City standards and submitted to the City and other utilities for appropriate acceptance and certification of completion.

5. We will do either one for that portion of Spring Valley that has been plated along 28 Road upon notification by the City that they deem the time appropriate, and with a reasonable lead time. That time shall not exceed sixty days from the advent of suitable weather for this type of work.

We wish to express our appreciation for the City Council's recognition of the problems involved in obtaining Federal Housing Administration and Veterans Administration financing and allowing us to fulfil our obligation to the City in this matter. The benifactors will be the home owners along 28 Road who will in fact be able to finance their homes more advantageously through programs provided by these agencies.

Very truly yours,

BARRU HOMES, INC.

Paul S. Bann

Paul S. Barru President

William H. Nelson

Secretary

For Discovery 76

Frank N. Nisley

Prosident

Douglas Holling

Secretary

PB/db

June 29, 1978

Mr. Paul Barru BARRU HOMES P. O. Box 368 Grand Junction, Colorado 81501

Re: FILE #60-59 FINAL PLAT, SPRING VALLEY FILING #5 (REPLAT)

Dear Paul,

The Grand Junction Planning Commission, at the regularly scheduled meeting of June 27, 1978, approved the replat of Spring Valley #5 as submitted except for the addition of a 7 foot easement across the northerly portion of Lot 7, Block 10.

This item will be heard before the Grand Junction City Council on July 19, 1978 at 7:30 p.m.

Sincerely,

Karl G. Metzner

Flanner I

KGM:cjr

>cc: Tom Logue

Paragon Engineering



City of Grand Junction. Colorado 81501 250 North Fifth St., 303 243-2633 July 3, 1978

Mr. Robert P. Gerlofs Paragon Engineering, Inc. P. O. Box 2872 825 Rood AVenue Grand Junction, CO 81501

Dear Bob:

Re: Spring Valley Filing No. 5

As requested, I have reviewed the revised detailed construction plans for streets and storm drains as submitted on May 22, 1978, and re-submitted on June 19, 1978, following a discussion in your office on May 31, 1978, concerning the drainage calculations and 100 year flood routing. All comments of my letter of May 11, 1978, have been adequately addressed as far as the plans are concerned. The only item which has not been addressed to my knowledge is that there is no storm drainage easement provided for the 30 inch drain tile and the detention pond outlet pipe system where these facilities extend outside of the subdivision near the southwest corner of Filing No. 5. The City will not be responsible for maintenance of facilities which are not within rights of way or appropriate easements. (This was item 16 of my May 11, 1978, review letter.)

Consider the construction plans as submitted on June 19, 1978, to be approved by this office for construction. Thanks for your cooperation in these matters and if questions or significant construction problems develop please do not hesitate to call on us. Upon completion of construction notify us for a final inspection. Submission of test results as required in the City Specifications and cronar as-built drawings will also be necessary prior to City acceptance of the constructed facilities.

Very truly yours,

Ronald P. Rish, P.E. City Engineer-Public Works

RPR/hm

cc - Paul Barru

<u>Del Beaver</u>

John Kenney

Jim Patterson

Jim Wysocki



City of Grand Junction. Colorado 81501 250 North Fifth St., 303 243-2633 February 26, 1979

Mr. Robert P. Gerlofs Paragon Engineering, Inc. P. O. Box 2872 Grand Junction, CO 81501

Dear Bob:

Re: 28 Road and Cortland Avenue adjacent to Spring Valley Filings
Nos. 5 and 6

I have reviewed the profiles and typical sections for Cortland Avenue (F 3/4 Road) and 28 Road as submitted to me by Steve Heald and have the following comments:

- 1. The profiles proposed for both 28 Road and Cortland Avenue appear reasonable and seem to fit the existing road profiles closely enough that utility relocations may not be a major problem. I assume vertical curves will be provided at all P.I.'s on Cortland Avenue as you have on 28 Road.
- 2. The grade shown at Applewood Street seems to fit the Applecrest plans.
- 3. Storm drainage will outlet at the west end of Cortland Avenue improvements into the existing ditch which is at elevation 4743.12 vs. the 4747.00 pavement elevation.
- 4. Storm drainage outletting of 28 Road into the Spring Valley streets, the existing ditch on the east side and the proposed catch basin in storm sewer SD on the west side seems reasonable.
- 5. No pavement sections have been proposed. Pavement calculations based on soils tests should be prepared. I would recommend that rather than "feathering" pavement on the existing F 3/4 Road mat, it would be better to cut the existing pavement in a neat line and construct a constant new section to that line. Grade irregularities could be accommodated by varying the cross-slope between the cut-line and crown-line as necessary between limits of 0.015 and 0.040 ft. per ft.
- 6. Agreements to date with your client and current City Council policy have been that the development is responsible for the cost of one-half of a standard residential street which includes 17 feet of mat. Additional width may be required because of street designation and the City would stand the added cost. My recommendation is that both 28 Road and Cortland Avenue will function as collector streets and that all street dimensions should conform to the current City standard for collector streets which include 41 foot mat wilth.

P. O. Box 368 Grand Junction, Co. 81501 March 14, 1979

Mr. Jim Wysocki City of Grand Junction P. O. Box 968 Grand Junction, Co. 81501

Dear Jim:

As we go to record filing #6 of Spring Valley, this letter will serve to extend our agreement with respect to 28 Road, negotiated as part of filing #5, to cover that part of 28 Road effected by Filing #6. Our engineer and yours, have initially agreed on a design for the road. They are now arriving at acceptable cost figures. When this occurs we will be able to determine a dollar value and post the required letter of credit.

As the profile proposed for F 3/4 Road is close to present grade, it is our proposal to complete that as part of the development process for filing #6.

We look forward to wrapping up the details on this matter soon.

Very truly yours,

B.D. '76

Doug Holling

Enc: Copy of letter agreement for Filing #5.

. 60-78 C	Y OF GRAND JUNCTION, COLORAC : MEMORANDUM
Reply Requested Yes No	File spilling Aug. 9, 1979
To: (From:) Karl Metzne	r From: (To:) Ron Rish RPR

SUBJECT: Spring Valley Improvements Agreement

I am concerned about the apparent lack of a fully executed improvements agreement and letter of credit for Street Improvements to 28 Road and Cortland Avenue. Enclosed are:

 Minutes of City Council Meeting of May 3, 1978 when Council specified the requirements.

 April 3, 1978 letter from Barru Homes Inc. stating their terms of the agreement. (To my knowledge the City has not executed a concurrence with this agreement?)

3. March 14, 1979 letter from Doug Holling concerning Filing No. 6.

My research of the file results in the following chronological summary of events:

November 28, 1977 - Paragon Engineering letter to City notified us of developer's request for improvements agreement in lieu of power of attorney. December 21, 1977 - City council approved Filing No. 5 subject to improvements agreement. April 3, 1978 Barru Homes Inc. letter of agreement submitted to City for Filing No. 5. May 3, 1978 - City Council approved developer - requested proceedure subject to letter of credit for improvements. City Engineer letter to Paragon concerning Filing No. 5 mentioned the improvements agreement. May 11, 1978 City Attorney letter to Paul Barru notified him City August 24, 1978 Council had approved April 3, 1978 agreement and requested letter of credit. September 24, 1978- City Engineer review sheet for Filing No. 6 mentioned need for improvements agreement. January 15, 1979 City Engineer review sheet for Pheasant Run Townhouses mentioned need for improvements agreement. January 29, 1979 - City Engineer met with Steve Heald and was told a new agreement and letter of credit would be submitted combining Filings No. 5 and 6. February 26, 1979 - City Engineer letter to Paragon approving 28 Road and Cortland Avenue designs mentioned pending improvements agreement. March 14, 1979 Doug Hollings letter to City Manager agreed to extend

in Filing No. 6.

March 15, 1979

May 1, 1979 June 6, 1979 Filing No. 5 improvements agreement to cover 28 Road

- City Engineer review sheet for Pheasant Run Townhouses

mentioned need for improvements agreements.

#### MEMORANDUM

Reply	Requested Yes No		Date		
	T (5 - 1)	Karl Metzner	From: (To:)	-	
			Improvements Agreement		
	July 11,	1979 -	City Engineer letters to No. 6 mentioned need for and letter of credit.	Paragon concerning Filing improvements agreement	

Please be advised that unless and until the improvements agreement(s) and letter(s) of credit are executed, I do not feel it is responsible to final accept any public works improvements construction into the City system. Much of Filing No. 5 is constructed and they have begun construction on Filing No. 6, so this issue will probably become critical soon.

### Enclosure

cc: Gerry Ashby John Kenney Jim Patterson Jim Wysocki

## CITY ATTORNEY AUTHORIZED TO SETTLE LAW SUIT OVER DISCHARGE OF YOUNG LADY FROM POLICE DEPARTMENT

City Attorney Ashby recapped the situation regarding the law suit over the discharge of a young lady from the Police Department approximately four years ago.

It was moved by Councilman Kozisek and seconded by Councilman Brown that the City Attorney be authorized to settle this matter in the amount of \$1500 without the admission of any liability in regard to the matter. Motion carried.

#### ALLEY AT 23RD STREET SUBDIVISION

Senior Planner Del Beaver reviewed where staff is at the moment in its discussion on what should be done about the alley north of the 23rd Street Subdivision. Staff is recommending that the Council request 17 feet of dedicated right of way which would allow a 3-foot access around to the second story of the 23rd Street Subdivision building. Everyone is in agreement except the developer.

Mr. Keith Mumby, attorney, was present to speak on behalf of Mr. Bill Buttolph and Mr. Chuck Wiman, the developers of the 23rd Street Subdivision. Mr. Mumby submitted a counter proposal from the developers by requesting they be permitted to move the fence which would grant the developers access around the end of the building, and would fence off the church's parking lot so that it would not extend out into the alley. In consideration of this, the petitioner has agreed to pave the alley. Mr. Mumby acknowledged that some traffic might exit on 22nd Street under this proposal, and this was staff's main objection as the Planning Commission approved the conditional use with the requirement for the fence as it did not want the traffic from the 23rd Street Subdivision exiting through a residential neighborhood.

It was moved by Councilman Brown and seconded by Councilman Holmes that the attorney be directed to bring an ordinance May 17 to vacate the South 3 feet of the alley with the understanding that all the other provisions of the conditions for the 23rd Street Subdivision remain in force. Motion carried.

### PROPOSED ORDINANCE - VACATING DRIVEWAY AND ROAD EASEMENT IN LAURIE ANN SUBDIVISION

The following entitled proposed ordinance was introduced and read: AN ORDINANCE VACATING DRIVEWAY AND ROAD EASEMENT. It was moved by Councilman Kozisek and seconded by Councilman Obwyer that the proposed ordinance be passed for publication. Motion carried.

#### SPRING VALLEY SUBDIVISION ROAD GUARANTEE

Staff discussed with Council an alternative to a power of attorney for the improvement of 28 Road by Paul Barru Homes, Inc.

It was moved by Councilman Kozisek and seconded by Councilman O'Dwyer that Barru Homes, Inc., developers of Spring Valley Subdivision, be permitted to file a letter of credit to run for three years for the improvement of 28 Road in lieu of a power of attorney, directed the President of the Council to sign, and directed the Staff to keep on top of this with a notice to Council at least eight months before the expiration of the letter of credit on the status of the street improvement. Motion carried.

### CORN CONSTRUCTION CO.

P. O. Box 1240



PHONE 242-3380

OFFICE & YARD 2868 FREEWAY EAST Grand Junction, Colorado 81501

August 29, 1979

BD 76 Paul Barru 2463 Hwy 6 & 50 Grand Junction, CO 81501

#### Gentlemen:

Please find enclosed the cost for improvement of 28 Road from Hawthorn, north 100 feet, and south 1,029 feet. — Plan shows 11754. F.

The imported fill costs could be greatly reduced if the road alignment was shifted to the west. This would avoid the deep fills required for the ditch running along the east side of 28 Road.

If you have any questions, please feel free to contact this office.

Sincerely,


CORN CONSTRUCTION CO.

LK/mlh

1 Garots?

			<u> </u>		
ITEM	DESCRIPTION	UNIT	QUANTITY	UNIT BID .	COST
J. m. Cr	y bets		<del></del>	,	
1 02405	Excavation	C.Y	481	\$ 13.00 500 \$	1,443.00
2 56750.	Imported fill	C.Y.	1,500	\$ 4.50	6,750.00
3	Prep	S.Y.	5,770	\$ 10.00 /6.20	2,885.00
4 \$21,696	Base	C.Y.	1,356	\$ 10.00 /6-20	13,560.00
5 315,016	2' Vert. Curb & Gutter	L.F.	2,258	\$ 4.00 % (# )	9,032.00
6 315,429	Asphalt	S.Y.	5,143	\$ 2.50 3.00	12,857.50
7 \$ 25.00	Traffic Control	L.S.	1	\$2500.00 \$2.47 N	2,500.00
\$ 63,796	•				\$49,027.50
	-		•	A= \$14,7	69

11754.F. per Garlots plans.



Exc. = say 1175L.F. x 20ft. wide x 18 drep = 1305 C.Y. ±

Base = 1175L.F. x19.5ft. x 16" = 1129 cy = 2159 tons ±

Asphalt = 2219 SY = 244 tons

C&G = 1175L.F. ±

I are the first of storm or all storms are constructed by developer.

Costs using above-calculate & quantities & current City bid prices:

Exc. = 1305 cy x 5 cc = 16525

Exx. = 7159 ton x 8 cc = 183352

Exc. = 1305 CY X 5 cc = 6525

Exx = 2159 ton. X 8 = = 18,352

Ayh = 244 ton. X 22 = 5,490

C() = 1757 F x 565 - 7,814

# 40,681 + 3% (Const. Engr. -1115p) = #41,901 = Dev. Res



City of Grand Junction. Colorado 81501 250 North Fifth St., 303 243-2633 February 26, 1979

Mr. Robert P. Gerlofs
Paragon Engineering, Inc.
P. O. Box 2872
Grand Junction, CO 81501

Dear Bob:

Re: 28 Road and Cortland Avenue adjacent to Spring Valley Filings Nos. 5 and 6

I have reviewed the profiles and typical sections for Cortland Avenue (F 3/4 Road) and 28 Road as submitted to me by Steve Heald and have the following comments:

- 1. The profiles proposed for both 28 Road and Cortland Avenue appear reasonable and seem to fit the existing road profiles closely enough that utility relocations may not be a major problem. I assume vertical curves will be provided at all P.I.'s on Cortland Avenue as you have on 28 Road.
- 2. The grade shown at Applewood Street seems to fit the Apple-crest plans.
- 3. Storm drainage will outlet at the west end of Cortland Avenue improvements into the existing ditch which is at elevation 4743.12 vs, the 4747.00 pavement elevation.
- 4. Storm drainage outletting of 28 Road into the Spring Valley streets, the existing ditch on the east side and the proposed catch basin in storm sewer SD on the west side seems reasonable.
- 5. No pavement sections have been proposed. Pavement calculations based on soils tests should be prepared. I would recommend that rather than "feathering" pavement on the existing F 3/4 Road mat, it would be better to cut the existing pavement in a neat line and construct a constant new section to that line. Grade irregularities could be accommodated by varying the cross-slope between the cut-line and crown-line as necessary between limits of 0.015 and 0.040 ft. per ft.
- 6. Agreements to date with your client and current City Council policy have been that the development is responsible for the cost of one-half of a standard residential street which includes 17 feet of mat. Additional width may be required because of street designation and the City would stand the added cost. My recommendation is that both 28 Road and Cortland Avenue will function as collector streets and that all street dimensions should conform to the current City standard for collector streets which include 41 foot mat width.



## MEMORANDUM

Reply Requested

Date: 4/24/79

☐YES ☑NO

To: Ron Rish

From: Karl Metzner

RE: FILING #6 PHEASANT RUN AT SPRING VALLEY

The approval of this subdivision did not require sidewalks for F 3/4 Road (Courtland Avenue). The approved right of way for this street was 60 ft. Any additional right of way and sidewalk improvements would be at the developers option. I understand from Paragon Engineering that no sidewalk is proposed on Courtland.

2 Paul Barru called Feb 14, 1979 & said they would like to build F3/4 Rd. pulle + 14" W Filing6.
In provements w/ Filing6. En also that maybe a sidewalk should be grouided sidewalk side of F3/aRd. (Check uf Del ve sidewalk) filez-14-79 & approval was subject to dev. Funde V.C. S. A all P.I.S. on Constand Avenue Min = 50' nortpressible 275 min, style some distance.

### CORN CONSTRUCTION CO.

P. O. Box 1240



Phone 434-7301

OFFICE & YARD 3199 D ROAD Grand Junction, Colorado 81502

November 30, 1979

BD 76 Barru Homes Paul Barru 2463 Hwy 6 & 50 Grand Junction, CO 81501

#### Gentlemen:

Please find enclosed the cost for improvement of 28 Road from Hawthrone, north 100 feet, and south 1,029 feet.

The fill quantity, listed as item two (2) on the attached sheet, would be for the east side of 28 Road only. Any possible fill requirements for the west side of 28 Road would be negligible.

The four (4) foot sidewalk, and the twelve (12) inch concrete pipe are two additional items that would be for the east side of 28 Road only.

With the additional base and subgrade preparation required, for the four (4) foot sidewalk, it is estimated that 68.1% of the total cost would be for the improvement of the east half of 28 Road.

If you have any questions, please feel free to contact me at any time.

Sincerely,

CORN CONSTRUCTION CO.

LK/mlh

Encl.

28 ROAD IMPROVEMENTS

ITEM	DESCRIPTION	UNIT	QUANTITY	UNIT COST	TOTAL COST
1	Excavation	C.Y.	2,634	\$ 1.50	\$ 3,951.00
2.	Fill	C.Y.	5,438	\$ 4.50	\$24,471.00
3.	Prep	S.Y.	6,397	\$ 0.50	\$ 3,198.50
4.	Prime (0.25)	Gal.	1,286	\$ 1.10	\$ 1,414.60
5.	Base (16") inc. walk	C.Y.	2,461	\$ 10.00	\$24,610.00
6.	24" Curb	L.F.	2,258	\$ 4.00	\$ 9,032.00
7.	4' Sidewalk	L.F.	1,129	\$ 5.75	\$ 6,491.75
8.	12" Concrete Pipe	L.F.	<b>40</b>	\$ 12.00	\$ 480.00
9.	Asphalt	S.Y.	5,143	\$ 2.50	\$12,857.50
10.	Adjust Manholes	Ea.	1	\$ 150.00	\$ 150.00
11.	Traffic Control	L.S.	L.S.	L.S.	\$ 2,500.00

Total-----\$89,156.35



## PARAGON ENGINEERING, INC.

P.O. Box 2872 2784 Crossroads Blvd., Suite 104 Grand Junction, Colorado 81501 (303) 243-8966

60-78

Pec

December 3, 1979

Ron Rish City Engineer Grand Junction, CO. 81501

Dear Ron:

The following procedure will be used at Filing 5 of Spring Valley to bring that project to a point that we can recommend acceptance of the project to the City.

All unacceptable concrete will be repaired or replaced.

All trench settlement damaged pavement, etc. will be patched. This work will be completed this year if possible.

Next spring a  $1\frac{1}{4}$ " overlay will be done to all of Filing 5.

Very truly yours,

38/23 Mar

Robert P. Gerlofs

RPG/kk

cc: Barru Homes Discovery '76

CC: Kenney

Patterson MetEnerv Wysocki MPM

12-4-79



## PARAGON ENGINEERING, INC.

P.O. Box 2872 2784 Crossroads Blvd., Suite 104 Grand Junction, Colorado 81501 (303) 243-8966

December 10, 1979

Paul Barru Barru Homes, Inc. P.O. Box 368 Grand Junction, CO. 81502

Dear Paul:

As you requested, the following calculations for structural section treat  $28\ \text{Road}$  as a "local" street.

Using minimum EDLA of 18 kip, R = 10;  $S = 3.7 \implies SN = 1.95$   $2^{\text{H}} \text{ HBP} = (2) (0.44) = 0.88$   $8^{\text{H}} \text{ ABC} = (8) (0.14) = 1.12$ SN = 2.00 vs 1.95 minimum

I hope this will help in your negotiations.

Very truly yours,

Katy F. McIntyre

KFM/kk



### City of Grand Junction. Colorado 81501

250 North Fifth St., 303 243-2633 December 17, 1979

Mr. Paul Barru Barru Homes Inc. 2463 Highway 6 & 50 P. O. Box 368 Grand Junction, CO 81502

Dear Paul:

Re: 28 Road adjacent to Filing No. 5 of Spring Valley

In response to your letter of December 3, 1979, I had performed an analysis on September 12, 1979, based on the Corn proposal of August 29, 1979, as requested when you visited in September. No one has contacted me as I related at our onsite meeting recently but I did retain the analysis. Although my figures for quantities and unit prices did not agree with the Corn proposal, the estimated cost total of your responsibility which I came up with is \$42,000 based on 17 ft. of mat and no sidewalk on your side of 28 Road. This estimate is based on our bid experience in 1979 and also assumes the storm inlet and storm sewer "SD" are or will be constructed by you as part of Filing No. 5.

I have reviewed the Corn proposal of November 30, 1979, and their estimated total of \$89,156.35 seems reasonably compatible with the aforementioned \$42,000 estimate of your responsibility expressed in 1979 costs.

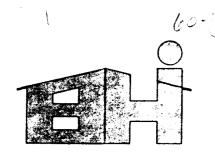
If you feel the \$42,000 estimate is reasonable, please use this letter as a basis for the letter of credit. I am available to discuss the matter further and/or to explain the basis of my analysis. I assume the improvements agreement for 28 Road and Cortland Avenue adjacent to Filing 6 will be executed separately.

Very truly yours,

Ronald P. Rish, P.E. City Engineer

RPR/hm

cc - Paragon Engineering
John Kenney
Karl Metzner
Jim Patterson
Jim Wysocki



BARRU HOMES INC.

P.O. BOX 368 - • - GRAND JUNCTION, COLORADO 81501 OFFICE ADDRESS 2463 HIWAY 6 & 50 • PHONE 303-245-4114

December 20, 1979

Mr. Ronald E. Rish, PE City Engineer City of Grand Junction P. O. Box 968 Grand Junction, Co. 81502 RECEIVED MESA COUNT DEVELOPMENT DEPARTMENT

Dear Ron:

In response to your letter of December 17, 1979, we feel constrained to reject your estimate of \$42,000 as reasonable for the following reasons:

- 1. The Corn proposal of August 29, 1979 has no bearing on our discussion. As you indicated in our on-field site, it was based on the wrong profile with the wrong specifications. Therefore, we totally discarded it and had a brand new estimate made, based upon the profile which you actually reviewed and accepted, as provided by Paragon Engineering. That bid, as indicated in your letter, was for \$89,156.35.
- 2. However, there are some pertinent factors that need to be evaluated in that bid and these need to be set in the context of the following assumptions:

We are responsible for the cost of one-half of a standard residential street, which includes 17 feet of mat. By implication this also includes the normal traffic flow of a standard residential street and a design criteria acceptable under common engineering standards based upon the R factor which you deemed adequate for that street. Furthermore, it does not include special site features on that portion of the street right-of-way that are in the county and not on our side of the road, nor does it include any additional matting required to make it a collector street, nor additional base required to make it a collector street. With these assumptions, we have asked our engineering firm to give us recommended design criteria for a standard residential street on this section of road. We will comment on the cost of producing such in a subsequent paragraph.

3. Based upon the actual construction criteria of a collector road, enclosed, you will find a copy of a letter from Corn Construction Co. indicating that our half of the road represents only 31.9% of the total cost of the improvement of this section of 28 Road. If we take 17/21 of this amount

Ronald E. Rish December 20, 1979 Page 2

we have our proportionate share of developing a 17' portion of a collector road. We further need to reduce the gravel number by 50% to conform to the residential street design standards. At that point we have come up with the amount we feel, under the criteria that you set in your letter of February 26, as representing the existing City Council policy at the time this subdivision was approved.

A further comment, merely for clarification, is that our bid represents what a contractor in this valley is willing to do, on site, in the Spring of 1980. What the bidding and cost procedures of the City of Grand Junction are is really irrelevant to us. We are prepared to document that the city pays a surcharge for whatever reasons, of between 40% and 60% for most of their road work. To ask a private developer to be bound by this premium, when we stand prepared to perform this work at this cost, at this time, if the city were ready to accept it, is really not reasonable.

In conclusion, if a letter of credit of \$24,516.00 is acceptable, we are prepared to deliver such within one week of notification from you of its acceptability. If it is not, we would appreciate, at your earliest convenience, a meeting to discuss what rational obtains, other than that which we have outlined in this letter above.

Thank you for your prompt attention to this matter.

Very truly yours,

BD-176

by Paul S. Barru

PSB/kk

sc: Jim Wysocki
Robert P. Gerlofs
Connie McDonough 
Steve Heald
Doug Holling
Carl Metzner
Jim Patterson
Jack Kenney

Reply Requested
Yes No Jim Patterson

To: (From:)

TY OF GRAND JUNCTION, COLORA

MEMORANDUM

Date

Dec. 27, 1979

From: (To:) Ron Rish

28 Road at Spring Valley Filing No. 5

I feel constrained to reject Mr. Barru's proposal as presented in his letter of December 20, 1979, which was copied to you and a few other people.

Jim, the situation on the improvements responsibility for 28 Road has developed to where I respectfully give it to you and the City Manager. My attached memo of August 9, 1979, lists nine (9) occasions where Mr. Barru and/or his engineer were notified in writing of his responsibility to present a letter of credit as directed by City Council on May 3, 1978. These letters date from May 11, 1978 to July 11, 1979, and I don't think letter exchanges are getting us anywhere.

Attached is a marked-up cost estimate which I did on September 12, 1979, on an August 29, 1979, proposal from Corn Construction. My estimate of costs are based on 1979 bid prices and on the actual design as approved. These facts are not negotiable and stand as the City Engineer's estimate. Will Corn Construction determine the developer's cost responsibility or will the City of Grand Junction? (Refer to Mr. Barru's "math" in Dec. 20th letter)

It is my strong recommendation that Barru Homes Inc. be notified in writing to construct the curb and gutter and 17 ft. of pavement (2" asphalt on 16" base as designed and approved) adjacent to the curb and gutter. The attached profile shows the new pavement is at almost the same grade as the existing so matching the pavements (new to existing) smoothly at the matchline which would be 3-1/2 feet west of centerline should be possible. This notification is in accordance with Paragraph 1 of the April 3, 1978, agreement letter submitted by Barru Homes.

I also wish to point out that to my knowledge the City has never signed the April 3, 1978 agreement letter. Paragraph 4 states they are ready to do the work for a period of one year after completion of development. The May 3, 1978, City Council meeting minutes refer to a letter of credit to "run for three years". Time is running out.

Regardless of details, I feel the City should have the advantage of Mr. Barru's stated capability to secure the construction work without a "40% to 60% cost surcharge". Some minor adjustments in the profiles for 28 Road and Cortland Avenue may be necessary in order to construct the improvements but since we do not have an improvements agreement for that filing yet, I am confident Mr. Barru's engineers will have sufficient time to make a few minor grade adjustments.

Pleasenotify me of the decision and I am available to discuss engineering matters with Mr. Barru's <u>engineer</u>. I feel he can obtain a more comprehensive response to <u>development</u> questions, such as his financial responsibilites, from the Development Director or the City Manager.

Enclosure

cc: Gerry Ashby John Kenney Conni McDonough Jim Wysocki

SUBJECT:



City of Grand Junction. Colorado 81501

250 North Fifth St., 303 243-2633 5 ₺

January 2, 1980

Mr. Paul S. Barru Barru Homes Inc. P. O. Box 368 Grand Junction, CO 81502

Dear Mr. Barru:

Re: Spring Valley Filing No. 5

In compliance to City Council actions which on December 21, 1977, approved Filing No. 5 subject to an improvements agreement and on May 3, 1978, approved accepting a letter of credit to run for three years or until the road is constructed by the developer, whichever occurs first; and, in compliance with your letter of April 3, 1978, which states in part"...we stand prepared to install to City specifications vertical curb and gutter and patch in blacktop to the existing roadway upon an appropriately designed base..." and "We will do either one for that portion of Spring Valley that has been platted along 28 Road upon notification by the City that they deem the time appropriate, ....That time shall not exceed sixty days from the advent of suitable weather for this type of work.", the City deems that this year is the appropriate time for the construction of the portion of 28 Road for which you are responsible.

Although we have not received a letter of credit for the improvements, your commitment can be met by constructing the portion of the road for which you are responsible. We feel that it is reasonable to construct the road at this time because according to the plans that your engineer submitted and which were approved by the City Engineer, the new construction will closely align with the existing elevations and no serious problem will exist at the interface of the new construction with the existing improvements.

You should be prepared to construct to City specifications, with design and construction specifications to be approved by the City Engineer prior to beginning construction, the portion of 28 Road for which you are responsible when suitable weather allows for that type of construction this year. I will again make the request to you in writing no more than sixty days from the advent of suitable weather for this type of work.

Yours truly,

James E. Patterson, Jr. Director of Public Works

cc - Ron Rish Conni McDonough Jim Wysocki



#### City of Grand Junction. Colorado 81501

250 North Fitth St., 303 243-2633

February 15, 1980

Mr. Paul S. Barru Barru Homes, Inc. 2463 Highway 6 & 50 Grand Junction, Colorado 81501

Re: Spring Valley Filing #5

Dear Mr. Barru:

Pursuant to our conversation February 11, 1980, and after many letters and communications between the engineers and planning personnel, we have determined the developers' share for 28 Road on the east of Spring Valley Filing #5 and 1020 feet more or less of 28 Road adjacent to and included in Filing #6. (Additional obligations exist further north on 28 Road and on Courtland Avenue.)

The minutes and earlier conversations indicated your portion of 28 Road would be a "residential street" construction of 17 feet of 2 inch mat with base, vertical curb and gutter, appropriate storm drainage to meet a street section to accommodate the traffic projected to come off Hawthorne (Paragon Engineering's traffic figures), agreed upon by the City Engineer.

The calculations indicate a residential street and traffic generation from Hawthorne as follows:

AASHO Interim Guide, 1972 edition:
Hawthorne - 1,000 ADT (average daily trips), assume 500
East and 500 West and 5% of this traffic is trucks.
(These figures are based on Paragon's calculations for Filing #5.)
Soil condition factors and traffic projections require 2 inches of asphalt and 10 inches of appropriate base.
(Residential condition).

The balance of the necessary 16-inch base for a 28 Road collector street would be purchased by the City using a unit cost basis. These unit costs and quantities would be presented to the City for concurrence prior to the beginning of work. The 28 Road right of way for a collector street indicates a  $20\frac{1}{2}$  foot section for the west half of the street.

Mr. Paul S. Barru February 15, 1980 Page 2

The City will accept the entire costs for  $3\frac{1}{2}$  feet of the proposal and the balance of the base to accommodate a collector street - 6 inches of base under the 17 feet.

The City agrees the developer will complete this project by August, 1980.

It is understood the balance of Filing #6 on 28 Road and Courtland Avenue ( F 3/4 Road) will be put in consistent with the above agreement at a time consistent with Filing #6 development.

Thanks for your cooperation.

Yours truly,

JEW:jc

James E. Wysocki City Manager

Concurrence by Barru Homes, Inc.:

Paul S. Barru



### City of Grand Junction. Colorado 81501 050 North Fifth St. 303 243-2633

October 7, 1980

Mr. Robert Gerlofs Paragon Engineering, Inc. P. O. Box 2872 Grand Junction, CO 81501

Dear Bob:

Re: Spring Valley Subdivision - Filing 5

As requested, I have inspected the street improvements in the above this morning. Enclosed is a list of the physical deficiencies observed.

Very truly yours,

Ronald P. Rish, P.E. City Engineer

RPR/hm

cc w/encl; (Bob Bright)

Jim Patterson Jim Wysocki

Spring Valley Filing 5: Insp. Oct. 7, 1980 Begin Insp. 9:00 A.M. Rex Price, JimPatterson, Ron Rish

D Start-east side Beechwood @ Barberry Ave. I lenth sidewalk formed & not pouved @ s. and on east side Replace rough MH cover in sidewalk w/ smooth top. 3rd CGG panel north broken. Replace broken (and attempted "repaired") sidewalk panel on east side opposite2908 Beechwood. Replace broken sidewalk panel on east side @ south "end of property @ 2305 Pheasant Run Circle, of Beatwood Replace & broken sidewalk panelson east side of Bachward @ mid-lot of @ Z305 Pheasant Run Circle, @ SW corner of Boech now & Pheasont Run Circle, (Proceed lawn south side of Pheasant Pun Circle) Replace broken & sidewalk panel on west side of Pheasant Run Circle @ 2305. Replace "chunked-out" curb & gutter section adjacent to north edge of driveway @ 2307 Pheasant Run Circle Repair (properly please) chunked out curb near indet @ 2311 Pheasant Run Circle, Clean concrete dotules from sidewalk @ 2311, Pheasant Run Circle. Replace broken curb Egitter adjacent to east side of drive apron@ 2313 Phensant Run Circle. Replace broken curb & gutter pained near east end of 2315 Pheasant Run Circle.

Remove Forms & cleanup detris @ west side of

drive apron @ 2325 Pheasant Run Cirole.

Zof 11 Oct. 7, 1980 Spring Valley-Filing 5 (con't.) Fill void under sidewalk @ 2325 Phossant Run Circle. - Replace 2 troken sidewalk painels -(Probably related to hope void under walk). Replace broken curb agutter adjacent to above-mentioned sidewalk @ 2325 Phoasant Run Circle, Repair (properly please) chunked-out curb @ 2325 Pheasant Run Civile. Replace broken surb stautter near east end of 2325 Pheasont Run Circle. Replace broken curb & gutter @ 2401 Pheosant Run Circ Replace broken sidewalk (improperty repaired)@ 2419 Pheasant Kun Circle. Replace broken, sidewalk (improperly repaired) adjacent to east side of driveway @ 2419 Phoasant Run Circle, Repair (properly) curb and sidewalk edgo which are "chinked out) near west end of 2427 Pleasant Kin Civole. Repair (remove loose PCC chunks & patch wepoxy) west corner of driveway @ curb @ 2515 Pheasant Rin Circle. Replace 2) broken sidewalk panels @dviveux @ 2515 Pheasant Run Circle. Replace broken sidenalk and curbigather panel @ west property line of 2525 Pheasant Pun Circle. Repair gouge Wepoxy in sidewalk @ 2525 Pheasant Run Circle.

Replace broken (and heavily-globuled) sidewalk

panel @ east and of 2531 Pheasant Run Circle.

# Spring Valley Filing 5 (Con't)

Replace broken sidewalk panel @ driveway of
2533 Pheasant Rin Civile.
Re-repair two chunks in curb @ 2533 Pheasant
Run Civile (potohes have shrunk)
Patch asphalt adjacent to gutter @ 2910
Pheasant Run Civile.
Replace broken sidewalk, @ 2910 Pheasant Run Civok
ponnel
Replace broken sidewalk panel @ north end of
2910 Pheasant Run Civole.
Replace broken, sidewalk panel adjacent to

north side of drivenay @ 2970 Phroson, t Run Circle (improperly repaired).

Repair properly (remove chunks & epoxy patch) interface of drive apron curb & street curb on north side of drive @ 2920 Pheasant Run Civale.

Remove PCC globules at driveway edge of sidewalk @ 2940 Pheasant Run Civale.

Patch "chunked-out" edge of ourb @ north

corner of drive @ curb @ 2940 Pheasant Run Circle. Replace troken (in 3 places) sidewalk panels (2)@ 2950 Pheasant Run (ixcle.

Repair (epoxy patch) chunks in 3 side walk panels @ 2950 Pheasant Run Circle.

Replace broken gutter (Zplaces) @ driveway@ 2950 Pheasant Run Circle.

# Spring Valley - Filing 5 (con't)

Repair (egoxy patch) chunk in cirt @ westedge of drive @ 7958 Pheasant Run Civele. Femore globules from gutter @ eastend of drive @ 2960 Phoasant Run Civele.
Replace troken curtifauttor @ NE corner
Pheasant Run Civele & Baschugad, Phoasont Run Circle & Bookwood (proceed back on Phoasont Run Circle on north side) Replace broken cross-pan panel on Brechwood @ North end Phoasont Run Circle. Replace broken curbs gutter panel (3rd one south from Beechwood on north side of Phrasant Run Circle, Roplace broken (3 panels) sidewalk west of drive @ 2961 Phrasant Pun Circle Repair chunk in curb west of driveway @ 2961 Phoosant Run Circle: Replace broken (and improperly repaired) sidowalk
panel @ street corner @ 2961 Pheasant Run Circle Replace3 broken curb agutter panels@ corner @ 2961 Pheasant Run Circle. Repair chunked-out curb top @ 2961 Pheasant Rin Circle.

Replace broken sidenalk panel @ private walk

@ 2961 Pheasant Ren Circle. Replace 2 broken side walk panels @ south and of 2961 theasant Run Circle.

Oct.7, 1980 Insp.

# Spring Valley-Filing 5

Replace drive apron of gutter (partial) @ 2945 Pheasant Run Circle, (whore some attempt at repair was made - shrinking) Also no contraction joints in entire width of driveway, Re-repair joint @ north edge of drive aprom @ 2939 Pheasant Run Circle. Replace broken sidewalk panel @ driveway @ 2939 Pheasant Kun Circle. Replace broken (in Tolores) sidewalk ponol@ 2929 Pheasant Run Civelo. Adjust sunken water value box & repair asphalt around it @ 2530 Phoson Fun Circle. Replace broken sidemals panel @ 2530 Phoson T Ryn Circles Reporte broken our fauther panels adjacent to east, sides of drivering @ 2530 Phrosont RenCive. (and swest) Repair (epoxy-patch) chuck from sidenalt edge @ 2570 Pheasant Run Orde. Replace broken sidewalk panel @dviveway @ 2520 Phrasant Run Chilo. Replace broken sidewalk panel@mid-lot @ 2520 Phoesant Run Circle (Z cracks).

Eliminate "tripper" in sidewalk @ 2428 Pheasant Run Circle.

# Spring Valley-Filing 5

Repair chunks in cut top @ 2328 Phosent Run Circle. Clean up the congrete Eurod forms debris @ 2310 Phoasant Kun Cirele. Replace broken sidewalk on south side of 2310
Repair dunnked-out curb top@ 2310
Replace 2 broken panel curb sauther @
corner (south of inhet) @ 2310 Pheasaut Ren Circle Replace troken curte gutter panel north Replace 4 sidewalk panels south of drivenay @ 7917 Beachwoods A Gerner of Beechwood & Pheasant Run Circle. Repair (epoxy patch) @ east corner of drie chunk in curb @ 2926 Backhusod, Keplace broken sidgualk panel @ west and of 2932 Beechwood, Replace driveopron (broken) @ 2938 Bachward Replace broken curb faut for panels (2) @ 2944 Beechward. Replace broken (4 improperly repaired) sidewalk panel @ 3008 Beechwood. Corner of Hawthorne & Beech nood Cproreed east on Hauthorne)

# Spring Valley - Filing 5

Regair (epoxy path) chunks in rampwalk @ SE corner of Boechwood Estauthorne. Replace broken sidewalk panel (improperty repaired) @ 2625 Hauthorne,

Note: We did not inspect anything on 28 Rd.
Replace Z broken sidewalk panels@ 2624 Howthorne.

Replace broken guttor (2 places) @ drivous @ 2624 Hauthorner

(6) Hanthorne & Beechwood (proceed up Beechwood to back of lots on Hauthorne.)

Replace broken sidewalk panel on west side of Beechwood near back property line of 2510 Hawthorne, Replace broken (and improperty repaired) curb sauther panel on west side of Boech wood @ 2510 Hautherno. Backfill our & cleanup on west side of Backward

@ 2510 Hauthorne. Replace broken grate @ NW corner Hawtherines Bach.

D Hawtherne & Beechwood (proceed wast on north side =

of Aanthorne) Replace broken (and improper y repaired) getter at east edge of drivegoron @ 2420 Hauthorne, Repair (epoxy patch) chunk in sidenalk @ 2226 Hauthorne, and chunk in sid

Re-repair (improperly repaired) drive apron @ 2214 Hanthorne.

Replace (improperly repaired) broken curb Egutter

8.f11-Oct.7,198 Insp. Spring Valley-Filing 5 panel @ NE corner of Hauthorne & Apple wood. Hanthorne & Applewood (proceed north on Applewood.

to north lot line of Hauthorne properties). Driveway apron missing a curb-cut on east side of Applewood near north lot line of Howthorne property.
Broken sidewalk near north lot line of
3701 Applewood. (proceed east on south side of Hauthorne), Repair (epoxy patches) "chunked" curb in radius @ SE corner of Hauthorne & Pheasant Run Street, Replace broken (east) drivous panel@ 2309 Hauth Replace broken (east) drivous panel@ 2419 Hawthorne, Replace broken sidewalk panel @ west edge of driveway on Houthorne @ 3025 Beachwood, Replace broken curt aguttor (2 places) panel @ driveway on Hawtheyne @ 30,25 Beechwood, Hauthorne & Beech wood (proceed south on west Replace broken out gattor panel on Beechwaa @ 3025 Beechwood. Replace troken sidewalk pand @ north edge, driveway north @ 3009 Beechwood. Replace broken cub saitter panel just south of driveway a 2959 Beech wood.

# Spring Valley - Filing No. 5

Replace broken sidewalk panel just north of driveway @ 2953 Boech wood and also one @ driveway. Replace broken sidewalk panel just north of driveway @ 2945 Beechwood.
Cleanup PCC & avavel @ drive apron @ 2979 Bachwa

Cleanup PCC & avavel @ drive apron @ 2979 Brackwood Repair (epoxy patch) chunk in curb@ 2971 Beachwood Adjust Manhole (in sidewalk) to grade & put smooth top on to eliminate existing "tripper" Replace broken (and improper's repaired) sidewalk panels (2)@ west end of 2921 Beachwood Replace broken sidewalk panel on Boachwood @ 2910.

Repair (epoxy patch) curb top @ 2910
Pheasant Run Street (past side)
Replace broken curb Equition panel just north
of drive @ 2910 Pheasant Run Street.
Replace broken sidenalk, @ 2918 Pheasant Run Street.
Peplace broken sidenalk, @ 2918 Pheasant Run Street.

Replace broken sidewalk ponel @ north edge of driveway @ 2918 Phrasant Run St, Repair (epoxy patch) large spalled or damaged area in sidewalk @ driveway @ 2932 Phens. Runs Replace broken sidewalk panel just southof driveway @ 2942 Pheasant Run Street.

# Spring Valley - Filing No. 5

Replace, 2 byoken sidewalk panels @ north edge of driveway @ 2942 Pheasant Pun St. Replace broken curb Eguttar panel@ mailbox @ 2947 Pheasant Run Street Replace "mosaic" sidewalk panel near north end of 2947 Phoasant Kun Street, Repair (epoxy patch) chunked edge of sidoualk at driveway @ 3014 Phoasant Run St. Replace broken sidewalk panel @ north edge of drivenay @ 3014 Pleason + Run St. Repair badly chunked top of curb @ 3026 P. P. St. Replace broken sidewalk papel near north lot line of 3020 Pheasant Kin Street. Restace troken sidual K panels (2) just north of drivenay @ 3025 Pheasant Pun Street, Repair sunken asphalt pavement @ driveway 2 3009 Pheasant Run Street, Replace adjacent broken curb agitter) - no joint for 20 H, I, Repair (epoxy patch) apron lip (curb) @ driveway
@ 2939 Pheasant Run St. & also chunk in curb top near mail box. Replace broken curbagitter pand @ 2931 Phason+ Kyn Street. Replace 3 broken sidenalk panels @ dvivenay@ 2931 Pheasant Run Street.

1) of 11 Octi 7,1980 Inspi

# String Valley - Filing 5

11) Beechwood & Pheasant Run St. (proceed south on west side of Boechwood)

12 Crocus St.

Replace broken panel (Swearner) of drive apron @ 2936 Crocus,

Replace broken gutter panel @ dvive apron @ 2936 Crocus,

Install curb ent & drive apron @ driveway
of now house @ SE corner of Crocus & Applowed
Nemove PCC globules from sidewalk @ 792/Gocus
"" \$791/Crocus

Replace broken gutter panel @ driveway @ 2845 Baechwood.

Repair (epoxy patch) chunks in sideualt edge

Replace troken curtifigut tor panel @ north

end of 2815 Beechwood. End of Inspection - 12:20

CC: Bob Gerlofs

Bob Bright

Jim Patterson

Jim Wysocki

Non Rich Od. 7,1980



City of Grand Junction. Colorado 81501 250 North Fifth St., 303 243-2633

October 21, 1980

Mr. Robert P. Gerlofs Paragon Engineering 2784 Crossroads Blvd.#104 Grand Junction, CO 81501

Dear Bob:

Re: 28 Road @ Spring Valley

As requested, yesterday I inspected the street improvements on 28 Road adjacent to Spring Valley Filing 5 and Phase 1 of Filing 6. Enclosed is the list of items observed in that inspection.

Very truly yours,

Ronald P. Rish, P.E.

City Engineer

RPR/hm

Enclosure
cc w/enc - Bob Bright

Jim Patterson
Jim Wysocki

File

Sheet/of/ Spring Valley Filing 5 & Phase 1 of Filing 6 28 Road Inspection - October 20, 1980 3:00 W/Rex Price & Ron Rish Start @ F'/z Rd, Note: Pavement morking & delineators (ese end) needed, - City will do after exeptance Install curbramps @ F/2 Kd, - both corners, Improvements begin 8 panels north of curb return. Remove 3 panels of PCC debris from ditch north of improvements - Real bad traffic hazard. Pickup chunk of PCC @ north end of improvements.
Replace broken panel of cirtigotter - Ind from north. Backfill behind curb-from north end to 1/2 pole-spans north of Note: "Temporary" culverts shown of plan @ Hawthorno. F/2 & Hawthorne Rds, N/A. Some chunks of PCC need to be cleaned up near pole # M B-70 SPSK 4-40, #79, Sidewalks on both sides of Hawthorne should be extended to curb on 28 Rd, of curbramps installed. The just end in the earth about 15'short of tieing in. Backfill behind curbs @ Harthorne. Replace broken panel of curb of gutter in vadius @ SW corner of Hauthorne 378 Rd. Remove forms, PCC debris & backfill curb @ 5+n Panel north of inlet. Patch chunk left in curb a south end of replaced Julet: ?? Previous comment.

Inlet: ?? Theck when insp. sterm saws. Replace curbé getter panel (2nd south of inlet) where 1" t drop occurs in guttor flowline @ joint. No expansion joints in curb & gutter @ intersection PC's &PT's. End 4'a

etitioner Hau BARR	eu.
•	
Review Agencies Comments	Review Agencies Comments
Sco-Rair easement	
eross wortherly I ft. of	[3]
l + 1 21 1 10	
et 1, Block 10.	
	[] []
	<b>12</b>
	3
	<b>a</b> 
	<b>a</b>
	<u> </u>
	<b>1</b>
4 3 2 3 3 3 3 3 3 3 3 3 3 3 3 3 3 3 3 3	
Action Taken	Action Taken P.C. Comments
.c. Approved 21 Jun 18	P.C.
.c. approved 7/19/78	E
Comments	Comments
2.1: 4 0	
Subject to review	
men	
Subj. to P.C. opprival	
	EQUIRED FROM DEVELOPER
Check Utility	Agreement Title Investigation
Drainage Landscap	Covenants Annexation Other (Specify)

. .