# **Table of Contents**

		1/7/02 Project Name: Cross Ro	ads	Mo	tor Inn Motel – Easement Vacation				
r e s	S c a n n e d	instances, not all entries designated to be scanned by the department are present in the file. There are also documents specific to certain files, not found on the standard list. For this reason, a checklist has been provided.  Remaining items, (not selected for scanning), will be marked present on the checklist. This index can serve as a quick guide for the contents of each file.							
X	+	Application form							
	+	Receipts for fees paid for anything							
-	-	*Submittal checklist							
-	-	*General project report							
-	-	Reduced copy of final plans or drawings	_	-					
	$\dashv$	Reduction of assessor's map	-						
$\vdash$	+	Evidence of title, deeds	_	_					
		Evidence of title, deeds							
X	X	*Mailing list to adjacent property owners							
	+	Public notice cards							
		Record of certified mail							
X		Legal description							
	$\forall$	Appraisal of raw land							
X		Reduction of any maps – final copy							
		*Final reports for drainage and soils (geotechnical reports)							
		Other bound or nonbound reports							
		Traffic studies							
		Individual review comments from agencies							
		*Consolidated review comments list							
X	X	*Petitioner's response to comments							
		*Staff Reports							
		*Planning Commission staff report and exhibits							
		*City Council staff report and exhibits							
		*Summary sheet of final conditions							
		*Letters and correspondence dated after the date of final app							
		DOCUMENTS SPECIFIC TO TH	HS	SD	EVELOPMENT FILE:				
37	37	A. C. C.	1 37		Dead				
	10000	Action Sheet Review Sheet Summary	X		Deed Peak Demand – Data Sheet - Ute Water				
X		Review Sheets	X		Development in H.O. Application ( Preliminary and Final)				
X		Letter from Karl Metzner to Bill Moffet re: change of property line – 12/3/81	X		Landscaping Plan				
	X	Power of Attorney - **		X					
X	X	Letter from Ward Scott, Scott and Company to City Planning re: expiration of site plan – 3/12/84	A	Α	Vicinity Map				
X	X								
X		Memo from Planning Commission to Participants in $2/8/83$ hearing re: follow-up $-4/12/83$							
X									
X	X	Letter from John A. Woodard re: impact – 2/3/83  Development Application	-						
X		Public Notice Posting							

2701-361-22-022

MSP Investments
650 S. Cherry St. #1050

Denver, CO. 80202 #49-8/

2701-361-26-031

Charles Eland et al 7800 Metro Parkway Bloomington, Minn. 55420

Grand Jet Motor Hotel, LTD. 21535 Hawthorne Blvd. #532 Torrance CA. 90503 # 49-81 2701-361-22-014

P.L. Johnson 734 S. 7th Grand Junction, CO. 81501 #49-81

2701-364-00-070

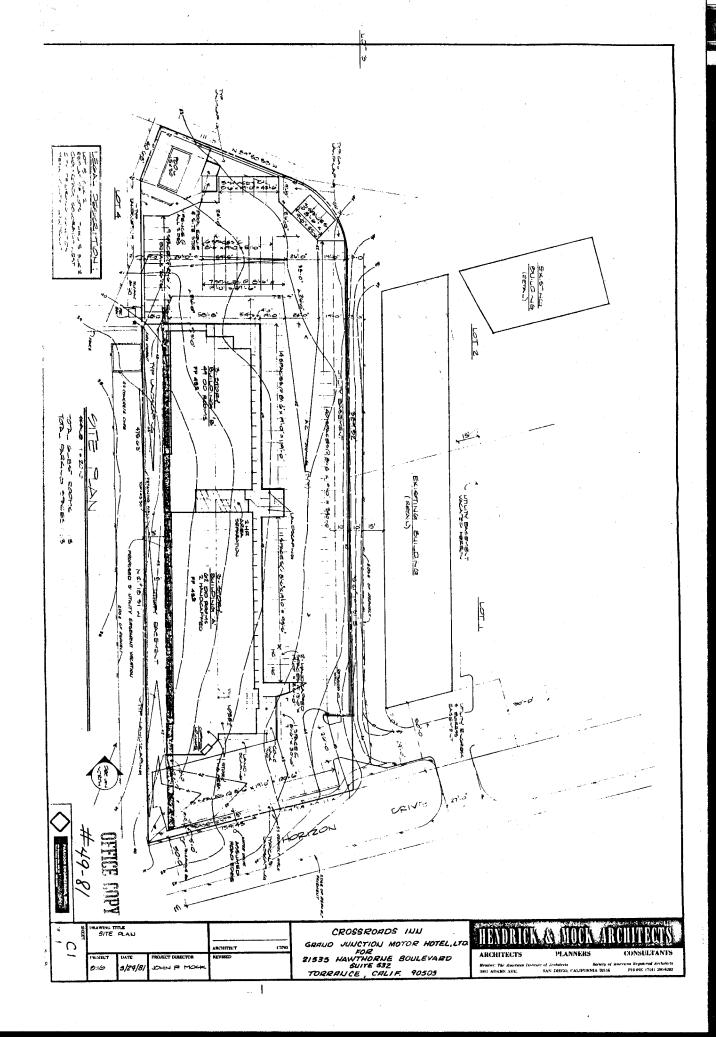
Howard Johnson Co. 250 Granite Braintree, Mass. 02184 # 49-81

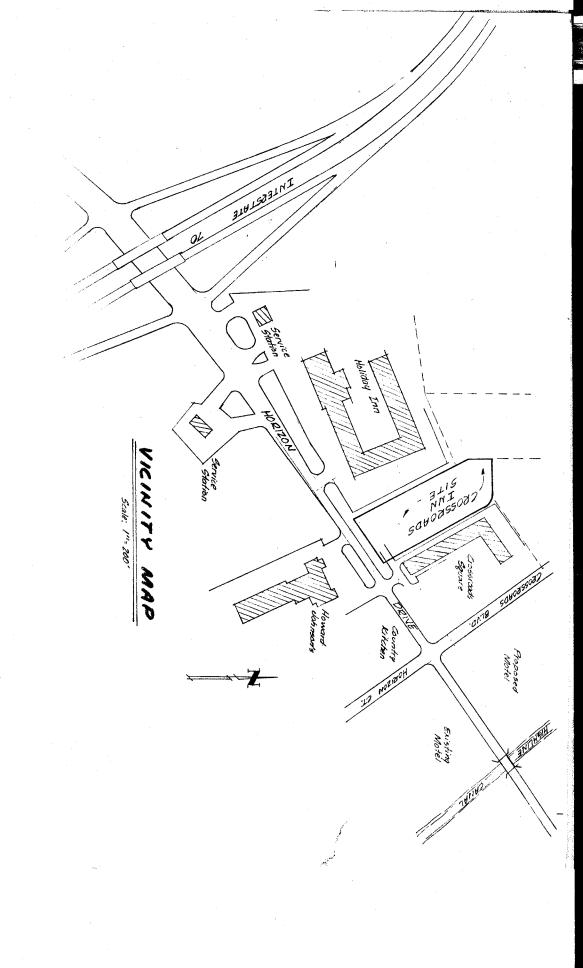
Paragon Engineering, Inc. 2784 Crossroads Blud Grand Jet Co 81501 #49-81 2701-361-22-021


Crossroads Square Invest. 1000 N. 9th #25 Gr. Jct., CO. 81501 #49-8/

2701-364-00-026 & 361-00-091

B.C. & W.M. Currier c/o Western States Motel 1926 E. Meadowmore Springfield, MO. 65803 #49-8/







CROSSROADS INN FOR GRAND JUNCTION MOTOR HOTEL, LTD. HENDRICK & MOCK ARCHITECTS

# REVIEW SHEET SUMMARY

FILE NO4	19-81	DUE DATE 4/14/81						
ACTIVITY Crossroads Motor Inn - Development in H.O.								
PHASE Easement Vacation								
LOCATION 2/10 Mile N. of I-70 on Horizon Drive								
PETITIONER Grand Junction Motor Hotel, Ltd.								
PETITIONER ADDRESS 21535 Hawthorne Blvd. #532, Torrence, CA 90503								
ENGINEER Paragon Engineering, Inc.								
DATE REC.	AGENCY	COMMENTS						
4/8/81	Ute Water	No objections. Domestic water services will be from existing water lines in Horizon Drive.						
		Tap fees in effect at time of application and policies in effect will apply.						
4/13/81	City Engineer	Where will the site drainage outlet when it gets to the northwest corner of the building? It appears by the contours to be dumped on the adjacent property and if so is not recommended nor advisable. I want a statement from their engineer about this.						
		Power of attorney for full street improvements on Horizon Drive should be granted and recorded.						
		I take no exception to the easement vacation since apparently from the plan no utilities are existing in any of the easement.						
4/14/81	City Fire	We have no objection to the easement vacation. However, one hydrant will need to be added for adequate fire protection. Also we need to do a fire flow, for this we need the following info. 1) Type of construction, 2) square footage, 3) distance to exposures. The hydrant mentioned above should be located at the Horizon Drive ent. as shown per our plat in the fire prevention office.						
4/14/81	Mt. Bell	No comments or objection to this item or vacation.						
4/14/81	City Utilities	Water and sewer lines are not shown. A location for a trash tank is not shown.						
4/14/81	City Police	Additional traffic to Horizon Drive.						
4/14/81	City Fire	We have no objection to this easement vacation. Will have to bring in complete plans of this development, so we can comment on Fire Protection.						
4/15/81	G.J. Drainage	Out of district.						
4/15/81	City Parks & Recreation	No comment.						
4/15/81	Public Service	Electric: No objections to easement vacation. Electric service to be at North end of Bldg. "B". Will need a location for padmount transformer. THI 4/8/81.  Gas: No objections. CB 4/10/81.						
4/16/81	Transportation Engineer	Trash receptacle?						

Easement Vacation

4/17/81

Staff Comments: POA for Horizon Drive.

Easement agreement (need copy).
Grade at entry from Horizon Drive.

Detailing of landscape, percentage of landscaping.

Access between pool and building.

Horizon Drive landscaping.

Elevation / height.

Adjacent property.
Seating cap. to coffee shop.

Signage detail.

Employee parking, coffee shop parking inadequate.

Very intense use.

No trash pick-up location.

Landscaping in parking lot. Utility service in rear not workable.

Drainage on next lot?

\*Construction must begin within 1 year of approval.

4/28/81

DUNIVENT/PRICE PASSED 6-1 (KAMICAR AGAINST) A MOTION TO RECOMMEND APPROVAL TO CITY COUNCIL OF #49-81, DEVELOPMENT IN H.O., CROSS ROADS MOTOR INN MOTEL, SUBJECT TO STAFF COMMENTS.

DUNIVENT/PRICE PASSED UNANIMOUSLY A MOTION TO RECOMMEND APPROVAL TO CITY COUNCIL OF #49-81, EASEMENT VACATION FOR A UTILITY EASEMENT.

5/29/84

O'DWYER/DUNIVENT PASSED 6-0 A MOTION TO EXTEND THE SITE PLAN FOR THE GRAND JUNCTION MOTOR HOTEL LTD. FOR ONE YEAR TO APRIL 1, 1985.

#### RESPONSE TO REVIEW SHEET COMMENTS

City File No.: 49-81

Activity: Crossroads Motor Inn

Phase: Easement vacation & site plan

in HO Zone

Location: .2 mile north of I-70 on Horizon Drive Petitioner: Grand Junction Motor Hotel, Ltd.

21535 Hawthorne Blvd. #532

Torrance, CA. 90503

Engineer: Paragon Engineering, Inc.

#### AGENCY

#### RESPONSE

Ute Water

Ute Water had no objections

City Engineer

Please find on the attached site plan additional drainage information in response to the City Engineer's comment. A power of attorney for full half street improvements on Horizon Drive is also attached.

City Fire:

Note the hydrant indicated on the attached site plan. Fire Flow calculations will be done in accordance with building permit process.

Mountain Bell:

Mtn. Bell had no comments or objections to the

proposal.

City Utilities:

Note that the water and sewer lines have been added to the attached site plan. A location for a trash tank is also indicated on the attached

site plan.

City Police:

Additional traffic would be generated to Horizon Drive. However, it should be pointed out that Horizon Drive is planned for major improvements

in the near future.

City Fire:

A complete set of construction drawings will be provided to the fire department in order that fire flow requirements can be calculated.

Grand Junction Drainage:

Drainage District indicated that this proposal

is out of their district.

City Parks & Recreation:

Parks and Rec. made no comment.

Public Service:

Petitioner has worked with Public Service in the

location for pad mounted transformer.

Transportation Engineer:

As previously stated, a trash pick up location is

shown on the attached site plan.

## RESPONSE TO REVIEW SHEET COMMENTS (continued)

City File No: 49-81

Activity: Crossroads Motor Inn

#### Staff Comments:

- 1. Attached is power of attorney for Horizon Dr.
- '2. Access easement agreement provided for on plat filed in Plat Book 11, Page 351
- 3. Grade at entry from Horizon Drive is presently less than the maximum allowable grade under current City Road Specifications.
- 4. Attached is a detailed landscaping plan.
- 5. Note stripped pedestrian crosswalk between pool and building on attached site plan.
- 3. Landscaping for Horizon Drive is indicated on the aforementioned landscaping plan.
- 7. Perspective drawing of proposed moted is attached.
- 8. Attached is a vicinity plan showing adjacent properties.
- 9. The proposal does not call for the development of a coffee shop, but does indicate a coffee lounge, which is an extension of the lobby within the motel.
- 10. Signage details will be provided at a later date. However, it should be pointed out that the proposed sign will be in keeping with previously approved signs by other proposals for this site. Additionally, the future sign will conform to the uniform sign code for Grand Junction and will have complete staff review.
  - 11. As previously stated, a coffee shop is not to be provided for in this proposal.

    The proposed plan does not include parking spaces for employee parking. However, it should be pointed out that normal motel operations call for employees primarily during hours when the motel is generally vacant.
  - 12. Note the trash pick up location on the attached site plan.
  - 13. Note the landscaping and parking areas on the attached detailed landscaping plan.
  - 14. No utility services are planned at the rear of the building.
  - 15. Note drainage details on attached detailed site plan.

nits	•	vacat	ion		Zo	ne <i>H.</i> 0	F49-81	٠.
ensity	•	ravai			Ta	x Parcel	l Number	
ctivity Develo	mont in	40 48	ACRAA RA	+ 1/20	nt nd	701-361	410مه	
ctivity Develop  hase Final	THERET MY	7.0. F.	LLS CELLER	w vu	The Corn			
common Location <sub>k</sub>	Fost N	27 75	Section	2 line	Al IA	al HOR	i2no	
Drzive	-421.406	)	<u> </u>	K.LSES FV C.	7 10.00	0		
ate Submitted	Date	e Mailed Out 4-	3-81		Date Posted	3		
day Review Period				MCC Inform				
ate Adjacent Property Owners Not:			,			tfied of MCC/CI		
review agencies	A B C D E	FG H 1 J K	LMNO	PQRST	U V W X	Y Z AA BB	CC DD EE F	F
Development Dept.					•	000	•	•
County Road County Health								-
County Surveyor					•			
County Parks/Recreation County Engineer								100
Transportation Engineer								
City Engineer City Utilities								
City Parks/Recreation								
City Police Dept.							•	
County Sheriff  Floodplain Administration							•	
Comprehensive Planning	•						0	_
G.J. Dept. of Energy								
Irrigation G.V.								
Oralnage GJ Water (RB) Clifton)								
Sewer								
G.V. Rural Power Mountain Bell				<del>- - </del>			3	
Public Service (2 sets)	•						0	
Soil Conservation State Highway Dept,			+++-					
State Geological							9	
State Health Dept. Transamerica			+				13 1	
Water & Power Resources								
Mack, Mesa, Collbran, Palfsade, Fruita, DeBeque, G.J., Mesa Cnt			14				9	
OTHER:					4			1
)			++++	<del>[                                    </del>				
	188						ã	
totals	27		2 6	358	2 1	222	29 27	2
<b>()</b>								
GIPC -1/2	8/81	poroued	Nev.	in H.	0 \$ 0	aseme	vt 1/20	 سا
ZZ	<u> </u>	Subject	tos	tall b	revièi	D. com	neuto	
UC 5/	20/81 ZI	Coll-	relluga	HITE	s Ste	TISE	Alm	10
	1/	comm	ents			11		
CLIPC 3/20	Jeh R	eschedule	low	Mars	Cape	ν		
ATPC 5/20	189	xtension	granded	ful Apr		1985		
CK 715	184 6	Neusian	BANKON	d nu n	u P.C		)	
	<u> </u>	nimutes of	bear	in die		$\overline{\nu}$	·	M
GJPC 4/30		1	1.1	indicati.	an IDW	unth ext	ension	<u> '</u>
<b>3</b> -1/30	/85 ro	K. Jyes	- exten	n Slan				
5	· · · · · · · · · · · · · · · · · · ·	····	<del></del>	· · · · · · · · · · · · · · · · · · ·				
			·	<del></del>				
			<del></del>					
Open Space I	edication (acreage	e)	5% 0.	S. Fee Require	ad \$	Paid Rece	eipt #	
City Recording Fe	e Required \$		Paid (Date)		D	ate Recorded		_
County				Dat	e Resolution M	alled		



CITY OF GRAND JUNCTION-MESA COUNTY-COLORADO 8150

December 3, 1981

Chossids Inn File Dev in Ho

77

Bill Moffet
Paragon Engineering
2784 Crossroads Blvd., Suite 104
Grand Junction, CO 81501

RE: Crossroads Motor Inn - change of property line

Dear Bill:

This is to confirm our conversation of December 2, 1981 regarding a minor change on the Crossroads Motor Inn plan necessitated by the resolution of the property line dispute. I understand that the westerly property line has shifted to the east, the shift varying from approximately 2' to 6' along Horizon Drive.

The two options we discussed were:

- 1) Skew the entire plan to the East picking up the extra land via a perpetual easement from the next parcel.
- Absorb the difference on the west and not modify the plan. This can be done and not affect the structure set backs although it will decrease some land scaped area, particularly adjacent to Horizon Drive.

Neither of the changes could be termed significant and would not have to return to Planning Commission for approval. While either of the changes would be acceptable, the first one would be perferable from our point of view since it would maintain the integrity of the entire plan as approved. It would also keep the maximum amount of landscaping possible along Horizon Drive.

Please contact me when you make a decision which way to go. Either way, we will need a amended plan for our files.

Sincerely,

Karl Metzner

Assistant Director

KM/ja

SPIERER AND WOODWARD

JOHN A. WOODWARD
STEVEN F. SPIERER
HENRY A. HOLGUIN
BENNETT ALAN RHEINGOLD

ATTORNEYS AT LAW
A PROFESSIONAL CORPORATION
RECEIVED MESA COUNTY

RECEIVED MESA COUNTY DEVELOPMENT DEPARTMENT

FEB 7 1983

DEL AMO FINANCIAL CENTER
21535 HAWTHORNE BOULEVARD, SUITE 532
TORRANCE, CALIFORNIA 90503-8878
AREA CODE 213

**TELEPHONE 540-3199** 

099061

OUR FILE NO ....

February 3, 1983

NANCY A. MOHR

Robert Golden
City Planner
City/County Planning Department
559 White Avenue, Room 60
Grand Junction, Colorado 81501

Re: Cross Roads Motor Inn/Horizon Drive (Lot adjacent to Holiday Inn)

Dear Mr. Golden:

This letter is written in response to the recent materials which I received from your office regarding a hearing to take place on Feburary 8, 1983 involving the question of whether an extension of time would be granted for development of this project.

The basic project is for the construction of a 113 room motor hotel with at least 113 parking spaces on the subject property. The project would be of a three story design with extensive landscaping of the site. After construction the motor hotel would most likely be affiliated with a national franchise such as Travel Lodge. The motel would feature large quality rooms at a reasonable price aimed primarily at the middle of the market, including the business traveler.

Although planning of the project was begun some time ago and has been substantially completed, development of the project has been delayed for a variety of reasons. First, the high interest rates which were experienced over the past year delayed the project for a significant period of time. Second, the curtailment of oil shale developed and oil and gas drilling in the area have resulted in a short term deminished demand for hotel and motel rooms. Third, a significant amount of construction has been undertaken in the area. In our opinion this has resulted in what will be a temporarily "over built" situation.

Robert Golden City Planner February 3, 1983 Page 2

We believe that this project is compatible with other development in the area. As you are well aware a number of other hotels exist or are under construction on Horizon Drive. Our project is asthetically adapt to the area and will not interfere with the use or operation of any adjacent properties.

Our group has every intention of completing the project as soon as is reasonably possible. We believe that our site is well located in what we consider to be a city with extremely favorable long terms prospects. Therefore, we respectfully request an extension of one year of the approval previously granted to commence the project. To this end, we have requested that Ward Scott of Scott and Company represent us at the hearing. Ward is an investor in our group and has significant first hand knowledge of the site and our proposed development.

You consideration of this request is most appreciated.

Sincerely,

GRAND JUNCTION MOTOR HOTEL, LTD.

John A. Woodward General Partner

JAW/s

## **MEMORANDUM**

TO: Participants in February 8, 1983, Public Hearing

FROM: Grand Junction Planning Commission and Planning Department

DATE: April 12, 1983

RE: Follow-up to Public Hearing

The Grand Junction Planning Commission would like to thank you for your cooperation and participation in the public hearing February 8. Copies of the minutes are enclosed for your records.

The information you provided will be used by the City in its capital improvements programming and annual budgeting of expenses for the expansion of public services and facilities. Through this hearing process you have shown that your projects are still active and being pursued, while, at the same time, seven projects are being recommended for reversion to the City Council. The net reduction of units/spaces on file are:

	Residential <u>Units Acres</u>	Commercial Sq. Ft. Acres			
Total of all files reviewed Projects recommended for reversion	1015 96.94 15 3.59	277,398 59.82 154,975 5.95			
New net total	1000 93.35	122,423 53.87			

Based on this information, the City will be able to better provide public services and facilities for your projects as the development occurs.

The Commission feels this dialogue with the development community is valuable. Because our concerns and interests overlap, this exchange should be mutually beneficial.

As follow-up from the February 8 public hearing, the Grand Junction Planning Commission clarified areas of concern for the petitioners and their representatives as to what constitutes start of a project.

Memorandum April 12, 1983 Page 2

A project must obtain a building permit in order to qualify as starting construction. Destruction or demolition does not constitute beginning the project, nor does site work. Only that work applied for and approved by means of a building permit will suffice for starting a project.

If you have other questions or concerns, please feel free to contact this office. Your cooperation has been appreciated.

BG/vw



CITY - COUNTY PLANNING

grand junction-mesa county 559 white ave. rm. 60 grand jct.,colo. 81501 (303) 244-1628

February 13, 1984

TO:

All Owners/Petitioners

FROM:

Grand Junction Planning Commission Grand Junction Planning Department

RE:

Enforcement of Development Schedules

Enforcement of development schedules of previously approved projects is an on-going concern for the City of Grand Junction. The City Planning Commission will be having their annual Extension/Reversion public hearing on Tuesday, March 20, 1984 at 7:00 p.m. in the City/County Auditorium, 520 Rood Avenue, Grand Junction, Colorado. You or your representative must be present.

By using the timeframes expected for development, the City is able to anticipate the needs for public services and improvements to provide service for these projects and surrounding areas. The City can also schedule those capital improvements required to be completed in conjunction with the project development itself.

The hearing will not be a re-review of the project for technical issues. It will be a discussion of anticipated timeframes for project buildout, and the likelihood of the project itself. Any project discussed without the Owner/Petitioner or representative present at the special hearing will be automatically recommended for reversion.

If an extension is requested by the Owner/Petitioner, the Grand Junction Planning Commission may grant an extension for one year. If the Owner/Petitioner requests a reversion, the Grand Junction Planning Commission will recommend reversion of that project and/or zone.

Enclosed is your project violation of the Grand Junction Zoning and Development Code. Also enclosed is the required submittal information for the Grand Junction Planning Commission to review.

We appreciate your continued cooperation in this process.

If you have any questions, please contact the City Planning Department at 244-1628.

Thank you.

BG/tt

粉

**Enclosures** 



#### 640 GRAND AVENUE • GRAND JUNCTION, COLORADO 81501 • PHONE 303 - 241-1111

rescheduled to 15 GJRC weeting in may 1984.

March 12, 1984

RECEIVED GRAND JUNCTION PLANNING DEPARTMENT

MAR 1 2 1984

City Of Grand Junction
City Planning Department
Mesa County Court House
Grand Junction, Colorado 81501

Attention: Ms. Kim Laing, Planning Technician

Subject: Expiration of Site Plan for Grand Junction Motor Hotel

Limited

Dear Ladies And Gentlemen:

With regard to the hearing for possible extention of the site plan for Grand Junction Motor Hotel Limited, I submit the following:

- a. The property fronts along Horizon Drive immediately adjacent to the northeast (airport side) of the Holiday Inn, and is identified by the Assessor Map as schedule number 2701-361-22-016. The undersigned is a limited partner and agent for Grand Junction Motor Hotel Limited and will act for them with respect to the subject hearings.
- b. The project status is that construction drawings per the approved site plan have been completed and are ready for bid. However, because of the owner's perception of a current motel room supply well in excess of demand, the project has been placed on indefinite hold pending a favorable market change. The partners have expended nearly \$100,000.00 in organizational, travel, and design efforts.
- c. As mentioned, the development schedule is on "hold" pending a significant improvement in the market, which they believe will occur within the next two to five years.
- d. The project has been through final site plan approval, and as noted above, the design construction drawings have been completed.
- e. Grand Junction Motor Hotel Limited requests a three year extention of their approval status. As mentioned above, considerable efforts and money has been invested in the project. They feel the site

1 yr. approval

-Page 2ultimately represents one of the best remaining Horizon Drive sites for a mid-price range motel. If the three years is not available, then we request the maximum allowable time. Very Truly Yours, Mard Scott WS/crn