### **Table of Contents**

File\_1982-0046 Date\_\_7/10/02 Project Name: Cedar Square Professional Building - Rezone RSF-8 to PB

A few items are denoted with an asterisk (\*), which means they are to be scanned for permanent record on the in some r с instances, not all entries designated to be scanned by the department are present in the file. There are also documents e a specific to certain files, not found on the standard list. For this reason, a checklist has been provided. s n Remaining items, (not selected for scanning), will be marked present on the checklist. This index can serve as a quick e n n e guide for the contents of each file. d t Files denoted with (\*\*) are to be located using the ISYS Query System. Planning Clearance will need to be typed in full, as well as other entries such as Ordinances, Resolutions, Board of Appeals, and etc. X Х \*Summary Sheet - Table of Contents X X **Review Sheet Summary** Application form **Review Sheets** Х Receipts for fees paid for anything \*Submittal checklist \*General project report Reduced copy of final plans or drawings Reduction of assessor's map Evidence of title, deeds X X \*Mailing list to adjacent property owners Public notice cards Record of certified mail X Legal description Appraisal of raw land Reduction of any maps - final copy \*Final reports for drainage and soils (geotechnical reports) Other bound or nonbound reports Traffic studies Individual review comments from agencies \*Consolidated review comments list X X \*Petitioner's response to comments \*Staff Reports \*Planning Commission staff report and exhibits \*City Council staff report and exhibits \*Summary sheet of final conditions \*Letters and correspondence dated after the date of final approval (pertaining to change in conditions or expiration date) **DOCUMENTS SPECIFIC TO THIS DEVELOPMENT FILE:** X X Action Sheet Memo from Planning Commission to All Petitioners re: Extension request until 4/1/85 - 3/26/84 X X Review Sheet Summary X X Planning Commission Minutes - \*\* - 7/27/82, 10/26/82 Review Sheets Final Plan and Plat Х X Subdivision Summary Form - 10/1/82 Development Application - 9/30/82 Х Х X X Power of Attorney - \*\* - 12/4/82 Х Irrigation Commitment Letter - 10/1/82 Request for Treasurer's Certificate of Taxes Due-9/30/82 X X Development Improvements Agreement - \*\* - 2/8/83 X Х Building Permit Guarantee X X Ordinance No. 2078 - \*\* Х Record of Final Plat Recording - 1/26/83 X X Soil Classification X X Letter from Ron Rish to Daryl K. Shrum re: review of construction plan-X Deed 1/18/83 X X Letter from Ron Rish to Daryl K. Shrum re: construction plan comments-X X Progress Report PDC Subdivision – Filing Number 2 12/30/82 Х Letter from Chief Wes Painter to Sam Haupt, P.D.C. Investment, Inc. re: Fire X X Certified Memo from Planning to All Petitioners and Owners re: Dept. not requiring additional protection with the remodel-10/11/82 enforcement of Development Schedules - 2/1/384 XX Х Public Notice Posting – 10/12/82 Location & Vicinity Map Request for Time Extension X Circulation Plan Х X X Outline Development Plan X X Project Narrative

### P.D.C. SUBDIVISION . FINAL PLAN AND PLAT

P.D.C. Investments, Incorporated, the owner of .719 acres of land zoned Planned Business located immediately north of the Cedar Square Shopping Complex (605 26½ Road) requests that the final plan and plat is approved by the City of Grand Junction. The subject parcel (lots 1 and portions of lots 2 and 3 of Fairmount Heights Subdivision) is proposed to be subdivided into two lots which will comprise P.D.C. Subdivision Filing Number Two. Lot 1 (.252 acres) will be used exclusively as a parking lot to serve the employees of the existing Shopping Center, while lot 2 (.467 acres) will accomodate a small office building.

Careful attention has been given to preparing a final plan which insures land use compatibility with the neighborhood while simultaneously providing an efficient and safe circulation system. To accomplish these objectives, the plan incorporates the following key features.

- 1. The establishment of a 2,306 square foot professional office building on lot 2 by remodeling the interior of the existing rental house and by converting the existing carport into office space. The architecture of the carport conversion will be similar to the existing structure. The office will be used exclusively for the provision of professional services. The ideal and anticipated use in this area is for a medical office, although other feasible uses include law, accounting, real estate, engineering and insurance, etc., types of services.
- 2. Thirty-five (35) parking spaces are proposed which will be used by the office and the employees of Cedar Square businesses. The new office building will be served by 15 parking spaces (6 for employees and 9 for clients) and the remaining 20 spaces will be assigned to employees working at Cedar Square. The provision of an additional 20 spaces will help alleviate the existing parking problems at Cedar Square. Currently, Cedar Square customers and employees have difficulty finding a parking space in the designated lot. As an alternative, parking is occurring in the Patterson Road right-of-way, at St. Mary's and on the adjoining Doctor's office property.
- 3. The office will blend in well with the surrounding four single family residences since the office will appear as a single family home. The Mottram property to the north is already screened by a 6 foot wooden fence and the properties to the east across 7th Street will continue to view the existing structure and large landscaped lawn. The visual character of the neighborhood will not be altered since the proposed on-site traffic circulation lanes and parking areas will be screened by existing and additional plant materials.

The main office entrance will be from the west, thus, the four surrounding neighbors will have no indication that the structure is being used as an office instead of a single family residence. Minimal activity will occur at the project in the evenings since office and parking utilization will primarily occur during standard business hours.

4. Access to the proposed Cedar Square Professional Office and parking lot will occur from the alley located between the existing neighborhood shopping center and the adjacent Doctor's office. The alley currently provides ingress and egress to the Doctor's office 44 stall parking lot and provides access to the Mottram (028), Vandover (029) and proposed project properties. As stipulated during the rezone phase of the project, P.D.C. Investments will be responsible for widening the existing 20 foot alley to a 25 foot right-of-way and pave the alley from Patterson Road to the southwest corner of lot 1. A quit claim deed will be issued to the City for the additional five feet of alley right-of-way prior to recording the final plat. In addition, the alley mat will be 24 feet and the improvements will be closely coordinated with the City Engineer prior to construction. The existing parallel parking on the west side of Cedar Square will be eliminated and no parking signs will be placed along the alley.

The main ingress and egress point to serve the proposed project is located at the southwest corner of lot 1, which is immediately adjacent to the alley right-of-way. A one-way egress point is also proposed approximately 50 feet west of the southeast corner of the project which will tie into the Cedar Square service road with traffic exiting onto Seventh Street. (Refer to the proposed traffic circulation plan). A safe and efficient traffic circulation system will be insured since the projects one-way exit point will feed into the existing one-way service road and a stop sign is proposed just south of the 7 to 11 Store. Thus, traffic will be required to stop before reaching the Cedar Square Seventh Street curb cut. In the case of an emergency, the projects second egress point could be used for ingress purposes.

As recommended by the City Planning Commission, access to the Mottram property to the north has been insured across the P.D.C. properties. The project consultants have met several times with Mr. Mottram and he has approved the access plans. The Mottram property will be served by three access points, including the existing alley, Seventh Street driveway and through the proposed parking lots internal driving aisles. As shown on the plat, the parking areas will be dedicated as an ingress, egress and utility easement which will allow the Mottram property perpetual access. A gate will be installed at the northern boundary of the parking area which will be exclusively used by the property owners to the north. The gate will provide an alternative access location for the adjacent property owners while simultaneously preventing traffic utilizing the office building from gaining access directly from Seventh Street.

The private drive off of Seventh Street currently serves both the P.D.C. and Mottram properties with the property line actually dissecting the driveway. As agreed by the Mottrams, an ingress and egress easement will be deeded to them across a portion of the P.D.C. driveway to obtain additional access right-of way. In essence, the ingress and egress easement will square up the access dimensions of the driveway. (Please refer to the plan for a further explanation.) The driveway will only be used by the Mottrams and by emergency vehicles. A fence will be installed near the northeast corner of the office building to prevent access to and from the business use and no parking signs will be posted along the driveway.

Activity at the Cedar Square Professional Office will represent the only new generator of traffic in the immediate vicinity. It is estimated that 40 to 60 additional trips will be generated by the office with no noticeable impact occurring on Seventh Street and Patterson Road. Both Seventh Street and Patterson Road are principal arterials with traffic being generated from the entire valley. Traffic volumes on the arterials cannot be attributed to any given project.

- 5. Additional landscaping for screening and aesthetic purposes will be undertaken. Plant materials used at Cedar Square will also be used to provide additional landscaping at the office and parking facility project. Plant materials include Seagreen, Junipers, English Ivy, Austrian Pine, Rocky Mountain Ponderosa Pine and Spreading Junipers. (Refer to the Plan.) The existing lawn and plant materials will be maintained by utilizing the existing underground water sprinkling system. P.D.C. owns 5 shares of Grand Valley Irrigation Company water.
  - 6. All public utilities and services are readily available to serve the project and no major public utility expansions will be required. Existing utilities serving the house will be used to serve the office with the only exception being the construction of a new sewer line (refer to the Plan). The existing septic tank will be abandoned. Drainage will be accomodated by installing a catch basin in the middle of the parking lot and storm run-off will be transported by an 8 inch pipe to Seventh Street. The Fire Department has agreed that additional protection is not warranted since the project only represents remodeling.

-3-

(Refer to the attached preliminary agreement between P.D.C. and the Fire Department.) Based on conversations with the Planning Department, a soils report may need to be submitted to the Building Department prior to enclosing the carport.

In summary, the project is designed to be compatible with the surrounding neighborhood and will allow Cedar Square to install needed employee parking. As a result of the nature of the project, the owners have decided not to file any protective covenants or restrictions. Once the project is approved by the City and recorded, all site improvements are expected to be completed within 12 to 18 months.

-4-

September 27, 1982

Sam Haupt HOME LOAN & INVESTMENT INC. 1354 East Sherwood Grand Junction, CO 81501

RE: Fire Protection, Cedar Square Development, 7th & Patterson. Fire #46-82

September 24, 1982, your agent Daryl Shrum, Chief R. T. Mantlo, and I met, concerning provision of additional Fire Hydrants and water line up-grade for Cedar Square.

It was agreed by all present, that additional Fire Protection would be desirable, but due to the fact that all City lines are on the South side of Patterson and Ute Water lines in 7th Street are not adequate size for fire protection, the Fire Department would not require additional protection, with the remodeling of the existing residence to office space.

It was also agreed, that any further development at this location, then additional fire protection would be required and that all those concerned would share in cost of providing adequate fire protection lines and hydrants. Thank you.

Chief R. T. Mantlo

Btn. Chief Wes Painter

Sam Haupt, Owner

Daryl Shrum, Agent

Subscribed and sworn to before me this \_\_\_\_\_day of \_\_\_\_\_19\_\_\_

	No	otary	Public	
Му	Commission	expir	es	P. 1000 - 100 - 100 - 100 - 100 - 100 - 100 - 100 - 100 - 100 - 100 - 100 - 100 - 100 - 100 - 100 - 100 - 100 -

Project narrative and rezone impact statement for Cedar Square Professional Office and expanded Cedar Square shopping Center parking facilities.

PDC Investments, Inc., the owner of .788 acres, located immediately north of the Cedar Square Shopping Center, request that the existing RSF-4 zoning be changed to Planned Development Business (PDB). The subject parcel (lots 1 and 2 of the Fairmont Heights Subdivision) contains one single family residence which is being used as rental property. The property is in the same ownership as Cedar Square which is zoned PDB.

Careful attention has been given to preparing a site plan which insures land use compatibility with the neighborhood while simultaneously providing an efficient and safe circulation system. To accomplish these objectives, the outline development plan incorporates the following key features:

- 1. The establishment of a 2,306 square foot professional office building by remodeling the interior of the existing rental house and by converting the existing carport into office space. The architecture of the carport conversion will be similar to the existing structure. The office will be used exclusively for the provision of professional services. The ideal and anticipated use in this area is for a medical office, although other feasible uses include law, accounting, real estate, engineering and insurance, etc., types of services.
- 2. Thirty-six (36) parking spaces are proposed which will be jointly used by the proposed office and the employees of Cedar Square businesses. The new office building will be served by 14 parking spaces (6 for employees and 8 for clients) and the remaining 22 spaces will be assigned to employees working at Cedar Square. The provision of an additional 22 spaces will help alleviate the severe parking problems at Cedar Square. Currently, Cedar Square customers and employees have difficulty finding a parking space in the designated lot. As an alternative, parking is occurring in the Patterson Road right-of-way, at St. Mary's and on the adjoining Doctor's office property.
- 3. The office will blend in well with the surronding four single family residences since the office will appear as a single family home. The Mottram property to the north is already screened by a 6 foot wooden fence and the properties to the east across 7th Street will continue to view the existing structure and large landscaped lawn. The visual character of the neighborhood will not be altered since the proposed on-site traffic circulation lanes and parking areas will be screened by existing and additional plant materials.

The main office entrance will be from the west, thus, the four surrounding neighbors will have no indication that the structure is being used as an office instead of a single family residence. Mininal activity will occur at the project in the evenings since office and parking utilization will primarily occur during standard business hours. Project Narrative and Rezone Impact Statement - Cedar Square Professional Bldg.

Page 2

4. Access to the proposed Cedar Square Professional Office and parking lot will occur from the existing 20 foot alley located between the existing neighborhood shopping center and the adjacent Doctor's office. The alley currently provides the main ingress and egress to the Doctor's office 44 stall parking lot and provides access to the Mottram (028), Vandover (029) and proposed project properties. In addition, the alley provides access to the Cedar Square parking spaces located on the west and north side of the building and provides circulation to the one-way service road located behind Cedar Square. Thus, the alley is currently being utilized as the central circulation system to serve the area.

The main ingress and egress point to serve the proposed project is located at the southwest corner of the property which is immediately adjacent to the alley right-of-way. A one-way egress point is also proposed approximately 50 feet west of the southeast corner of the project which will tie into the Cedar Square service road with traffic exiting onto Seventh Street. (Refer to the proposed traffic circulation plan). A safe and efficient traffic circulation system will be insured since the projects one-way exit point will feed into the existing one-way service road and a stop sign is proposed just south of the 7 To 11 Store. Thus, traffic will be required to stop before reaching the Cedar Square Seventh Street curb cut. In the case of an emergency, the projects second egress point could be used for ingress purposes.

Activity at the Cedar Square Professional Office will represent the only new generator of traffic in the immediate vicinity. It is estimated that 40 to 60 additional trips will be generated by the office with no noticeable impact occurring on Seventh Street and Patterson Road. Both Seventh Street and Patterson Road are principal arterials with traffic being generated from the entire valley. Traffic volumes on the arterials cannot be attributed to any given project.

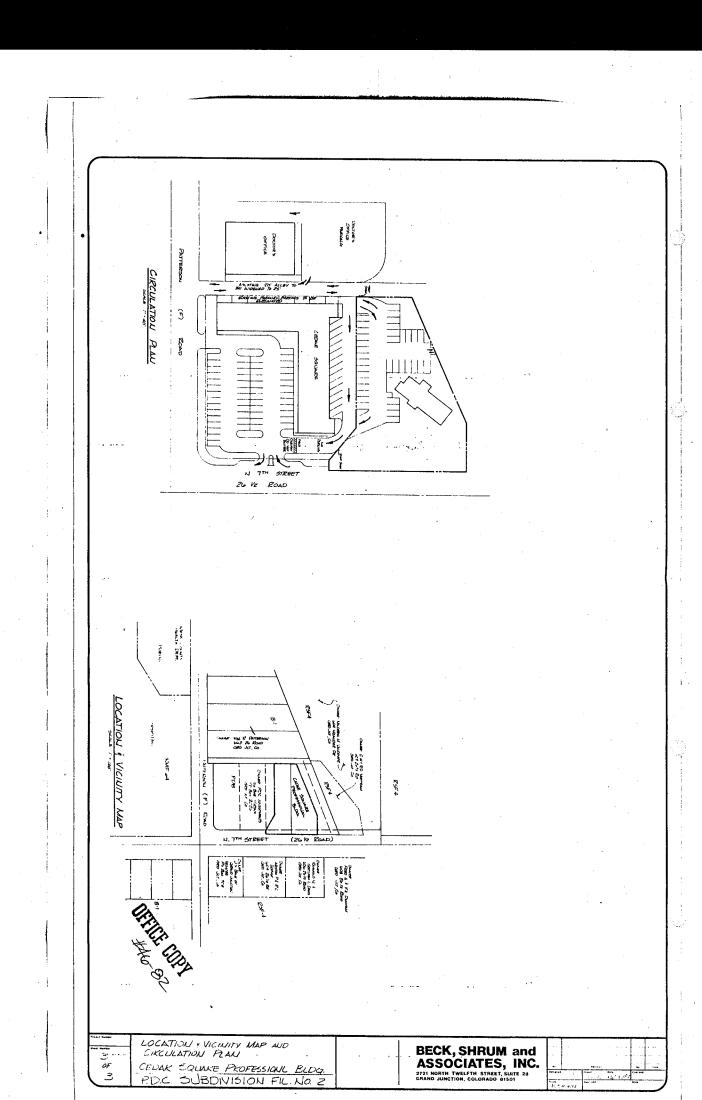
PDC fully realizes that the existing alley should be paved to serve the land uses in the area. PDC is willing to participate with the surrounding property owners and the City to pave the alley.

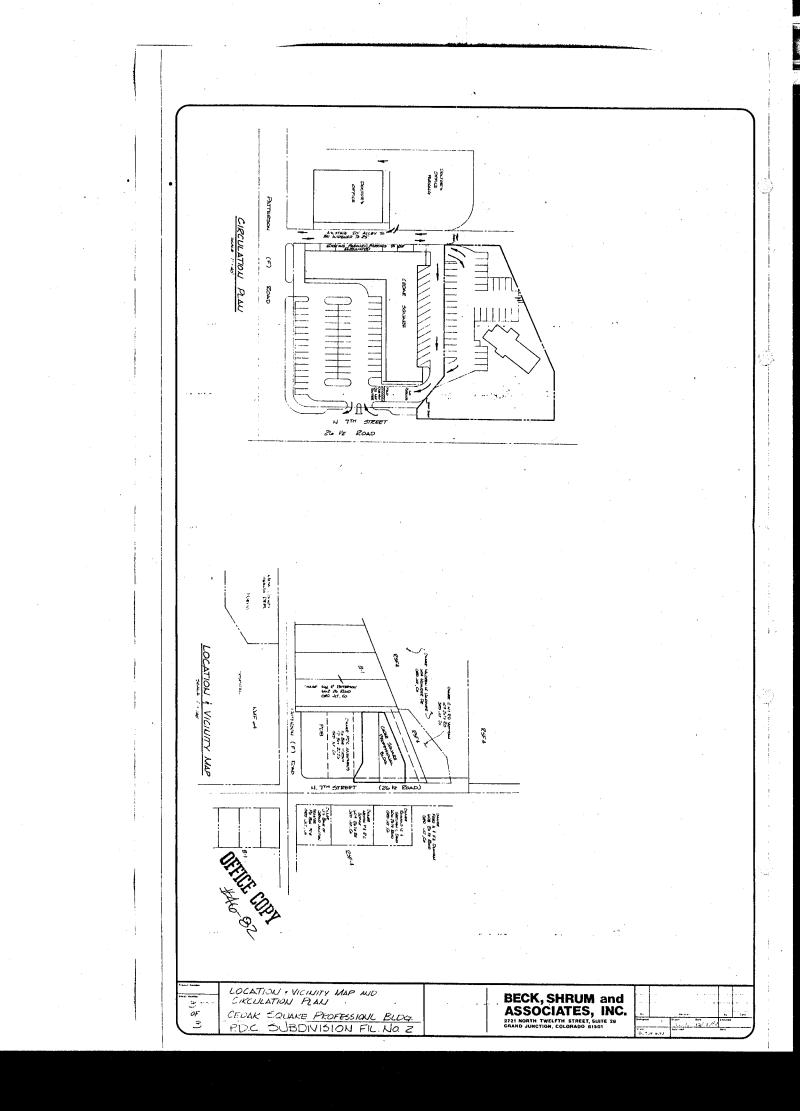
5. Additional landscaping for screening and aesthetic purposes will be undertaken. Plant materials used at Cedar Square will also be used to provide additional landscaping at the office and parking facility project. Possible plant materials include Cistana Plum, Potentialla, Austrian Pine, Spreading Junipers, Green Ash, Common Purple Lilac, and Colorado Redosier Dogwood, etc. A detailed landscaping plan will be submitted with the final plan. Special emphasis will be placed on selecting and locating plant materials, which will screen the proposed uses from the surrounding single family residences.

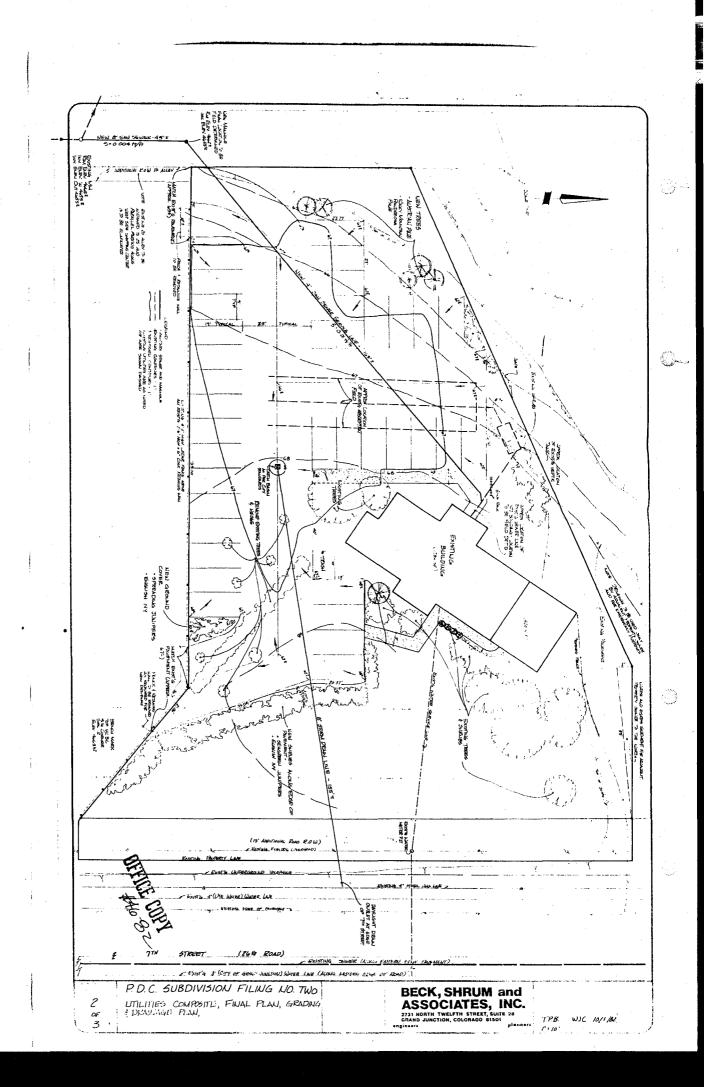
The original plan submitted for the property in 1981 has been substantially modified with the proposed plan being highly sensitive to protecting the integrity of the neighborhood. The site design of the project insures compatibility with surrounding uses and zoning. The project is warranted and feasible due to the adjacent B-1 and PDB zoning and represents an optimal location for a small professional office. The project is appropriate at this location as a result of previously approved commercial, business and public uses in the area with external traffic circulation being provided by two principal arterials. The Planning Department's review comments on the previous project submittal were supportive of a zoning change and indicated the need to further establish the intersection as a minor commercial node (Refer to file 81-80, Review Sheet Summary). There has been a change in the character of the area over the last 10 years and additional change will undoubtedly occur when the Horizon Drive expansion project is undertaken.

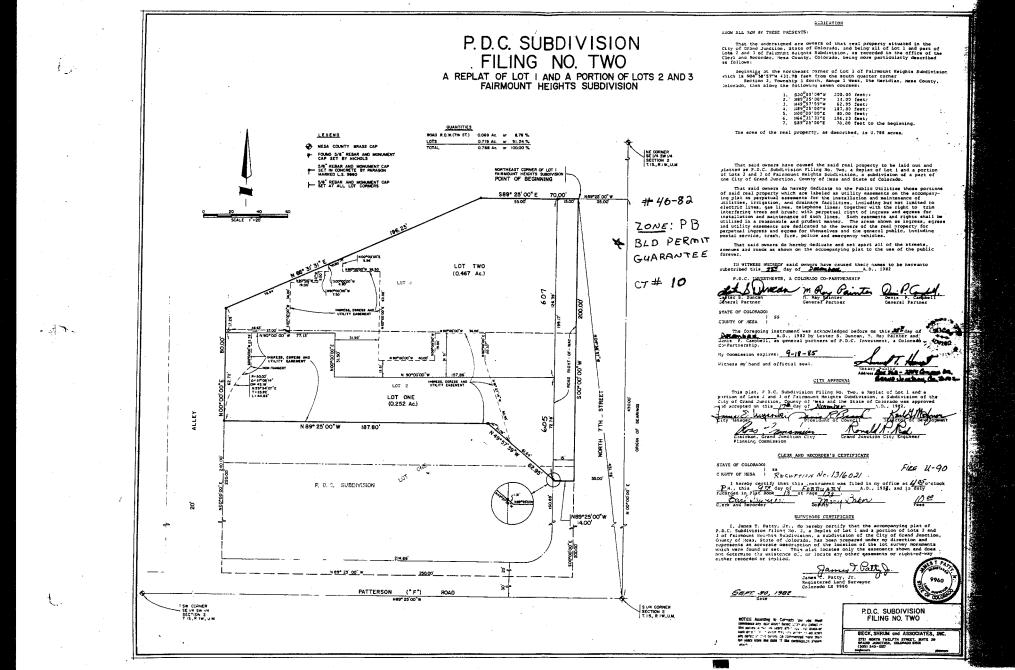
All public utilities and services are readily available to serve the project and no major public utility expansions will be required. The Seventh Street Corridor Policies are supportive of the project stating that shopping/business uses should be located at the intersection of two major streets and that existing residential areas should be projected. Once the project is approved by the City, all project improvements will be completed within 12 to 18 months.

In summary, the project is designed to be compatible with the surrounding neighborhood and represents an appropriate land use at the intersection of two arterial streets. The project will allow Cedar Square to install needed employee parking and the outline development plan justifies remodeling the existing single family home into a small office.









C.W. & R.D. Mottram 609 26½ Rd. Grand Junction, Co. 81501

#46-82

PDC Investments 790 Wellington Grand Junction, Co. 81501

### #4682

Fred A. & F. A. Dunham  $608 \quad 26\frac{1}{2}$  Rd. Grand Junction, Co. 81501

#46-82

PDC Investments 1354 E. Sherwood Dr Grand Jct. CO 81501 #96-82 Mildred M. Vandover 604 Meander Dr. Grand Junction, Co. 81501

### #4682

#46-82

PDC Investments % Bob Hiron P.O. Box 2026 Grand Junction, Co. 81501 #4682

Weston P. & R.C. Edfa**s**t 604 26½ Rd. Grand Junction, Co. 81501

#4682 Beck-Shrum Assoc 2721 N. 1244 Street Grand Let. CO 81501 Wm. R. Patterson 662 26 Rd. Grand Junction, Co. 81501

### #46-82

Raymond & Gretchen L. Davis 606 26½ Rd. Grand Junction, Co. 81501

#46-82

U.S. Bank of Grand Jct(Trustee) P. O. Box 908 Grand Junction, Co. 81502

#46-82

## REVIEW SHEET SUN.MARY

FILE NO. <u>46-82</u> TITLE HEADING <u>Cedar Square</u> \_\_\_\_\_ DUE DATE \_\_\_\_\_\_

ACTIVITY - PETITIONER - LOCATION - PHASE - ACRES Petitioner: P.D.C. Investments/ Dr. Ray

Painter. Location: 605 26.5 Road. A request to change from residential single family

uses at 8 units per acre to planned business uses on approximately .778 acre. a. Consideration

.

of rezone. b. Consideration of outline development plan.

PETITIONER ADDRESS 1354 E. Sherwood Drive

• • • • • •

ENGINEER Be	ck, Shrum & Associat	
DATE REC.	AGENCY	COMMENTS
7/8/82	Public Works	Utilities are not shown. How are water and sewer services presently provided?
7/8/82	Planning Staff Comments	Note: This is an ODP. A final and/or preliminary will be required prior to any construction. The resolution of parking grade, alley improvements, neighborhood objection etc. will be required prior to final if ODP and rezone are approved.
		Impact Statement: Impact Statement states the petitioner will participate in alley improvements with adjacent property owners and the city. The City Engineer should be contacted as to the extent of participation the city is willing to do. Have the neighbors (that previously objected) been contacted as to the revised plan? The rezone is in question. If approved, all technical issues including utilities, grade, access fill etc. need to be resolved prior to final submittal
	· · ·	Site Plan: Parking for business, employees, Cedar Square etc. will need to be desingated as such. Curb blocks will be required to prevent overhang. Need to coordinate with Building Department and Fire Department for access, safety, fire hydrants etc. for changing use of building from residential to business. What about signage for proposed building? The city may reugire the alleyway to be widened to a 25' ROW with 24' of pavement. If so, a dedication will be required. As a result, the parallel parking on the west side of the existing Cedar Square may need to be removed.
7/9/82	Trans. Engineer	If the alley (off of Patterson Rd) is to be used for access, I feel it should be paved and widened to 24' and the parallel parking spaces adjacent to Cedar Square should be eliminated. Sight distance should be checked at the east drive. There are no aisle dimensions. It is not a good idea to have parking spaces perpendicular to each other. The drop-off onto the alley by the 25' driveway should be leveled off.
7/12/82	City Engineer	The alley should be dedicated to 25 ft width and paved to 24 ft. width. Utilities should be shown on the plan to include line sizes, hydrant and manhole locations. Fill encroachment into the dedicated alley at west edge of this property should not be allowed. With the drop- off and parking lot layout shown, a wall may be needed. No strom drainage plan is shown. Where will the runoff from the paved area outlet? It should not dump onto the neighbor's property.

7/13/82 City Lice Late See next gage

File #46-82, Rezone RSF-8 to PB and Cedar Square Professional Bldg. - Outline Development Plan Review Sheet Summary

Pa	ge	2			

DATE REC.	AGENCY	COMMENTS
8/5/82	GJPC Minutes of 7/27/82	MOTION: (COMMISSIONER DUNIVENT) "MADAM CHAIRMAN, ON ITEM #46-82, CONSIDERATION OF THE REZONE, I MOVE WE FORWARD THIS TO CITY COUNCIL WITH THE RECOMMENDATION OF APPROVAL, PROVIDING THE RIGHT-OF-WAY WITH THE MOTTRAM PROPERTY (ADJA- CENT PROPERTY OWNER) IS RESOLVED BY PRELIMINARY PLAN TIME." COMMISSIONER O'DWYER SECONDED THE MOTION. CHAIRWOMAN QUIMBY REPEATED THE MOTION. CALLED FOR A VOIE AND THE MOTION

REPEATED THE MOTION, CALLED FOR A VOTE AND THE MOTION CARRIED 5-0. MOTION: (COMMISSIONER DUNIVENT) "MADAM CHAIRMAN, ON ITEM #46-82, CONSIDERATION OF OUTLINE DEVELOPMENT PLAN, I MOVE WE FORWARD THIS TO CITY COUNCIL WITH THE RECOMMENDATION OF <u>APPROVAL</u>." COMMISSIONER O'DWYER SECONDED THE MOTION. CHAIRWOMAN QUIMBY REPEATED THE MOTION, CALLED FOR A VOTE AND THE MOTION CARRIED 5-0.



## · ENGINEERS · PLANNERS ·

2721 North Twelfth, Suite 28 Grand Junction, Colorado 81501 (303) 243-1227

Thomas P. Beck, P.E. Daryl K. Shrum, A.P.A.

July 21,	198	RECEIVED MESA COUNTY DEVELOPMENT DEPARTMENT
		JUL 22 1982
		n an

Dear Bob:

Mr. Bob Goldin City Planner

359 White Ave., Rm. 60 Grand Junction, Co. 81501

The following is our response to the City's review comments concerning the Cedar Square Professional Office Project (File 46-82).

- 1. The great majority of the comments are technical engineering concerns which will be addressed during the final development phase of the project. The City's regulations do not require detailed utility analysis, etc., at the rezone ODP stage.
- 2. The petitioner is willing to widen the alley to a 25 foot right-of-way, pave the alley from Patterson Road to the entrance of the project (southwest corner) with a 24 foot wide mat and eliminate the existing parallel parking on the west side of Cedar Square. The Petitioner will continue to pursue participation arrangements with surrounding property owners and the City to upgrade the alley.
- 3. The parking spaces west and southeast of the proposed office building will be assigned to the employees and clients of the professional office. The remaining 22 spaces will be used for Cedar Square employee parking. The aisle width is 25 feet throughout the project. Curb blocks will be provided to prevent overhang where appropriate.
- One small sign will be installed to designate the office building. The sign will meet all City Sign Code requirements.

Page 2 Bob Goldin, City Planner July 21, 1982

- 5. The project is designed in a manner whereby fill encroachment into the dedicated alley will not be necessitated.
- 6. All office remodeling plans will meet the Building Department and Fire Department standards.
- 7. The Petitioner is currently discussing the proposed project with the surrounding property owners. Hopefully, no objections will be voiced at the scheduled public hearing.
- If you have any questions, please call me.

Sincerely,

BECK, SHRUM AND ASSOCIATES, INC.

Daryl K. Shrum, Principal

DKS/pn

File: Correspondence out H12.04

## REVIEW SHEET SUNMARY

		- PHASE - ACRES Petitioner: Dr. Ray Painter/PDC Investment reet). A request for a final plat and plan on approximately
		me. a. Consideration of final plat. b. Consideration
of final pla		inc. a. consideration of final plat. D. consideration
		ood Drive
		lės Inc.
DATE REC.	AGENCY	<u>COMMENTS</u>
10/7/82	Trans. Eng.	No comments.
10/8/82	City Fire	The fire department has approved this development since the building exists with only small increase in size. Due to new remodeling the fire hazards will be reduced with new and better construction. We have approved access as shown. Sept. 24, 1982, your agent Daryl Shrum, Ch. Mantlo, and I met, concerning provision of additional fire hydrants and water line up-grade for Cedar Square. It was agreed by all present, that additio al fire protection would be desirable, but due to the fac that all city lines are on the south side of Patterson and Ute Water lines in 7th Street are not adequate size for fire protection, with the remodeling of the existin residence to office space. It was also agreed, that any further development at this location, then additional fir protection would be required and that all those concerned would share in cost of providing adequate fire protection lines and hydrants.
10/8/82	City Utilities	Sanitary sewer service lines are not allowed to tap into manholes. The new public sanitary sewer construction plans must be approved by the City Engineer prior to construction.
10/12/82	City Engineer	All comments made by me at rezone have been very adequately addressed.
10/14/82	Planning Staff Comments	<ul> <li>Previous concerns about alley access and improvements seem to have been addressed. The impact statement addresses the issues concerning this proposal. The additional parking should do much to help the present congestion in the Cedar Square lot. Some details of the proposal still need to be clarified.</li> <li>1. The narrative addresses an agreement with the fire department on fire protection. The "Agreement" however is not signed and therefore the problem cannot be considered resolved. Need a signed agreement prior to hearing.</li> <li>2. Need improvements commitment on 7th St.</li> <li>3. Need a land use breakdown on the development plan i.e. % in parking, building, open space.</li> <li>4. Parking spaces should be provided with bumper blocks or curbing around parking area.</li> <li>5. No handicapped parking spaces shown.</li> <li>6. No lighting plan shown.</li> <li>7. Inadequate information on new landscaping. Need botanical names and planting sizes.</li> </ul>
10/14/82	City Parks	None-appears satisfactory

nmmon Location     submitted     Introduction     Submitted   <	res <sup>(</sup> _ <i>,719</i>					ห		n	A	t,	Ь	la	n					Zo	ne			PC	46 8			
Immon Location	nsity									- /	١							та 29	1 <b>X</b> 145 -	Paj 0 l	5	-00 >T	Nun	nbe ○\	er	
Immon Location	tivity <u>PPC</u>	_Si	ibd	lus	lor	2	F	u	ng	ĵ J	Ħ,	2	-	F	na	l	F	la.	18	P	les.					
Image: Mark to the first of MCLOR         Image: MCLOR         Image: Mark to the first of MCLOR <thimage: first="" mark="" mclor<="" of="" th="" the="" to=""> <thimage:< td=""><td></td><td></td><td></td><td></td><td></td><td></td><td></td><td></td><td></td><td></td><td> L</td><td></td><td></td><td></td><td></td><td></td><td></td><td></td><td></td><td></td><td></td><td></td><td></td><td></td><td></td><td></td></thimage:<></thimage:>											L															
BY GENCES       A B C D E F C H A X A X H H D P C A X T O V V OO 2 M O C D E H F C         Balanchi Date.       Image D C D E F C H A X A X H H D P C A X T O V V OO 2 M O C D E D F C         Balanchi Date.       Image D C D E F C H A X A X H H D P C A X T O V V OO 2 M O C D E D F C         Balanchi Date.       Image D C D E F C H A X A X H H D P C A X T O V V OO 2 M O C D E D F C         Balanchi Date.       Image D C D E F C H A X A X H H D P C A X T O V V OO 2 M O C D C D F C         Balanchi Date.       Image D C D E F C H A X A X H H D P C A X T O V V OO 2 M O C D F C O F         Balanchi Date.       Image D C D E F C H A X A X H H D P C A X T O V V OO 2 M O C D F O F         Balanchi Date.       Image D C D E F C H A X A X H H D P C A X T O V V OO 2 M O C D F         Balanchi Date.       Image D C D E D C F O C D C D C D C D C D C D F         Balanchi Date.       Image D C D C D C D C D C D C D C D C D C D	mmon Location _		-61	25	2	6	<u>/z_</u>		d	<u>.</u>														÷		
BY GENCES       A B C D E F C H A X A X H H D P C A X T O V V OO 2 M O C D E H F C         Balanchi Date.       Image D C D E F C H A X A X H H D P C A X T O V V OO 2 M O C D E D F C         Balanchi Date.       Image D C D E F C H A X A X H H D P C A X T O V V OO 2 M O C D E D F C         Balanchi Date.       Image D C D E F C H A X A X H H D P C A X T O V V OO 2 M O C D E D F C         Balanchi Date.       Image D C D E F C H A X A X H H D P C A X T O V V OO 2 M O C D C D F C         Balanchi Date.       Image D C D E F C H A X A X H H D P C A X T O V V OO 2 M O C D F C O F         Balanchi Date.       Image D C D E F C H A X A X H H D P C A X T O V V OO 2 M O C D F O F         Balanchi Date.       Image D C D E F C H A X A X H H D P C A X T O V V OO 2 M O C D F         Balanchi Date.       Image D C D E D C F O C D C D C D C D C D C D F         Balanchi Date.       Image D C D C D C D C D C D C D C D C D C D	In la la									T.	g.	7									do	st.	1	nea	er of	
BY GENCES       A B C D E F C H A X A X H H D P C A X T O V V OO 2 M O C D E H F C         Balanchi Date.       Image D C D E F C H A X A X H H D P C A X T O V V OO 2 M O C D E D F C         Balanchi Date.       Image D C D E F C H A X A X H H D P C A X T O V V OO 2 M O C D E D F C         Balanchi Date.       Image D C D E F C H A X A X H H D P C A X T O V V OO 2 M O C D E D F C         Balanchi Date.       Image D C D E F C H A X A X H H D P C A X T O V V OO 2 M O C D C D F C         Balanchi Date.       Image D C D E F C H A X A X H H D P C A X T O V V OO 2 M O C D F C O F         Balanchi Date.       Image D C D E F C H A X A X H H D P C A X T O V V OO 2 M O C D F O F         Balanchi Date.       Image D C D E F C H A X A X H H D P C A X T O V V OO 2 M O C D F         Balanchi Date.       Image D C D E D C F O C D C D C D C D C D C D F         Balanchi Date.       Image D C D C D C D C D C D C D C D C D C D	submitted UH	Return		Date //	1/K	R	2,		U	141	$\mathcal{O}_{\mathcal{O}}$		MCC	Inf	orma	- Da tion	sent	oste	d	<u></u> 0	( 21	vesc	4	101	12AI	СШЭ
GenCless				, co. c						- ~				0	PC											
anoment best:	eview Igencies —	A 8	· · · · ·	-				-	-		-	-				-		_	$\odot$	z N		) ((				GG
	velopment Dept.			_			-		_	_	-	-		_	2	•	•	•		_	•			•	•	•
	inty Health		-+++-		++	_				_				-				+-	Η			+-				
Date / Explore/       Date / Explore/       Date / Explore/       Date / Explore/         VY Deplore/       VY Deplore/       Date / Explore/       Date / Explore/       Date / Explore/         VY Deplore/       VY Deplore/       Date / Explore/       Date / Explore/       Date / Explore/       Date / Explore/         VY Deplore/       VY Deplore/       Date / Explore/         VY Deplore/       Date / Explore/       Date / Explore	inty Surveyor						1		1	1	1. A.									1			1			
12 Politik         1	unty Parks/Recreation unty Engineer							200	•		•		•	•	F	$\left  \right $	+-	+		-	-			-		
Initialize         2 sets         0	ansportation Engineer			-	-++	-		in.			•			_	1			1					1			
x Parson Part of the second se	ty Engineer	-			_		+		_	_	_							+	$\left  \cdot \right $		+		a siy	1	-	
Imp: Serviri       Imp: Serviri         0. Open of Exercise       Imp: Servirie         0. Open of Exercise	ty Parks/Recreation					$\pm$	Ē	<u></u>	Ť	Ť	f		Ē	1	•	Ħ	1	1			T	1			1.1	$\square$
Social Animistration       Image: Social Animistration         J. Bott of Energy       Image: Social Animistration         J. Bott of Energy       Image: Social Animistration         J. Bott of Energy       Image: Social Animistration         Image: Social Animistration       Image: Social Animistration         If Constrained Animistration <td< td=""><td>ty Police Dept.</td><td></td><td>-+</td><td></td><td>-+-+</td><td>T</td><td></td><td><math>\square</math></td><td>T</td><td>T</td><td>F</td><td>T</td><td></td><td>T</td><td></td><td>ЦŢ</td><td>Ţ</td><td>T</td><td>П</td><td>_</td><td>T</td><td>T</td><td><math>\mathbf{F}</math></td><td>F</td><td></td><td></td></td<>	ty Police Dept.		-+		-+-+	T		$\square$	T	T	F	T		T		ЦŢ	Ţ	T	П	_	T	T	$\mathbf{F}$	F		
Dechanics Planing U. Det. of Energy U. Det. ef Energy U. Det. effecting U. Det. effe	ounty Sheriff oodplain Administration		-+		-++	-		$\vdash$	•	+	ŧ	╉	┝╉	+	+	+	-+-		+	-+	+	-		$\vdash$	╂	┼╌┨
re Chy in the submetal interview in the submetal interview in the submetal interview i	mprehensive Planning	-+-+			-+-+	-			1	1	Ţ					Гļ	1	1		1	T	-		F		
Traction GU  Trac	re City		-++			+		┝┼	+		-		•	-		┝┥	+			+	S	য়াহা	<b>F</b>			┼╌┨
Creating and a submutal     Creating     Creating and a submutal     Creating     Creating and a submutal     Creating	rigation GV	•				1	L		-+-		-	ا معد ا		_	<u> </u>	T1	1	1	Ħ		1	1	丁	Ē		
Arral Power       0 <td< td=""><td></td><td>++</td><td></td><td></td><td></td><td></td><td>+</td><td><math>\left  \cdot \right </math></td><td>_</td><td>-</td><td></td><td>-</td><td><math>\left  \cdot \right </math></td><td>-</td><td>1-</td><td><math>\left  \cdot \right </math></td><td>+</td><td>+-</td><td>+</td><td>+</td><td>+</td><td>+</td><td><u>- 1 / 1 - 1 - 1 - 1 - 1 - 1 - 1 - 1 - 1 </u></td><td>+</td><td>-</td><td>┼╌┨</td></td<>		++					+	$\left  \cdot \right $	_	-		-	$\left  \cdot \right $	-	1-	$\left  \cdot \right $	+	+-	+	+	+	+	<u>- 1 / 1 - 1 - 1 - 1 - 1 - 1 - 1 - 1 - 1 </u>	+	-	┼╌┨
Autor Total     Autor Tot	wer			• •			1		1	•			E1	1	t	Ħ	1	1		1	1	1		1-	1.	
bil c Service (2 sets) il conservation il conservation et lister (2 sets) et liste		~~ <del>~ }</del>			_	+-		$\vdash$			+	4.			-	+		+-	1.50		+-	+		4	+	+
All A A A A A A A A A A A A A A A A A A	ublic Service (2 sets)			• •	-++		L			•	t						1					1		•	1	
are Realing Reprint         are Reprint         breaker Reprint         breaker Reprint         breaker Reprint         breaker Reprint         breaker Reprint         breaker Reprint <td< td=""><td>ail Conservation</td><td>-+-+</td><td></td><td></td><td>-+-+</td><td>_</td><td>-</td><td>   </td><td></td><td>_</td><td>-</td><td>-</td><td></td><td></td><td>-</td><td>┞</td><td></td><td>+</td><td>1.32</td><td></td><td>-</td><td></td><td>1.2</td><td>4_</td><td><u> </u></td><td></td></td<>	ail Conservation	-+-+			-+-+	_	-			_	-	-			-	┞		+	1.32		-		1.2	4_	<u> </u>	
anserica lier & Power Resources lier & Resourc	ate Geological				-						-	1		-				1	-	- 31	.e., ·				į,	$\Box$
ier & Power Resources       ier       ie	tate Health Dept.						4		•	+	+	-		-	-		1		-		-	-	+	Į.	-	
	iter & Power Resources	-+-+					1-			•	+	+		+				1			+				1-	
Image: Space Dedication (acreage)     Pair full of submutal       Open Space Dedication (acreage)	ick, Mesa, Collbran, Palisade uita, DeBeque, G.J., Mesa Cr	ty. 🔹		• •	•		i i i Nationality	2.24	-						Ş					2		: <u>-</u>		ся. 132	5	
CIC II A AND AND AND AND AND AND AND AND AND A	THER:	•		• •	•		1. A			•	-				-		_								<b>_</b>	
CITY Per Space Dedication (acreage)	CIC. 17	0				-	-	$\left\{ \right\}$	-		+	+	$\left  \cdot \right $			╉╌┤	+	+			+		+			
GIRC       IO/20/4/2       Appr. On. C.A.         GIRC       3/20/84       DEC. EXTENSION TO PAPEIL IST 1985         GUC       41/8/84       Appr										Ť														Ľ	-	
GIRC       IO/20/4/2       Appr. On. C.A.         GIRC       3/20/84       DEC. EXTENSION TO PAPEIL IST 1985         GUC       41/8/84       Appr	totals	21	0,1	g(a)	16		ł					X	$\chi_{j}^{2}$	X	1.5								1,9	19		2
Que <u>41864</u> <u>Appr</u> <u>1</u> <u>1</u> <u>1</u> <u>1</u> <u>1</u> <u>1</u> <u>1</u> <u>1</u> <u>1</u> <u>1</u> <u>1</u>	10 111							ter d		,			<u>   </u>													
Que <u>41864</u> <u>Appr</u> <u>1</u> <u>1</u> <u>1</u> <u>1</u> <u>1</u> <u>1</u> <u>1</u> <u>1</u> <u>1</u> <u>1</u> <u>1</u>	ÖGTCE 10/	26/30	2	A	Mo		Ì	0		G	1	Ņ		C			A	-	5	)						-
Que <u>41864</u> <u>Appr</u> <u>1</u> <u>1</u> <u>1</u> <u>1</u> <u>1</u> <u>1</u> <u>1</u> <u>1</u> <u>1</u> <u>1</u> <u>1</u>	Fuc A _ ill	tils	2		LL,	٦r.	Ţ	0	٨.		C	ιÅ	Ł.												:	-
Que <u>41864</u> <u>Appr</u> <u>1</u> <u>1</u> <u>1</u> <u>1</u> <u>1</u> <u>1</u> <u>1</u> <u>1</u> <u>1</u> <u>1</u> <u>1</u>	GJPC 31	2018	34	QE		ex	TF	ŝ	510	$\sim$	、 、	Ŕ	2	P	-01	s, /		51		199	85	>				-
GJPC <u>4/30/85</u> <u>rec. 1 year extension</u>	ac 4	1818	34	A				-	L				5		-				-	1						-
Deter Recorded         Open Space Dedication (acreage)	GJPC 4/30	185	- C	re	<i>c</i> .	Lu		~	0-	cte	~ <	in	~													-
Quen Space Deducation (acreage) 5% 0. 5, Fee Required 5 Date Receipt # Recording Fee Reguired 5 Date Recorded		<u> </u>				-0	<u>,                                    </u>	•	~																	-
Quen Space Deducation (acreage) 5% 0. 5, Fee Required 5 Date Receipt # Recording Fee Reguired 5 Date Recorded										_										_						-
Quen Space Deducation (acreage) 5% 0. 5, Fee Required 5 Date Receipt # Recording Fee Reguired 5 Date Recorded		<u> </u>	-									•		··				·				· .				-
Quen Space Deducation (acreage) 5% 0. 5, Fee Required 5 Date Receipt # Recording Fee Reguired 5 Date Recorded													_													-
Open Space Dedication (acreage) 5% 0. S, Fee Required \$ Paid Receipt # Recording Fee Required \$ Date Recorded The Recording Tee Required \$ Date Recorded	3			·····																· 				· <u> </u>		-
Open Space Dedication (acreage) 5% 0. S, Fee Required \$ Paid Receipt # Recording Fee Required \$ Date Recorded The Recording Tee Required \$ Date Recorded	F						•																			-
Open Space Dedication (acreage) 5% O. S. Fee Required \$ Paid Receipt # Recording Fee Required \$ Date Recorded Date Recorded	U)	<u>.</u>			pac	۰.	- 1	t	ull	<u> </u>	91		Su	hw	u to	4				·						-
Ciku Recording Fee Required \$ Paid (Date) Date Recorded		~				1	ret	er		81	- 8	30	đ	1-50	»)						_	· · · · · · · · · · · · · · · · · · ·		~		_
Cilly Recording Fee Required \$ Paid (Date) Date Recorded	Com far	Deducati	on /	rea 1			_				• •	c	Far	B	ر در در د	e				p,:	4 0					
County County Development				-					Pai									D		-		pt	•			-
Develooment						_	_						_	_			oluti	on M	aile	J	_					<b></b>
			alt			÷				•																

v

÷

۰.

res <u>.778</u> its <u></u> nsity																							E-8			
tivity <u>Rezon</u>	RSF	8	ī 3 4	5	_# P	B	31	-{	BIE	D ac	v	<u>^ .</u>	Sc	u	a	<u>Ce</u>		Ŧ	re	fe	122	on	al	Ŧ	56	9
ase mmon Location																										<u>l</u> .
																									A	
e Submitted . 6 2987	Z	Dat	e Mai	$\frac{1}{7}$	our 101	R	7	7/2		82		MC		for		Dat	e Pos ent	sted	-	7/14	26	2	- 10		ill.	<u>2</u> _
Adjacent Property Owners Noti	fied of MCTO	:/GJPC							, C	Date .	Adja	acen	t Pr	ope	rty	Owne	rs No	oti		of M			<u>, <u>,</u> <u>,</u> <u>,</u> <u>,</u></u>			
igencies	A B C	DE	FO	а н Т	.1	J	x	LH	N		P	Q Q	R	s F	T U	) v T	W	V.	) Y - ;		Ť		/ DD	EE	FF	66
velopment Dept. unty Road									+					f	1		-			•	t	•	1			$\vdash$
unty Health unty Surveyor		e. er	$\left  \right $	+	$\left  \right $		+		╀	gin.	$\vdash$	$\ $		-	21 1	+	+		iner Starte e		;–	6	• •	–		┝
unty Parks/Recreation				1					+	-		П								0		•	14.28	F	-	F
ansportation Engineer		e ****			¥8.	- 	1919an	-						-	35 h.	8 F.					<u>t</u>	j				E
ty Engineer Zsets ty Utilities		toli. Valisa			H		æl S		+			$\mathbb{H}$	-	1		+	-		H		10	12	100	1-	+	+
ty Parks/Recreation		X	Þ				97. 4.				i?	Щ		1	1	1			$\Box$		-		Ţ	1	1	T
ty Police Dept.		- 12	╂┼	+-	+	Η	+	+	╀	12	┝	$\mathbb{H}$	-	╉	4	+			H					╋	+	╀
oodplain Administration			1	1		ù.		1	-	-				1	1	1	1					•		L		1
mprehensive Planning J. Dept. of Energy		-	╉╌┼	╈			+	+	╉		┢─	╢	+	-		+	┢	┢	142		<u>}</u>		t	-		┢
re <u>C(fy</u>	000				F	Р., . 	1. CP	1	1			Ц			1	33	18 <u>8</u> .	-	П		يتعنيهم			1. 11.	Į-	F
ainage				Ē					8		×	Ħ		2						- C			1	t		上
ter (Ute, Clifton)	000				$\left  \right $	inite Na	ide State	+		+-	1.27	H		+	-	+		╀╴	┝┤			+	- <del>.</del>	+	+	╞
V. Rural Power								ŀ		*** ****	Í.	Ħ							I			•		t	1	t
untain Bell blic Service (2 sets)			+	+	<u> -</u>			-	+	- 13 20	╞	$\mathbf{H}$		-F	-	+-	+-	╀─				•	$\frac{1}{1}$			╀
il Conservation ate Highway Dept.		- 1		-	-	2.5			1	فبن		Į.		1	8-1 1	-	-								-	╞
ate Geological				1							t			1	1	$\pm$		1	⊟			Ō				$\pm$
ate Health Dept	000	5 1 5 1			-		<u>७०२</u> - व्यु		+	+	╞	1		+			+	•	╞┤			18	4			╀
ster ; Power Resources		46					n an Tariha				<b> </b>				*			T	П		平	1	$\mathbf{I}$		1	Ŧ
ack, Mesa, Collbran, Palisade, ruita, DeBeque, G.J., Mesa Cnty FMER:		-02	14			<u>i</u> 2 2	×.	2		<u>vě</u>	-	1			1			4	┞┦		40	ţ		-	1-	1-
GIPC (12) -	00								+			1			1				Ħ		t	0				t
<u> </u>	8		+									-			-		ŀ				<u>}</u>	1		1	-	+
totals	322										X	5	K			1		1	1	Ne		34		2		
<u>8</u> —— Ш —— (	1		<u>т</u>										h				~		<u> </u>	1		<u></u>				-
BELLE 7/2-	482 (	-/1 >	Ħ	0	<u>27</u> e	2- 70 <sup>3</sup>	inpi	many	len in	Ne					20		eli Eli	21	20		SU	<u>بل</u>	đ	12	2	
A M RIA	47.	Ā	-001	<u>к (</u> ) . ()	-N	sk	ip M	etha	m	1 DI	Q	CA.	P	<u> 7</u> 21	<u>e</u> a	τ¥	P	[1]]]	NAL T							-
	<u> </u>	<u> </u>	44-		17-		-			••••••															<u> </u>	-
· · ·																										-
								·····																		-
······································																										-
· ···	·······			·																						-
																										-
<u>۲</u>																					•				·	-
ທ	all poor	1_	int	Ful	JU)		S	ub	,iv~	utt	ą	I				Ro	fe	.6	#2	21	- 8	0				-
······································		`														\										_
Open Space De	ication (*	read	2)					•		58.0	s.	Fee	Ren	<u>u</u> 1	ad 1	s				Paid	Ren	eir+				
City Recording Fee										Date)						_		Da	ite P	ecord			·			-
Countu			4											Dat	te R	esol	utica	n Ma	iled							-
<b>County</b> Developm Departm	nent			_	_				_	~		-		_			_						_	_	_	_
									•					1	• 1	× /	· •	<i>•</i> •		s /	~ /	/	~ ~ /	<b>-</b>		





RECLIVED MESA COUNTY DEVELOPMENT DEPARTMENT

6CT 2 0 1932

2721 North Twelfth, Suite 28 Grand Junction, Colorado 81501 (303) 243-1227

Thomas P Beck, P.E. Daryl K. Shrum, A.P.A.

October 21, 1982

Mr. Karl Metzner City Planning Director 559 White Avenue, Rm. 60 Grand Junction, Co. 81501

Dear Karl:

#### Subject: Response to Review Comments for PDC

The following narrative provides a synopsis of the results of our meeting on October 18, 1982.

#### City Fire

(1) The property owners have received the Fire Protection Agreement from the Fire Department and are in the process of reviewing the document. The agreement will be signed by the property owners prior to the scheduled City Council Public Hearing.

### City Utilities

(1) A drafting error was made which showed the service line tapping into the manhole. A revision to the final plan will be submitted prior to recording which reflects the necessary modification. A sewer plan and profile will be submitted to the City Engineer for review prior to constructing the proposed 45 foot public sewer line extension.

### Planning Staff

- (1) Fire addressed above.
- (2) An improvements commitment for Seventh Street will be submitted prior to requesting that the final plan and plat is recorded.
- (3) The land use breakdown is as follows:

Page 2 Mr. Karl Metzner October 21, 1982

Building	.0529 Ac/	6.71%
Open Space	.3569 Ac/	45.29%
Parking	.3060 Ac/	38.83%
Ingress/Egress		
Easement	.0032 Ac/	.41%
7th Street ROW	.0690 Ac/	8.76%
Total:	.788 AC	100%

- (4) Where appropriate, bumper blocks will be provided. Locations will be shown on final plan.
- (5) As discussed, a handicap space will be shown on the final plan.
- (6) As discussed, outdoor lighting has not been proposed for the project due to the objective of maintaining neighborhood compatibility. However, a low profile security light may be placed in proximity to the west entrance of the office building.
- (7) Plant Material

Size

Seagreen Junipers - Juniperus Chinensis saxitalis	5 gallon
English Ivy - Hedera Lelix	5 gallon
Austrian Pine - Pinus nigra	1.5 caliber
Rocky Mountain Pondqrosa Pine - Pinus pondqrosa	
scopulorum	1.5 caliber
Spreading Junipers - Juniperus lorizontalis	5 gallon

It appears that all of the review comments have been addressed. Please call me if you have any questions prior to the scheduled public hearing.

Thanks for your assistance.


Sincerely,

BECK, SHRUM AND ASSOCIATES, INC.

Dany /

Daryl K. Shrum, Principal

File: Correspondence Out





City of Grand Junction. Colorado 81501 250 North Fifth St.,

December 30, 1982

Daryl K. Shrum Beck-Shrum & Associates, Inc. 2721 North Twelfth St. Suite 28 Grand Junction, CO 81501

Dear Daryl:

Re: Alley West of Cedar Square at 7th St. and Patterson Rd.

As requested, I have reviewed the detailed construction plan for the above as submitted December 27, 1982, and have the following comments.

- 1. Tom should sign and stamp the plan.
- 2. Pavement calculations to justify the pavement section should be submitted.
- 3. The grades shown are acceptable but vertical curves should be provided at all grade breaks.
- 4. The pavement cross-slope limits should be shown. Our standards limit the cross-slope to a maximum of 5%. Can this be achieved if the existing pavement is matched as shown on the plan?
- 5. The concrete apron limits at Patterson Road should be shown. Will the existing apron have to be removed and replaced to accommodate the proposed 25 ft. wide pavement and the centerline vee drainage outletting to Patterson Road?
- 6. Will the paving limit shown result in a short reach of gravel between the north end of alley pavement and your client's parking lot? It seems to me it is important to provide continuity of paved surface for access to the site.
- 7. Apparently a dedication of 5 additional ft. of right-of-way is necessary. Contact Darrel Lowder to arrange for this.

#46-82

Daryl K. Shrum

When the above comments have been addressed, submit a revised plan for approval prior to construction.

<sup>•</sup> Thanks for your continued cooperation.

Very truly yours,

Ronald P. Rish, P.E. City Engineer

RPR/hm

cc - Bob Goldin ✓ John Kenney Darrel Lowder Jim Patterson File



City of Grand Junction. Colorado 81501 250 North Fifth St.,

January 18, 1983

Daryl K. Shrum Beck-Shrum & Associates, Inc. 2721 North 12th Street Suite 28 Grand Junction, CO 81501

Dear Daryl:

Re: Alley West of Cedar Square at 7th Street and Patterson Road

As requested, I have reviewed the revised detailed construction plan for the above as submitted January 17, 1983. Consider the plan approved by this office for construction.

Upon completion of construction, please notify this office to arrange for a final inspection of the completed facilities prior to their being put into service. As is standard policy, City-acceptance of any facilities depends on:

- a. Design in accordance with our requirements
- b. Construction in accordance with City-approved design
- c. Submission of documented construction test results
- d. Submission of mylar-type as-built drawings for the public records
- e. Final inspection of completed improvements. (You are expected to inspect during construction and to secure test results.)
- f. Recording of the required dedication of 5 ft. of additional rightof-way.

Thanks for your continued cooperation.

Very truly yours,

Ronald P. Rish, P.E. City Engineer

RPR/hm

cc - Bob Goldin John Kenney Darrel Lowder Jim Patterson File



# · ENGINEERS · PLANNERS ·

Pufferbelly East 215 Pitkin, Suite 203 Grand Junction, Colorado 81501 (303) 243-1227

Thomas P. Beck, P.E. Daryl K. Shrum, A.P.A.

September 14, 1983

Mr. Bob Goldin City Planner 559 White Avenue, Room 60 Grand Junction, Colorado 81501

Dear Bob:



Subject: P.D.C. - Request for Time Extension

The owners of the PDC Subdivision, Filing Two will not be able to undertake the site improvements this fall. As a result of the changing local economy, the owners would like the City to consider extending the project time frame until Fall of 1984.

Please call me if there are any questions.

Sincerely, BECK, SHRUM AND ASSOCIATES, INC.

Daryl K. Shrum, P.E. Principal . A

cc: Mr. Sam Haupt



grand junction-mesa county 559 white ave. rm. 60 grand jct., colo. 81501 (303) 244-1628

February 13, 1984

T0: All Owners/Petitioners

FROM: Grand Junction Planning Commission Grand Junction Planning Department

RE: Enforcement of Development Schedules

Enforcement of development schedules of previously approved projects is an on-going concern for the City of Grand Junction. The City Planning Commission will be having their annual Extension/Reversion public hearing on Tuesday, March 20, 1984 at 7:00 p.m. in the City/County Auditorium, 520 Rood Avenue, Grand Junction, Colorado. You or your representative must be present.

By using the timeframes expected for development, the City is able to anticipate the needs for public services and improvements to provide service for these projects and surrounding areas. The City can also schedule those capital improvements required to be completed in conjunction with the project development itself.

The hearing will not be a re-review of the project for technical issues. It will be a discussion of anticipated timeframes for project buildout, and the likelihood of the project itself. Any project discussed without the Owner/Petitioner or representative present at the special hearing will be automatically recommended for reversion.

If an extension is requested by the Owner/Petitioner, the Grand Junction Planning Commission may grant an extension for one year. If the Owner/Petitioner requests a reversion, the Grand Junction Planning Commission will recommend reversion of that project and/or zone.

Enclosed is your project violation of the Grand Junction Zoning and Development Code. Also enclosed is the required submittal information for the Grand Junction Planning Commission to review.

We appreciate your continued cooperation in this process.

If you have any questions, please contact the City Planning Department at 244-1628.

Thank you.

BG/tt

Enclosures

This is to inform	you that your project File $# 46-82$	
Project Name	PDC Subdivision - Filing #2	
	219183	
ts:now in violatio	n of the Grand Junction Zoning and Development Code.	
It violates the de	velopment schedule process as indicated below:	
_ Šec. 7-5-7 (Prel. & Final Plan)	Enforcement of the Development Schedule and Procedures for Reversion. If the owner or owners of property in the PD have failed to meet a mutually-approved development schedule, failed to submit a preliminary or final plan within the agreed-upon period of time, or failed to obtain an extension, the Planning Commission may initiate action to withdraw approval of the Planned Development. This action shall consist of a formal recommendation for reversion to the prior zone, to be deliberated at a public meeting for which the property was signed and abutting property owners notified. This public meeting shall not be an advertised public hearing. The Commission's recommendation shall then be forwarded to the Governing Body. After holding an advertised	

the development schedule or withdraw the Planned Zone designation; in which case the land will revert to its previous zoning. The Grand Junction Planning Commission is requiring the following information to be provided to this department a minimum of ten (10) days prior to the Special Public Hearing on March 20 1984.\*

public hearing, the Governing Body may extend the limits of

Eight (8) copies of:

- a) Location, current property owner, and representative if applicable.
- b) Brief discussion of current status of the approved project. This should include the feasibility, likelihood of buildout, or anticipated changes to the approved plan.
- c) Development schedule anticipated for completion of next phase or buildout:
- d) Any work completed to date on the project to fulfill the next development process requirements. (i.e. if final approval, when is plat to be recorded, or if preliminary approval, when is final plan to be submitted?)
- e) Extension requested (one year maximum).

\* Any packets not received or received after this date may result in automatic reversion.



· ENGINEERS · PLANNERS ·

Pufferbelly East 215 Pitkin, Suite 203 Grand Junction, Colorado 81501 (303) 243-1227

Thomas P. Beck, P.E. Daryl K. Shrum, A.P.A.

### PROGRESS REPORT PDC SUBDIVISION - FILING NUMBER 2

- A. 1. Location: North of the Cedar Square Shopping Complex (605 26 1/2 Road)
  - 2. <u>Current Property Owners:</u> M. Ray Painter Denis R. Campbell Lester S. Duncan
  - 3. <u>Representatives:</u> Sam T. Haupt and Beck, Shrum and Associates, Inc.
- B. Final Plat was recorded on February 9, 1983, including Improvements Agreement, Improvements Guarantee, Deed for Alley Dedication and Power of Attorney for North Seventh Street.

The Final Plan and Plat will not be modified.

- C. The recorded Improvements Agreement indicates that the improvements were to be undertaken in the fall of 1983. The local economy has created a short delay for the project owners. However, it is currently anticiapted that the improvements will be completed during the fall of 1984.
- D. All design work and Grand Junction review procedures have been completed.
- E. We would appreciate the City granting this project an eight month extension.

extended till April 1st, 1985

RECEIVED GRAND JUNCTION PLANNING DEPARTMENT

MAR 07 1984