
Table of Contents

Fi	le	1991-0075 Name: North Meadows Annexation - 29 ½ and F ½ Roads							
P r e s e n t	S c a n e d	A few items are denoted with an asterisk (*), which means they are to be scanned for permanent record on the ISY retrieval system. In some instances, items are found on the list but are not present in the scanned electronic development file because they are already scanned elsewhere on the system. These scanned documents are denoted with (**) and with be found on the ISYS query system in their designated categories. Documents specific to certain files, not found in the standard checklist materials, are listed at the bottom of the page. Remaining items, (not selected for scanning), will be listed and marked present. This index can serve as a quick guide for the contents of each file.							
X	X	Table of Contents							
		Review Sheet Summary							
X	X	Application form							
		Review Sheets							
	Receipts for fees paid for anything								
		*Submittal checklist							
		*General project report							
		Reduced copy of final plans or drawings							
x		Reduction of assessor's map.							
		Evidence of title, deeds, easements							
X	X	*Mailing list to adjacent property owners							
		Public notice cards							
		Record of certified mail							
X		Legal description							
		Appraisal of raw land							
		Reduction of any maps – final copy							
		*Final reports for drainage and soils (geotechnical reports)							
	Other bound or non-bound reports								
	Traffic studies								
		*Petitioner's response to comments							
		*Staff Reports							
		*Planning Commission staff report and exhibits							
	*City Council staff report and exhibits								
	*Summary sheet of final conditions								
		DOCUMENT DESCRIPTION:							
X		Ordinance - (blank) - Zoning Certain Lands annexed to the City Located at F ¹ / ₂ and 29 Road							
X	X	City Council Agenda - 11/18/92 - **							
X	X	Petition for Annexation							
X		Notice of Public Hearing - 11/3/92							
X		Annexation Form Letter from Karl Metzner							
X	X	North Meadows Annexation Map - Historical GIS Maps - **							
X		Annexation Checklist							
X		Location Map							
X		Computer Files Indexing Information Sheet							
X	X	City Council Minutes - 1/8/92, 2/19/92 - **							
X	X	Ordinance No. 2564,							
X	X	Correspondence - **							
X		Legal Ad - 10/27/92							
X	X	Planning Commission Minutes - 11/3/92, 11/18/92, 12/2/92 - **							



DEVELOPMENT PLICATION Community Development Department 250 North 5th Street Grand Junction, CO 81501 (303) 244-1430



We, the undersigned, being the owners of property situated in Mesa County, State of Colorado, as described herein do hereby petition this:

PETITION	PHASE	SIZE	LOCATION	ZONE	LAND USE
[] Subdivision Plat/Plan	[] Minor [] Major [] Resub				
[] Rezone				From: To:	
[] Planned Development	[] ODP [] Prelim [] Final				
[] Conditional Use					
X Zone of Annex		4.362	S.E. 09 29 5 F1/2 roads	rsf - 4	SiNGLE FAMILY residential
[] Text Amendment					
[] Special Use			}		
[] Vacation					[] Right-of-Way [] Easement
[] PROPERTY OWN	IER	[] DEVELOPER		[] REPRESENTATIVE	
N/H Name		14/K	F	City of le	.J
Name		Name		Name	C.I.
Address		Address		Name 46.3 Name 450 N. 57 Address Canand Jet, Co City/State/Zip 244-1430 Business Phone No.	
City/State/Zip		City/State/Zip		City/State/Zip	Set, Co
				244-14	430
Business Phone No.		Business Phon	e No.	Business Phone No.	4 100
NOTE: Legal property ow	vner is owner of record	on date of subr	nittal.		araan ediligaalaa

We hereby acknowledge that we have familiarized ourselves with the rules and regulations with respect to the preparation of this submittal, that the foregoing information is true and complete to the best of our knowledge, and that we assume the responsibility to monitor the status of the application and the review comments. We recognize that we or our representative(s) must be present at all hearings. In the event that the petitioner is not represented the item will be dropped from the agenda, and an additional fee charged to cover rescheduling expenses before it can again be placed

on the agenda. gnature of Person Completing Application Date

2943-053-23-001 Robert C. Claeys RT 1 Box 69 Collbran, CO. 81624

2943-053-23-004 Jake Faverman 642 North Court Grand Junction, CO. 81504

2943-053-23-007 Edward Real 2905 North Court Grand Junction, CO. 81504

2943-053-23-010 William M. Hirt 2902 North Court Grand Junction, CO. 81504

2943-053-23-013 Duane E. Munroe 647 North Court Grand Junction, CO. 81504

2943-053-23-016 Gary A. Reichard 2901 F 1/2 Road Grand Junction, CO. 81504 2943-053-23-002 Jolie R. Lewis 646 North Court Grand Junction, CO. 81504

2943-053-23-005 Royal B. Williams 2911 North Court Grand Junction, CO. 81504

2943-053-23-008 Kenneth L. Johnson 2903 North Court Grand Junction, CO. 81504

2943-053-23-011 William G. Eads 2904 North Court Grand Junction, CO. 81504

2943-053-23-014 David B. Sherrill 2905 F 1/2 Road Grand Junction, CO. 81504 2943-053-23-003 Eldeen A. Fillmer 2340 S. Broadway Grand Junction, CO. 81503

2943-053-23-006 Royal B. Williams 2907 North Court Grand Junction, CO. 81504

2943-053-23-009 Paul G. Schritter 2901 North Court Grand Junction, CO. 81504

2943-053-23-012 Daniel J. Rosenthal 2906 North Court Grand Junction, CO. 81504

2943-053-23-015 -William F. Wooters 2903 F 1/2 Road Grand Junction, CO. 81504



PETITION FOR ANNEXATION

WE THE UNDERSIGNED do hereby petition the City Council of the City of Grand Junction, State of Colorado, to annex the following described property to the said City:

NORTH MEADOW ANNEX

Beginning at the SE Corner Section 6 TIS RIE, thence North to the NW Corner SW 1/4 Section 5 TIS RIE, thence East to the East Line extended of North Meadow Subdivision, thence South to the SE Corner said subdivision, thence west to southwesterly corner Lot 9 North Meadows Subdivision, thence North to a point 30 R. South of the North line of the SW 1/4 Section 5 TIS RIE, thence West to a point 1 R. East of the West line said section 5, thence South to the South line said section 5, thence West to the point of beginning.

As ground therefor, the petitioners respectfully state that annexation to the City of Grand Junction, Colorado is both necessary and desirable and that the said territory is eligible for annexation in that the provisions of the Municipal Annexation Act of 1965, Section 31-12-104 and 31-12-105 CRS 1973 have been met.

This petition is accompanied by four copies of a map or plat of the said territory, showing its boundary and its relation to established city limits lines, and said map is prepared upon a material suitable for filing.

Your petitioners further state that they are the owners of more than fifty percent of the area of such territory to be annexed, exclusive of streets, alleys and city owned lands, and they total more than fifty percent of the landowners within the territory; that the mailing address of each signer and the date of signature are set forth hereafter opposite the name of each signer, and that the legal description of the property owned by each signer of said petition is attached hereto.

WHEREFORE these petitioners pray that this petition be accepted and that the said annexation be approved and accepted by ordinance.

-

91

15

NAME	SIGNATURE	ADDRESS	DESCRIPTION OF PROPERTY Lot One North Meadows Sub.
Jolic Lewis	file Servis	10the North Court	Lot Two North Meadows Sub.
Eldeen A Fillmer	Eldeen a filme	644 N Court	Lot Three North Meadows Sub.
· · · · · · · · · · · · · · · · · · ·			Lot Four North Meadows Sub.
			Lot Five North Meadows Sub.
			Lot Six North Meadows Sub.
Edward A. Real	Ecliman Q. Ren	R2905 North CH	Lot Seven North Meadows Sub.
Kenneth Lohnsen	Sauth Softwalde	2903 North Ct.	Lot Eight North Meadows Sub.
KARLA SCHRITTER	Kala Sutt.	2901 NORTH CT.	Lot Nine North Meadows Sub.
Bibh HiRT	Bell Hut	2902-North Ct.	Lot Ten North Meadows Sub.
Digna E Esds William & Esds, 5x	Digna 2. Cada William & Lordon	2704 H. Court	Lot Eleven North Meadows Sub.
DANIEL J. ROSENTHAL	Alleam Stradings ONY rest	2906 NONTH (T.	Lot Twelve North Meadows Sub.
BUANE MUNROE DAVIN 43 SHERILL		647 NORTH CT	Lot Thirteen North Meadows Sub.
	1/2, y("3 Me will	2905 12 12 120	A Lot Fourteen North Meadows Sub.
Wm.F. Wooters	waterold. E.C.	2903-12 Road	Lot Fifteen North Meadows Sub.
Gary Alan Reichard	The Man Seiland	2901 FX Rd.	Lot Sixteen North Meadows Sub.
			#75 91

STATE OF COLORADO)) SS COUNTY OF M E S A)

AFFIDAVIT

 D_{ANIEC} J. ROSENTHAL, of lawful age, being first duly sworn, upon oath, deposes and says:

That he is the circulator of the foregoing petition; That each signature on the said petition is the signature of the person whose name it purports to be.

() ~ / 2az

Subscribed and sworn to before me this <u>20</u> day of <u>Movember</u>, 19<u>91</u>.

Witness my hand and official seal.

Theresa J. Martine, Notary Public

250 M. 5R St. Srand Jet CO 81501 Address

My Commission expires: June 13, 1995



c1

March 23, 1992

City of Grand Junction, Colorado 81501–2668 250 North Fifth Street

Mesa County Clerk and Recorder Mesa County Court House 6th and Rood Grand Junction, Colorado 81501

Gentlemen:

Re: Annexation - North Meadows

Enclosed herewith is certified copy of Ordinance No. 2564 and map for Annexation which annexes approximately 4.3 acres located southeast of 29 Road and F-1/2 Road.

Effective date of the annexation is April 5, 1992.

Sincerely,


neva D. Lockhart

Neva B. Lockhart, CMC City Clerk

NBL:tm

Enclosures

Annexation Clerk, Public Service Company cc: Michael Martin, U.S. West Communications (Denver) Larry Axtell, Colorado Department of Highways Jarrett Broughton, Grand Valley Rural Power Lines, Inc. Tom Worster, United Artists Cable TV County Assessor County Engineering Department County Planning Department County Road Department County Sheriff City Community Development City Engineering City Sales Tax City Sanitation City Streets City Traffic City Utilities City Parks & Recreation City Police Department City Fire Department Greater Grand Valley Communications Center





March 30, 1992

City of Grand Junction, Colorado 81501-2668 250 North Fifth Street

Duane E. Munroe 647 North Court Grand Junction, CO 81504

Dear Mr. Munroe:

On behalf of the people of Grand Junction I would like to welcome you to the City. The City is pleased to have residential areas such as North Meadows within its City limits. You will notice some changes in your services after the effective date of annexation on April 5, 1992.

Police protection will begin immediately after annexation and you will notice periodic patrols by City Police vehicles. From now on, if you need police protection you dial 911. For general information about the Police Department and its services call 244-3555. The Police Department coordinates several programs that may be of interest to you and your neighbors such as the Neighborhood Watch Program, school resource program, citizen volunteer program, and a Boy Scout Explorer post.

You will notice regular road maintenance and street sweeping. You may call 244-1429 if you have questions or comments about road maintenance.

You will now receive weekly trash collection, so you will need to discontinue your private trash contract. A representative of the City's Public Works Department will be contacting you within the next several weeks regarding the City's trash collection program. The City Sanitation Department's phone number is 244-1570.

You are now eligible for lower City Parks fees for passes at the Lincoln Park and Tiara Rado golf courses and at the Lincoln Park swimming pool. Please call 244-FUNN for more information on City Parks and our excellent recreational programs.

Fire protection will remain the same high quality it has been in the past. The City Fire Department will continue to respond to calls at North Meadows. In an emergency call 911. For general information about the Fire Department and its programs call 244-1400. Your domestic water service provider will remain Ute Water and your irrigation system will remain the same--maintained and operated by your homeowner's association.

Your zoning will remain similar to what it was in the County (R-2 zoning in the County; RSF-4 zoning in the City-both allow single family homes at approximately 3.5 dwelling units per acre). If you have questions about building or remodeling please consult our Community Development Department at 244-1430 for questions about zoning or the City County Building Department at 244-1651 for questions about the Building Code.

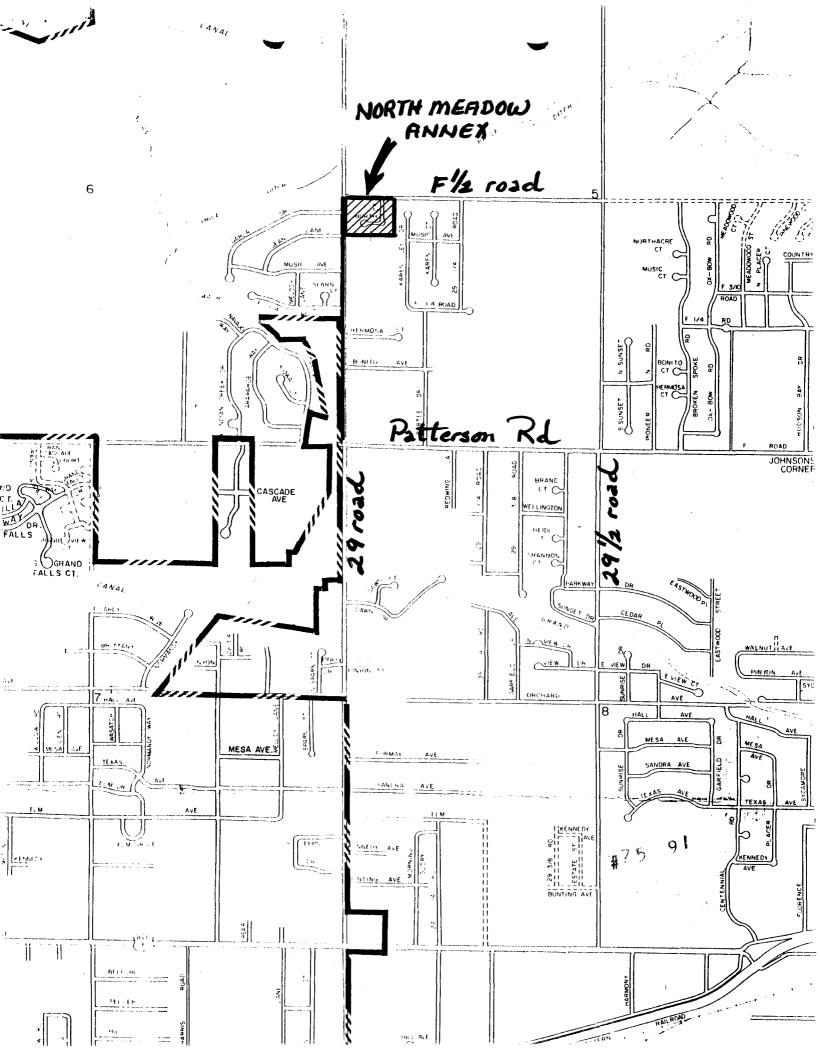
Now that you are a City resident you are eligible to vote in City elections, run for City office and be appointed to City boards and commissions. Your participation in Grand Junction's City government is encouraged.

In short, we welcome you to the City and look forward to providing you with high quality community services! The City Council and City Manager are also interested in hearing from you. You can reach us at City Hall (244-1501).

Sincerely,

Conner Shepherd Mayor

بر الم الم الم



ANNEXATION CHECKLIST

North Meadow ANNEXATION NAME

Date Completed

OCT 1991 Establish development file for proposed annexation. Copies of petitions, legal descriptions, notices, location maps, etc. should be kept in the file.

- OCT 1991 Calculate areas and # parcels annexable. Petitions must have signatures from owners of more than 50 % of the land AND more than 50 % of the owners of property.
- OCT 1991 Get legal descriptions & ownerships of all properties to be included in annexation.
- OCT 1991 Prepare and proof outer perimeter legal description of entire area of proposed annexation.
- $\frac{10}{100}$ $\frac{10}{20}$, 199/ Prepare and proof signature pages for petition.
- Nov. 10 Nov . 20, (991 Obtain applicable signatures (P.O.A.'s signed by city clerk.)
 - Nov. Jo, 1991 Complete certification page with notary.
 - $\frac{1000}{20,099}$ Original and 4 copies of petition delivered to city clerk. Include note with approx. acres and common location.
 - $\frac{DEc. / . / . ??}{24 \text{ hrs. of delivering petition to city clerk }}$ (within 24 hrs. of delivering petition to city clerk)
 - <u>Nou. 12, 199</u>/Set up date, time, place for neighborhood meeting (if needed) and mail notice to owners within annexation area. (meeting should be prior to council accepting petition if possible. Meeting should always be prior to council hearing date.

JAN 8, 1992 Petition accepted by council.

 $\sqrt{AN} \frac{29}{198}$ Send notice of council hearing date to owners in annexation area. (not more than one week after date of hearing is set)

Prepare impact statement (annexations over 10 acres) and forward to county commissioners at least 25 days prior to the hearing. Send copy of annexation plat(s) to county planning.

 $\frac{2/19/92}{2}$ Council Public Hearing (hearing cannot be less than 4 weeks after accepting petition.)

Council 2nd reading (usually next scheduled council meeting after hearing)

92 Effective Date

Initiate Zone of annexation process. (within 90 days of effective date of annexation)

Q 1