# **Table of Contents**

Fil	le _	Name: <u>Eagletree Tours - Tour Information Booth - SUP - 759 Horizon Drive</u>								
P r e s e n t	S c a n n e d	A few items are denoted with an asterisk (*), which means they are to be scanned for permanent record on the ISYS retrieval system. In some instances, items are found on the list but are not present in the scanned electronic development file because they are already scanned elsewhere on the system. These scanned documents are denoted with (**) and will be found on the ISYS query system in their designated categories.  Documents specific to certain files, not found in the standard checklist materials, are listed at the bottom of the page. Remaining items, (not selected for scanning), will be listed and marked present. This index can serve as a quick guide for the contents of each file.								
X	X	Table of Contents								
		*Review Sheet Summary								
X	X	*Application form								
X		Review Sheets								
		Receipts for fees paid for anything								
		*Submittal checklist								
X	X	*General project report								
		Reduced copy of final plans or drawings								
X		Reduction of assessor's map.								
		Evidence of title, deeds, easements								
X	X	*Mailing list to adjacent property owners								
		Public notice cards								
		Record of certified mail								
		Legal description								
		Appraisal of raw land								
		Reduction of any maps – final copy								
		*Final reports for drainage and soils (geotechnical reports)								
		Other bound or non-bound reports								
		Traffic studies								
X	X	*Review Comments								
X	X	*Petitioner's response to comments								
		*Staff Reports								
$\vdash$		*Planning Commission staff report and exhibits								
	*City Council staff report and exhibits  *Summary sheet of final conditions									
	*Summary sheet of final conditions  DOCUMENT DESCRIPTION:									
		DOCUMENT DESCRIPTION:								
X	X	Action Sheet - Approved - 4/14/93								
X	X	Additional Parking Spaces Diagram								
X		Commercial Lease								
X	X	Driveway Diagram								
	_									
	$\dashv$									
	4									
	$\dashv$									
	-									
$\dashv$	$\dashv$									
$\dashv$	-									





We, the undersigned, being the owners of property situated in Mesa County, State of Colorado, as described herein do hereby petition this:

Plat/Plan  [] [] [] Rezone  [] Planned Development  [] [] [] [] Conditional Use  [] Zone of Annex  [] Text Amendment  M Special Use  [] Vacation  M PROPERTY OWNER  MICHAEL  Name  S 3 8 TEUER  Address  G RANG JUNC  City/State/Zip  24 1- 4797	Minor Major Resub ODP Prelim Final	M DI	759 Horizon Dr	From: To:	Seasonal T-shirt sal and Tour Info [] Right-of-Way [] Easement
[] Planned [] [] Development [] [] [] [] [] [] [] [] [] [] [] [] []	Prelim	M DI	759 Horizon Dr		[] Right-of-Way
Development [] [] [] Conditional Use [] Zone of Annex [] Text Amendment  M Special Use [] Vacation  M PROPERTY OWNER  MICHAEL  Name  538 TELLER  Address  GRAND JUNC  Dity/State/Zip  241-4797	Prelim	ום אַל	759 HorizonDr	H:O.	[] Right-of-Way
[] Zone of Annex [] Text Amendment  X Special Use [] Vacation  X PROPERTY OWNER  MICHAEL O Name  S 3 8 TELLER Address  G RAND JUNC  City/State/Zip  24 1 - 479 7		ום אַל	759 Horizon Dr	H:O.	[] Right-of-Way
[] Text Amendment    Special Use   Vacation   PROPERTY OWNER   MICHAEL O   Name   S 3 8 TELLER   Address   GRAND JUNC   City/State/Zip   241-4797		ום אַ	759 HorizonDr	H.O.	[] Right-of-Way
Special Use  [] Vacation  [] PROPERTY OWNER  MICHAEL  Name  538 TELLER  Address  GRAND JUNC  Dity/State/Zip  241-4797		ום אַ	759 Horizan Dr	HO.	[] Right-of-Way
[] Vacation  MPROPERTY OWNER  MICHAEL O  Name  538 TELLER  Address  GRAND JUNC  City/State/Zip  241-4797		ום אַל	759 HorizonDr	H.O.	[] Right-of-Way
PROPERTY OWNER  MICHAEL O  Name  538 TELLER  Address  GRAND JUNC  City/State/Zip  241-4797		ום אַ			[] Right-of-Way
MICHAEL O Name  538 TELLER Address  GRAND JUNC City/State/Zip  241-4797		ĭ DI	7		
538 TELLER Address GRAND JUNC City/State/Zip 241-4797	BOYLE	• •		REE TOURS	
GRAND JUNC City/State/Zip 241-4797		Name		Name	
GRAND JUNC City/State/Zip 241-4797	2 AUE	Address		Address	
City/State/Zip 241-4797_		COLORA	A0 8150		
	7.00.0	City/State/Zip		City/State/Zip	
Business Phone No.		Business Phon	ne No.	Business Phone No	0.
NOTE: Legal property owner is	owner of record	on date of subr	nittal.		<u>*</u>
oregoing information is true and and the review comments. We	complete to the recognize that	e best of our knowe we or our repre	wledge, and that we assur sentative(s) must be pres	me the responsibility to mo ent at all hearings. In th	paration of this submittal, that the conitor the status of the application are event that the petitioner is not see before it can again be placed
Signature of Person Comp	leting Applica	ation			Date Control of the c

Signature of Property Owner(s) - Attach Additional Sheets if Necessary

#### EAGLETREE TOURS

#### PROJECT NARRATIVE

Re:

Eagletree Tour Booth
759 Horizon Drive
Grand Junction, Colorado 81506

I, Michael O'Boyle, D.B.A. Eagletree Tours propose to temporarily place a mobile tour booth at the corner of Horizon Drive and Crossroads Blvd. (759 Horizon Drive). The booth would be in place at this location through the Summer of 93 (June, July & August)

The purpose of the booth is to increase the awareness of the Summertime tourists of the various recreational choices in the Grand -Junction area, and in turn increase business for Eagletree Tours.

The booth will be open from 9 AM to 9 PM, 7 days a week through the Summer. There will be one person at the booth per shift, with 2 shifts per day. (9AM to 3PM and 3PM to 9PM)

Sales of tour related items pertaining to our area, such as tee shirts, maps, books, posters of the Monument, dinosaur paraphernalia etc. will be be conducted at the booth in conjunction with signing people up for Eagletree Tours AM & PM tours over the Monument. General information of the area will also be offered to tourists.

The booth will be approximately  $16' \times 8'$ , built on a flat bed trailer that will be supported with cinder blocks for stability. The trailer will be skirted to hide the wheels and present a cleaner look.

Surrounding the lot that I propose to place this booth is a parking lot with 74 parking spaces. This parking lot is used to about ½ it's capacity by employees and customers of the various retail outlets in the adjacent complex. There are also 29 parking spaces on the opposite side of the W.W. Peppers building that are used by employees of these businesses.

The impact to this parking area due to my booth, I predict to be minimal, as I see my traffic being mainly people on foot walking Horizon Drive, or already parked at the various hotels and restaurants nearby. Eagletree Tour employees will park in such a manner as to not infringe on customer parking, possibly behind W.W. Peppers.

Electricity will be provided to the booth via an underground wire (in accordance with the building Dept. codes) from the main sign of the 759 Horizon Drive Complex.

The booth will be mobile and will be remover by the end of the Summer. I intend to return each Summer, or if this property becomes developed, I intend to find another suitable location for this booth.

Hest MOT Remove History ORANGE COAST INVESTMENTS INC. C/O RED TAX DEPARTMENT 400 EAST MAIN ST. 6TH FLOOR STOCKTON, CA. 95290 - 0001

CASTILLO PROPERTIES
2345 EAST UNIVERSITY DRIVE
PHOENIX, ARIZONA
85034 - 6820

BILL MILIUS
417 NORTH AVEENUE #C
GRAND JUNCTION, COLORADO
81501

KETTLE RESTAURANTS INC. P.O.BOX 16290 HOUSTON, TEXAS 77222 - 6290

TRES PUEBLO PARTNERSHIP 1055 OLIVE ST. SAN LUIS OBISPO, CA. 93405 - 2361

HAL WEDERATH 1374 21 ROAD GRAND JUNCTION, COLORADO 81501 - 6518

MICHAEL KRECEK
752 HORIZON DRIVE
GRAND JUNCTION, COLORADO
81506

#### EAGLETREE TOURS

PROPOSED TOUR BOOTH
SOUTH WEST CORNER, HORIZON DRIVE & CROSSROADS BLVD.
GRAND JUNCTION, COLORADO

SUBMITTED TO:

CITY OF GRAND JUNCTION PLANNING DEPARTMENT

SUBMITTED BY:

MIKE O'BOYLE/EAGLETREE TOURS 538 TELLER AVE. GRAND JUNCTION, COLORADO 81501

MY PROPOSAL IS TO TEMPORARILY PLACE A MOBILE TOUR BOOTH AT THE SOUTH WEST CORNER OF HORIZON DRIVE & CROSSROADS BLVD. THE BOOTH WOULD BE IN PLACE THROUGH THE SUMMER OF 1993 ( June, July & August)

THE PURPOSE OF THE BOOTH WILL BE TO INCREASE THE EXPOSURE OF EAGLE-TREE TOURS; TO MAKE SUMMERTIME TOURISTS MORE AWARE OF THE COLORADO NATIONAL MONUMENT, THE GRAND MESA, AND THE OTHER RECREATIONAL AREAS SURROUNDING GRAND JUNCTION.


THE BOOTH WILL BE A LOCATION WHERE GUESTS TO OUR CITY CAN INQUIRE ABOUT AND GET INFORMATION ON THE VARIOUS TOUR & RECREATIONAL OPTIONS AVAILABLE TO THEM WHILE STAYING IN GRAND JUNCTION.

THE BOOTH WILL BE OPEN FROM 9 AM TO 9 PM, 7 DAYS A WEEK, THROUGH THE SUMMER. THERE WILL BE SALES OF TOUR RELATED ITEMS AT THE BOOTH, SUCH AS BOOKS PERTAINING TO OUR AREA, MAPS, POSTERS OF THE MONUMENT, DINOSAUR PARAPHERNALIA, TEE SHIRTS RELATING TO THE AREA AND POSTCARDS.


The attached pages show the proposed design of the booth, the site plan and an agreement between Eagletree Tours and the property owner.

RESPECTFULLY SUBMITTED

MIKE O'BOYLE - EACHETREE TOURS



8 FT. X 16 FT. SINGLE AXLE TRAILER, APPROX. 6 TO 8 FEET IN HEIGHT.
ONE SIDE WILL HAVE AN OPEN COUNTER/CUSTOMER AREA THAT WILL CLOSE
AND LOCK IN THE OFF HOURS. DETATCHABLE STAIRS (for employees use only)
WILL COVER THE TONGUE OF THE TRAILER. PREDOMINATE COLORS WILL BE
PURPLE & YELLOW.



SOUTH WEST CORNER, HORIZON DR. & CROSSROADS BLVD.

POST MANUMENT REALTY VISITOR'S CENTER EXISTING ASPHALT + PARKING ADDITIONAL 759 HORIZON DRIVE PEPPERS EAGLETREE TOUR SIGN NAUK A PARKING \$3/8 WASHED ROCK SURFACE OF MOBILE BOOTH EXISTING 40 SIDEWALK CROSSROADS BLVD. - WEST

Saura

HORIZON DRIVE

70811

EAGLETREE TOURS

#### Suggestions to add to narrative:

- intend to return each summer?

- operating approximately 90 days; therefore, considered temporary structure per Building Department.

- lighting? need for utilities? how provided?

- number of employees?

where will employees park?expect mostly foot traffic?

- where do persons arriving by car park?

provide parking lease/agreement with adjacent lot owner(s)

#### General:

will need sign permit for existing sign & signage on booth signage must meet code in terms of total square footage; can transfer 25% to one side only (ie. can only have "TOURS" on one end of the booth)

booth must be setback from property line 15' (rather than 10'

as shown)

#### **REVIEW COMMENTS**

Page 1 of 5

FILE NO. #30-93

TITLE HEADING: Special Use Permit

LOCATION:

Tour Booth to be located at 759 Horizon Drive (SW corner Horizon Dr. &

Crossroads Blvd.)

**PETITIONER:** 

Michael O'Boyle

PETITIONER'S ADDRESS/TELEPHONE:

538 Teller Avenue

Grand Junction, CO 81501

241-4792

STAFF REPRESENTATIVE:

Kristen Ashbeck

NOTE: WRITTEN RESPONSE BY THE PETITIONER TO THE REVIEW COMMENTS IS REQUIRED ON OR REPORT 5:00 P.M. MARCH 20, 1003

3/11/93

ON OR BEFORE 5:00 P.M., MARCH 29, 1993.

BUILDING DEPARTMENT

Tim Ryan 244-1655

No permit required.

POLICE DEPARTMENT

3/11/93

Marty Currie

244-3563

See attached memo.

CITY DEVELOPMENT ENGINEER

3/16/93

Gerald Williams

<u>244-1591</u>

Sight distance at the corner must be maintained. The size of sight distance zones are shown on the attached. Insomuch as business patrons will be standing outside of the booth, the trailer must be located so that patrons will not be standing within the sight distance zone.

**CITY ATTORNEY** 

3/18/93

John Shaver

244-1506

None.

CODE ENFORCEMENT DIVISION

3/18/93

Jan Koehn

244-1593

Permanent un-permitted sign needs to be removed. Concerned about setting precedent in the HO Zone allowing temporary uses/vendors on unimproved lots. Parking in the paved lots also is a concern. Upon a site check at approximately 10:30 a.m. (prior to WW Peppers opening) the parking lot was filled almost to capacity except about 10 spaces next to Peppers. Would prefer if on-site parking was provided.

## FILE #30-93 / REVIEW COMMENTS Page 2 of 5

COMMUNITY DEVELOPMENT DEPT.	3/18/93
Kristen Ashbeck	244-1437

See attached.

# 30-93 SPECIAL USE PERMIT - TOUR INFORMATION BOOTH REVIEW COMMENTS - COMMUNITY DEVELOPMENT DEPARTMENT KRISTEN ASHBECK 244-1437 3/18/93

- 1. The site plan should be more detailed such as the one attached (preliminary submittal) rather than the one submitted for review. Any revisions or suggested changes to the site plan per the review agency comments should be made to this more detailed plan and resubmitted.
- Provide a written agreement with the property owner which will allow any tour booth customers arriving by vehicle to park in the adjacent developed parking lot (e.g. as an attachment to lease agreement).
- 3. Will there be any provision for restroom facilities? Recommend providing an agreement with an adjacent property owner and/or tenant.
- 4. Revise the setback from Horizon Drive to 15 feet.
- 5. Provide a litter container attached to or near the booth.
- 6. Revise the site plan to include the required 40-foot sight distance triangle. The booth and the gravelled area in front must not encroach into this triange.
- 7. 32 square feet of signage is allowed on the booth. Up to 25% of this (8 square feet) can be transferred to one end of the booth. Show dimensions of signage on the booth indicating that it meets these requirements.
- 8. Provide a small sign on the booth which reads "Parking Available in Rear". (see Police Department comments).

#### MEMORANDUM

Date:

March 11, 1993

To:

Kristen Ashbeck

Community Development Department

From:

Captain Martyn Currie Police Department

Subject:

Tour Booth Special Use Permit, File 30-93

I do not have a problem with the tour booth being placed on the vacant lot at the southwest corner of Crossroads Boulevard and Horizon Drive providing a couple of issues are addressed.

- 1. I believe we need to address how close to the corner the tour booth can be parked. If it is too close to the corner there is the possibility that it can cause sight restriction to motorists entering Horizon Drive from Crossroads Boulevard. In addition, if it is too close to the corner will there be pedestrian visitors to the booth queuing up on the sidewalk?
- 2. Since there is no curb parking available on Horizon Drive we should prevent unwanted stopping of drivers on Horizon Drive by requiring the owner of the booth to have a sign which reads something similar to "PARKING AVAILABLE IN REAR".

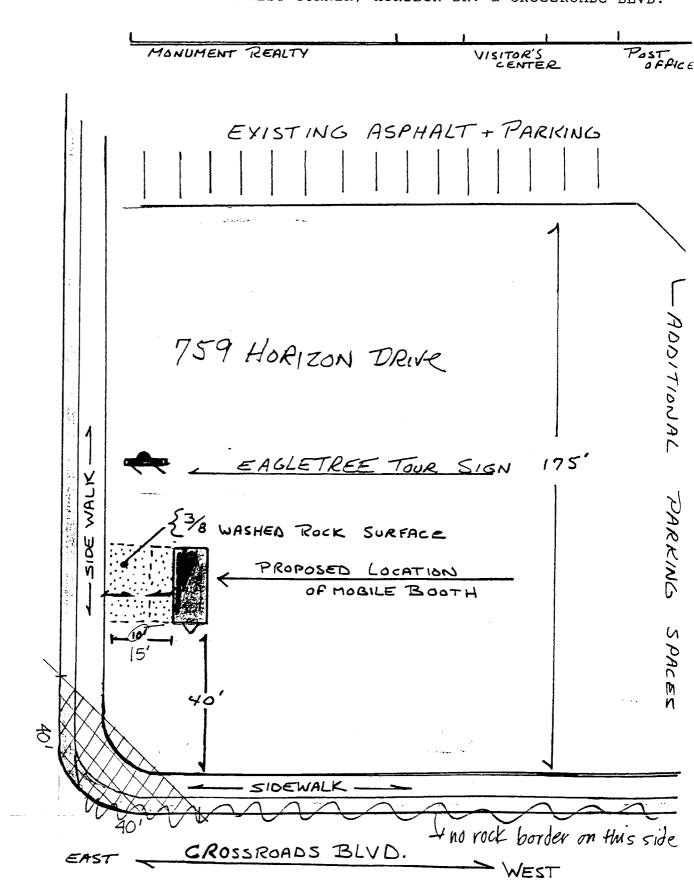
These are just suggestions. Dave Tontoli may be able to assist further by specifying how far from the corner the booth should be placed for sight distance purposes and also by specifying the type of sign needed.

If you have any questions please call me at 244-3563.

Thanks, Marty.

### EAGLETREE TOURS - PROPOSED TOUR BOOTH, SITE PLAN

SOUTH WEST CORNER, HORIZON DR. & CROSSROADS BLVD.



EAGLETREE TOURS - PROPOSED TOUR BOOTH
759 HORIZON DRIVE
GRAND JUNCTION, COLORADO

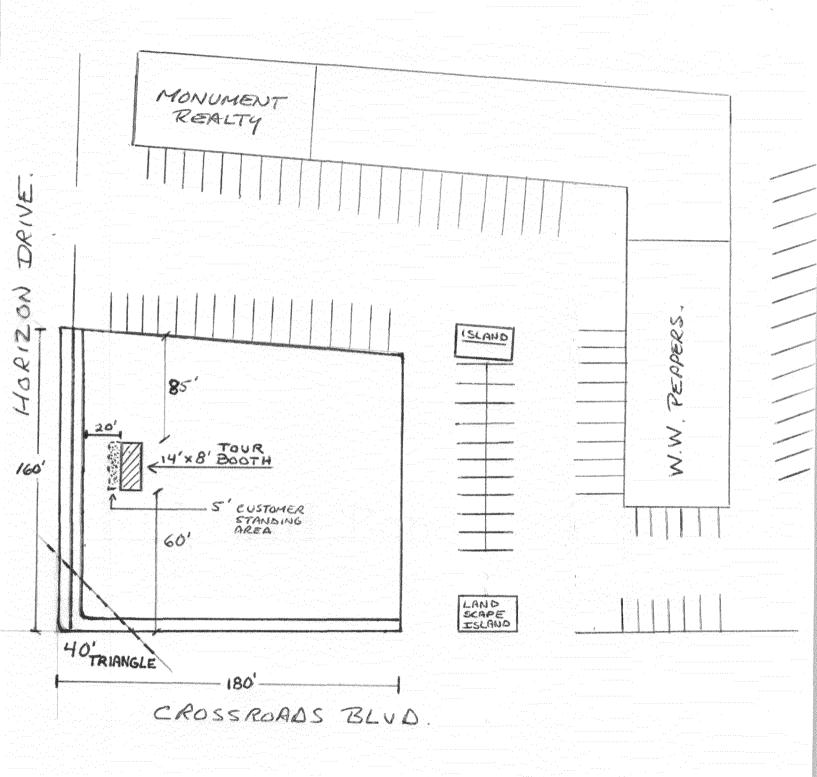
RECEIVED GRAND JUNCTION
PLANNING DEFATIMENT
ADD 98 1993
SE PERMIT


RESPONSE TO REVIEW COMMENTS 3/18/93 SPECIAL USE

- 1. see attached "detailed site plan" showing size of booth (8x14) setbacks from sidewalk (20 ft. from East sidewalk, 60ft. from North sidewalk) and relation to surrounding parking area & shopping complex.
- 2. Parking privileges have been granted to Eagletree Tours for those customers arriving by vehicle in the lease agreement signed be Mike O'Boyle and Bill Milius. Both lots 1 and 2 are included in the lease agreement all of which is described as 759 Horizon Drive. (see exhibit A of lease)
- 3. The employees working the booth will use the restrooms at the Southwest Cafe at 753 Horizon Drive. An agreement has been made between Eagletree Tours and Debbie Wederith, owner of the Cafe to use these facilities. To this date, due to conflicting schedules I have been unable to get this agreement in writing, however I feel comfortable with the verbal agreement made.
- 4. The booth will sit in a position, 20ft. from the inside of the sidewalk on Horizon Drive, giving customers a 5 ft. area to stand in front of the booth and still be within the 15 ft. setback.
- 5. A litter container will be adjacent to the booth and maintained daily.
- 6. The revised site plan shows the location of the booth in relation to the 40 ft. sight distance triangle.
- 7. The sign in front of the booth will be(12 ft.  $\times$  1.5 ft) 18 sq.ft. the side sign will be (6 ft.  $\times$  1 ft.) 8 sq. ft. for a total of 24 sq. ft.
- 8. A sign will be provided to read "Parking Available in Rear"


Submitted by: Mike O'Boyle/Eagletree Tours

EAGLETREE TOURS - proposed tour booth, detailed site plan S.W. corner, 759 Horizon Drive, G.J.





SIZE OF TOUR BOOTH 8'x14'



Improvement Petail Business - Limited, Inside Outside Sale Retail Goods 5 Retail Business, Unlimited L Service Business - Onlimited

Bus of taxi service storage Blogs Approval - review annually provide parking agreement
each year 90 days \*> everything corld \$270)
90 days = no impr.

FF	b					- (	o Cha		-							<b></b> ,	A(	)	ΓΙΟ	10	1	SI	HI	ΞE	ΞΤ
ACRES						//	OLO	1100				,		r	11 E	: M11	MDEI	)	Į	3/)	-9	ろ			
UNITS N/A	SP	EC		\L	U	S	E										H.C								
									ملا						UNE	·	Π.υ	<u>-</u>							
DENSITY <u>Seasonal</u> PHASE Final	1.3	1		/	,			(30) Jul	IJ W	, 			.,	آ . بدر	۸x سسس	SCH رمد	EDUI	.Ε 	<u>ا</u> د سا	-10	<u> </u>	36	1 -	22	<u></u> .
ACTIVITY <u>BEASOVIAL</u>	1-5M	r+·	Sale	25/	Tou	Ir 1	nto	-14	4	90		<b>34</b>		Œ	1	4	16			<u> </u>				1	<del>-</del>
PHASE <u>Final</u>									E	<b>VS</b>	*	10	ZXI	2	er	VIC	2/	9	10	rai	ge	bu	/11c	JIN	gs
PHASE Final COMMON LOCATION 7	59	+	or	izo	n	PI	<u>ive</u>	<u></u>																	
DATE SUBMITTED														D	ATE	P0	STEL	)							
DAY REVIEW PERIOD										-				-				_				-, -			
1										1110	FΠ	ŧ				D	ΛID	DE	CEII	DΤ	#				
															PAID RECEIPT #DATE RECORDED										
LREVIEW AGENCIES	A	ВХ	X	Ę)	XX	Н	XX	X	X X	( <b>)</b> (,	X	K Q	R	XX	<u>( )</u>	<u> </u>	X	ж.	<b>X</b> 7	. M	()K	CC	DQ Ì	<b>X</b> FI	FDG
Community Development (2 set	5)		X	•											0			K)	4				M		
City Engineer (* sets)	•	•									•	•				•		4							
Transportation Engineer	•	•			1_							•		•						)		•			
City Parks/Recreation	•		A		-				_	1		•									1	•	$\perp$	_	1
City Fire Department			- -	-	$\bot$		+	$\sqcup$	_	-			-							1	1		_	$\bot$	$oldsymbol{\perp}$
City Police Department			-	- -	1-	$\vdash$	+	$\vdash$	- -	-			-		<u> </u>	-		4		4	-		4	-	4
County Planning County Engineer		-	╁┼	+	+-	$\vdash$	- -	-	+-	1-1			$\vdash$		_		$\left  - \right $			+	+-		+	+	+
County Health			╁	+	-	H	+	$\vdash \vdash$		++										-	-		-	+-	+
Floodplain Administration	•		11	_ -					$\dashv$	+						•				-	$\vdash$		+	+	+
G.J. Dept. of Energy	•		$\Box$	1	1			$\dagger \dagger$	1		•	•				•				,	H		$\dashv$	$\dagger$	$\dagger$
Walker Field	•	•	$\Box$	1	1						•	•				•		D	9 0	<b>)</b>		•	$\top$	1	T
School District 51	•										•	•		•		•			9 (			•			I
O Irrigation		•	$\perp \perp$		_		_ _		_		•	•		•		•									
<u>Drainage</u>		•	-		1_			$\sqcup$	- -		•	•	4_		1	•					igspace		$\perp$	- -	1
Water (Ute, Clifton)				- -	1	$\vdash$	$\perp$	-	-	1-1			_							<u>' </u> _	1			+	+
Sewer Dist. (FV, CGV, OM)			-		-	$\square$	+		-	- -			-		_					_	-		$\dashv$	+	+
U.S. West			+		+			╢	- -	+										: -	╂		$\dashv$	- -	╁
Public Service (2 sets)  State Dept. of Transportation	. •		+-		+-	$\vdash$	_	$\vdash$	_	+			+							-	-		+	+	╁
State Geological Survey	"	•	+	$\dashv$	+		_	$\vdash$	- -	1-1		•				•					+	•	+	+	+
State Health Department	•		11	_	<del> </del>		$\dashv$		1	$\Box$		•				•				,			$\dashv$	1	$\dagger$
Ocity Property Agent	•	•	11		T		$\top$		$\top$	$\Box$	•	•				•		9	9 0	疒		•	$\top$	†	T
City Utilities Engineer	•	•									•	•				•				工		•	$\perp$		
City Attorney	3	•		•	1_						9	•	<u>'</u>		_			_	S	)_		9	$\perp$	_ _	_
Building Department		•		_ _	1_				_	$\perp \perp$	•	•	1		1	•			•	1_	igspace		_ _	_	$\downarrow$
<u>DDA</u>	-		-		<b> </b>		_ _	$\sqcup$	- -	1-1			<u> </u>		_	-				_			_	1_	_
GJPC (7 packets)			-				_ _	$\vdash$	- -				-	-	-		-			4				-	4
CIC (1 packet)		┑.	+	-		-	-	$\vdash \vdash$	- -		4	-	┼-		-	-	$\vdash$			+	+		4	+	+-
County Surveyor	-5	_	-{}	- -				<del>  </del> -	- -	-	_	-	-		+			2		-	╂			-	+-
Other VCB 7 Packets total		-	+	$\dashv$	-			$\vdash$	-	┼╌╏			-		4		-	4	7	+	H		+	+	+-
0					1				$\dagger$	+	1		<del> </del>		$\perp$				$\top$	+			$\perp$	$\pm$	$\perp$
TOTAL	s		П								T					Π				Τ			Т	Τ	Π
BOARDS DATE										ليا							Ш								Щ.
BOARDS DATE 4/14/	92		11	un	MI	ارم	11																		
<del></del>	1/93 approved Original Original																								
																V.	े । 'On	बर् /	يار عد	Ke •	31 <b>7</b> 1	OAS	3		
																17	<b>УП</b>	٠ ٦	-,,-	103	2				
STAFF	STAFF						,																		
Fee: \$ 270 payable to City of Grand Jct  due at time of submittal																									
	' due at time of submittal																								
			<del></del>						PPI	.ICA	TIOI	V FE	ΕR	EQU	RE	MEN	ITS								
							_	_																	
1		~		****																					

April 14, 1993



Grand Junction Community Development Department Planning • Zoning • Code Enforcement 250 North Fifth Street Grand Junction, Colorado 81501-2668 (303) 244-1430 FAX (303) 244-1599

Michael O'Boyle Eagletree Tours 538 Teller Avenue Grand Junction, CO 81501

Dear Michael,

By this letter, the City of Grand Junction Community Development Department is granting approval of a Special Use Permit for Eagletree Tours to operate a temporary information booth at 759 Horizon Drive. The booth will be allowed per the approved site plan and structure/sign drawings with the following revision: the customer access/standing area shall be surfaced with 3/8" washed rock and shall extend to the sidewalk. Additionally, this Special Use Permit is granted with the following operational restrictions:

- 1) The use is permitted for 90 days during the summer months of June, July and August only.
- 2) At the end of each season, this Special Use Permit shall be subject to review per the compatibility criteria of section 4-8 of the Zoning and Development Code and the technical requirements for site improvements. At such time, the Administrator shall determine whether the use can continue as is or if this approval should be altered (i.e. to provide improved, off-street parking). A letter will be issued if the latter is the case.
- 3) A separate, freestanding sign will not be allowed on the site.

Should you have questions regarding this Special Use Permit, please contact the Community Development Department.

Sincerely,

Kristen Ashbeck

Planner

October 22, 1993

Michael O'Boyle Eagletree Tours 538 Teller Avenue Grand Junction, Colorado 81501

Dear Michael,

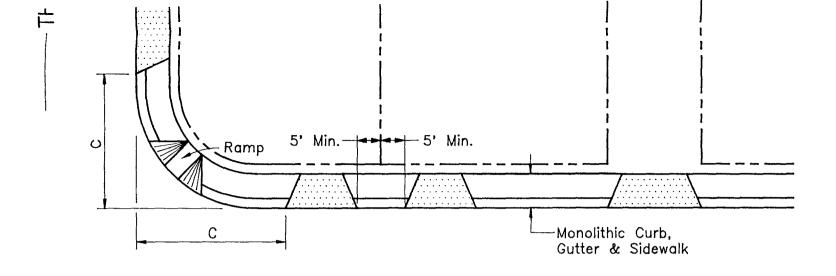
In April 1993, the City of Grand Junction Community Development Department granted approval a Special Use Permit for Eagletree Tours to operate a temporary information booth at 759 Horizon Drive. A condition of that approval was that the booth would be removed from the site after three months of operation (June, July and August).

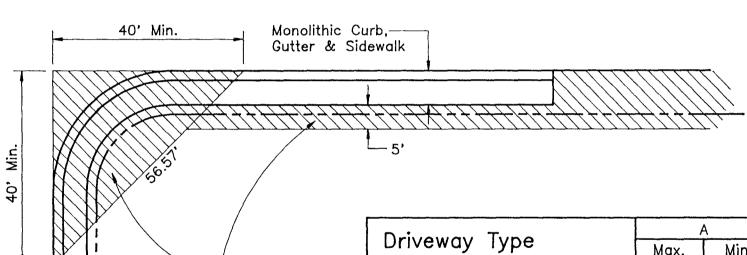
Upon several site inspections this fall (the latest on October 20, 1993), the booth is still standing on the site in violation of your Special Use Permit. If the booth is not removed as previously agreed within 21 days of the date of this letter, the Special Use Permit for Eagletree Tours to operate on the site will be revoked and the City may take legal action. Of course, the City's desire is simply to ensure that you comply with the City Code and the Special Use Permit as approved.

Should you have questions regarding this matter, please do not hesitate to contact me at 244-1437.

Sincerely,

Kristen Ashbeck Planner





No trees, fences, signs, walls or other obstructions over 30" high shall be placed in sight distance triangles at all four corners of intersections, or within 5 feet of any public sidewalk

Datisassas Toma	<i>A</i>	A						
Driveway Type	Max.	Min.						
Residential	30'	12'						
Commercial/Collector/Arterial	35'	25'						
Industrial	50'	30'						

Street Type	B* Min.	C Min.
Residential Street		30'
Collector/Commercial	35'	50'
Industrial/Arterial	100'	100'

<sup>\*</sup>Applies only for curb cuts on same property