	Table of Contents					
File		SPR-1995-128				
Dat	te	9/10/99				
24	·•					
P	S	A few items are denoted with an asterisk (*), which means they are to be scanned for permanent record on the				
r e	c a	ISYS retrieval system. In some instances, not all entries designated to be scanned, are present in the file. There				
s	n	are also documents specific to certain files, not found on the standard list. For this reason, a checklist has been				
e n	n e	included. Remaining items, (not selected for scanning), will be marked present on the checklist. This index can serve as a				
t	d	quick guide for the contents of each file.				
		Files denoted with (**) are to be located using the ISYS Query System. Planning Clearance will need to be typed				
		in full, as well as other entries such as Ordinances, Resolutions, Board of Appeals, and etc.				
X	X	*Summary Sheet – Table of Contents				
		Application form Receipts for fees paid for anything				
X	X	*Submittal checklist				
	$\frac{\mathbf{A}}{\mathbf{X}}$	*General project report				
	_	Reduced copy of final plans or drawings				
X	X	Reduction of assessor's map				
		Evidence of title, deeds				
		*Mailing list				
		Public notice cards Record of certified mail				
		Legal description				
		Appraisal of raw land				
		Reduction of any maps – final copy				
	_	*Final reports for drainage and soils (geotechnical reports)				
		Other bound or nonbound reports				
v		Traffic studies				
X. X	x	Individual review comments from agencies *Consolidated review comments list				
	_	*Petitioner's response to comments				
X	X	*Staff Reports				
		*Planning Commission staff report and exhibits				
		*City Council staff report and exhibits				
		*Summary sheet of final conditions				
		*Letters and correspondence dated after the date of final approval (pertaining to change in conditions or expiration date)				
Ł		DOCUMENTS SPECIFIC TO THIS DEVELOPMENT FILE:				
X X	X X	Planning Clearance - **				
X	X	Site Plan				
X		Driveway Design for Vehicle				
X X	X	Deed Revised Plans				
	_					
+	-+					

÷

	· ~~															С															
SUBMITTAL CHECKLIST							]																								
SITE PLAN REVIEW																															
Location: 2222 SANF	ORD	DR	RIVE Project Name: STORAGE UNIZTS																												
ITEMS		DISTRIBUTION																													
		oment							Auth.				Ą				×1												T		
Date Received <u>1-20-45</u>		Development			ent	ation	lent		1		Ŀ.		E -	2					rs			alth	Health					-			0.
Date Received     1-20-45       Receipt #     2154       File #     SFR 45128	ENCE	Community	Eng.	y Eng.	erty Agent	s/Recre	Departm	ney	ntown	anning	dg. Dep	District	District		strict t	vice			Enginee	eld	/WT	County Health	iron. He	Sanitation	st #51						TOTAL REQ'D
File # SPR <u>45128</u>	SSID REFERENCE	City Com	City Dev. Eng.	City Utility Eng	City Property	City Parks/Recreation	City Fire Department	City Attorney	City Downtown Dev	) County Planning	ounty BI	Irrigation District	Drainage District	Water District	U.S. West	Public Service	GVRP	CDOT	Corps of Engineers	Walker Field	Persigo WWT	Mesa Cot	State Environ.	City Sanit	School Dist						TOT
DESCRIPTION	SSID	● Ci	● Ci	⊡	0 Ci	C O	Ö	Ö •	і О	ŭ O	ŭ ●	<u>ה</u>						บ 0	0 0	N O	0 Pe	∑ 0	O St	0 Ci	0 S						2
• Application Fee 5 136 175	VII-1	1													T	1													7	+	
Submittal Checklist *	<u></u> 11-3	1					-1		$\neg$		-	Ť		+	╋	1-	1-					-							+	+	
Review Agency Cover Sheet*	VII-3	1	1	1	1	1	1	1	1	1	1	-1	1	1	1 1	1	1	1	1	1	-1	1	1	1	1			-	+	+	
Planning Clearance*	VII-3	1				$\vdash$	$\dashv$				1			╈	+	╀╴	1	1	_								_	1	+	+	
• WWWWW Reduction of Assessor's Map	VII-1	1	1	1	1	1	1	1	1	1	1	1	1	1	1 1	†1	1	1	1	1	1	1	1	1	1		ſ	1	1	+	
Evidence of Title	VII-2	1			1		1	1			1	-1		╈		┢						-		_				+	╡	+	
O Deeds	VII-1	-1			1	H		1			1	-		╈	1	+	1						-					-	+	+	
O Easements	VII-2	1	1	1	1			1	-		1	1		╈	╈	┢				-	_	_	-					-	$\uparrow$	+	
O Avigation Easement	VII-1	1			1		1	1	-		1			+	+-	╀	┢					_	_				-		╉	+	
O ROW .	VII-2	1	1	1	1		1	1			-1			1	+	1	T				-		_						+	+	
O Improvements Agreement/Guarantee*	VII-2	1	1	1			-	1								1-	1						_						╉	+	
O CDOT Access Permit	VII-3	1	1								1		2	+	1	╀╴			_	_						7			+	+	
O Industrial Pretreatment Sign-off	VII-4	1		1		$\square$								1	+	t	1												1	+	
<ul> <li>General Project Report</li> </ul>	X-7	1	1	1	1	1	1	1	1	1	1	1	1	1	1	11	1	1	1	1	1	1	1	1	1				+	+	
O Elevation Drawing	IX-13	1	1				1				1			+	+	1	┢	┢					_			_		-	1	+	
• Site Plan	1X-29	2	2	1	1	1	1	1	1	1	1	-1	1	1	1	1	1	1	1	1	1	-1	1	1	1				1	+	
O 11"x17" Reduction of Site Plan	1X-29					1	1	1	1	1	1	1	1	1	1		1	1	1	1	1	1	1	1	1			$\dashv$	+	+	
<ul> <li>Grading and Drainage Plan</li> </ul>	IX-16	1	2								1	-	1	+	+	+	1	1-	1									1	+	+	
O Storm Drainage Plan and Profile	IX-30	1	2			$\square$					1		1	╈	1		1	t							-			1	1	$\uparrow$	
O Water and Sewer Plan and Profile	IX-34	1	2	1			1				1			1	1		1	t											+	+	
O Roadway Plan and Profile	IX-28	1	2	t –	$\vdash$	ţĦ	_				$\neg$	-	1	+	╈	$\uparrow$	$\uparrow$	$\mathbf{T}$											+	+	
O Road Cross-Sections	1X-27	1	2	$\square$	-	Ħ				Ħ	-1	-	$\square$	╋	╈	$\uparrow$	$\uparrow$	1								Η			1	$\uparrow$	
O Detail Sheet	IX-12	1	2	$\square$											$\top$	╈	1	1-								-			1	+	
● Landscape Plan	IX-20	2	1	1						$\square$				1	$\uparrow$	$\top$	1	1						1					1	7	
O Geotechnical Report	X-8	1	1							H	1			1	1	╈	$\uparrow$	1											1	$\uparrow$	
<ul> <li>Final Drainage Report</li> </ul>	X-5,6	1	2	1						$\square$			1	+	╈	$\uparrow$	$\uparrow$	$\uparrow$	1-				-						$\uparrow$	-†	
O Stormwater Management Plan	X-14	1	2		T	$\square$							1	1	1	$\uparrow$	1-	1	1					1					1	7	
O Phase I and II Environmental Rerpot	X-10,1	1	1	t		[ ]							$ \uparrow$	1	$\top$	$\dagger$	$\uparrow$	T	$\square$					$\square$						1	
O Traffic Impact Study	X-15	1	2	T	1	Ħ				$\square$			$\square$			$\dagger$	$\uparrow$	1	1-	1			Γ	T			Π			$\uparrow$	
· · · · · · · · · · · · · · · · · · ·			1	Γ	Γ	П		$\square$					Π		Τ	T	1	Τ		1				1						-	
				<b>i</b>																					-					فسين	فكنبان

NOTES: \* An asterisk in the item description column indicates that a form is supplied by the City.

f=

APRIL 1995

I

١V

### GENERAL PROJECT REPORT FOR A SITE PLAN REVIEW

#### LOT 8, BLOCK No.5, SELLARS SUBDIVISION

There are three proposed mini storage unit buildings to be situated on 1.015 acres at 2222 Sanford drive. This project is a public benefit not only because of its close proximity to the junction of Hwy. 6& 50 and Interstate 70, but also because of permanent and temporary storage needs within Grand Junction.

Compliance, compatibility, and impact are addressed, beginning with land useage. Within a half mile is commercial and to the North, East, and West is residential and farm and ranch. To the South is industrial. Site access is central to this area and located on the North side of Hwy. 6 & 50, at Sanford Drive and Scarlet which are the first and second streets east of I-70. This subdivision is developed with all utilities available. The property will be using GVRP and Ute Water and the closest fire hydrant is directly across the street from the front of the property on Sanford Drive. There are no special or unusual demands on utilities. And effects on public facilities are minimal. The entire site consists of Billings Silty Clay Loam (B<sub>C</sub>) with a moderate permeability rate. The site is relatively flat and there are no geological hazards that would adversely influence construction of buildings on the site. The hours of operation are 24 hours. The signage plans consist of 250 square feet. One large sign will be used to advertise I-70 and located at the back boundary. Fence signage will be used to distinguish the business and to indicate no tresspassing.

The development schedule and phasing are dependent upon rental of the storage units in the first building. The first building will begin at the time of this approval.

## **REVIEW COMMENTS**

Page 1 of 2

FILE #SPR-95-128

George Bennett

TITLE HEADING: Site Plan Review - Storage Units

244-1400

LOCATION: 2222 Sanford Drive

**PETITIONER:** Ben Hill

**PETITIONER'S ADDRESS/TELEPHONE:** 

1204 N 7th Street Grand Junction, CO 81501 241-7653

PETITIONER'S REPRESENTATIVE: Wayne Lizer

**STAFF REPRESENTATIVE:** Michael Drollinger

NOTE: WRITTEN RESPONSE (4 COPIES) BY THE PETITIONER TO THE REVIEW COMMENTS IS REQUIRED. A PLANNING CLEARANCE WILL NOT BE ISSUED UNTIL <u>ALL</u> ISSUES HAVE BEEN RESOLVED.

CITY ATTORNEY Dan Wilson	7/24/95 244-1505	
No comment.		
GRAND JUNCTION FIRE DEPARTMENT	7/25/95	

A fire flow survey needs to be conducted to determine the required fire flows. Submit a set of

building plans to fire prevention. The plans shall include adequate turnarounds for fire equipment.

MESA COUNTY BUILDING DEPARTMENT	7/25/95
Bob Lee	244-1656

No comments. We have performed a plan review on this project.

...

CITY DEVELOPMENT ENGINEER	7/26/95
Jody Kliska	244-1591

1. The plan does not allow for adequate circulation. The only way for vehicles to exit this site is to back all the way out from the rear of the site. The separation between the buildings is not wide enough to allow vehicles to maneuver. Enclosed is a copy of a turning template for a single unit vehicle, representative of a U-Haul type truck. Please use it to design the site so that vehicles can maneuver adequately. The site plan does not indicate where the doors of the storage units will be located. Please provide a building elevation to assist in this determination.

### FILE #SPR-95-128 / REVIEW COMMENTS / page 2 of 2

- 2. The narrative said this site will be open 24 hours a day. Is there lighting provided on the buildings? Please indicate on the site plan.
- 3. The driveway will need to be better defined, rather than having the entire frontage open. City standards allow a 20' minimum, 40' maximum driveway width.
- 4. Drainage plan is acceptable.
- 5. Please provide the number of storage units so that a Transportation Capacity Payment can be calculated.

GRAND JUNCTION DRAINAGE DISTRICT	7/27/95	
John L. Ballagh	242-4343	

- 1. There are no known existing or planned GJDD facilities on, or adjacent to, the site.
- 2. The area is known to be FLAT! The retention pond indicates that surface runoff will not leave the site except by evaporation, or percolation as described by the engineer. The drains in the area are relatively shallow indicating high water table in the past. No information was provided to indicate depth to water now.
- 3. Maintenance responsibility for the ponds should be identified on some permanent document so future owners will be able to find out who is supposed to clean the retention ponds.

GRAND VALLEY RURAL POWER Tom D. Holman	7/25/95 242-0040	
No comment at this time.		
CITY UTILITY ENGINEER	7/27/95	
Trent Prall	244-1590	
No comment.		
COMMUNITY DEVELOPMENT DEPARTMENT	7/28/95	
Michael Drollinger	244-1439	

See attached.

## TO DATE, COMMENTS NOT RECEIVED FROM:

Ute Water

#### STAFF REVIEW

FILE:	#SPR-95-128
DATE:	July 28, 1995
STAFF:	Michael Drollinger
<b>REQUEST:</b>	Site Plan Review
LOCATION:	2222 Sanford Drive
ZONING:	I-1

#### STAFF COMMENTS:

- 1. See Development Engineer's comments regarding circulation; this Department shares the same concerns. We recommend that landscape areas on the Sanford Drive frontage be narrowed and lengthened (area may remain the same) to better define the driveways.
- 2. Rear of lot abuts highway frontage and also has the same landscaping requirement as the Sanford Drive frontage. We would recommend that you consider a row of trees (spaced no greater than one tree per 30 ft.) rather than the shrub area.
- 3. No fence is shown on the plans. Will there be fencing on the site? If so, please indicate on plans.
- 4. Project narrative indicates that one storage building is to be built at present with the remaining buildings in the future. Please indicate your phasing on the plans including the extent of the improvements (e.g. paving, drainage facilities, etc.) to be constructed with the first phase. Approval of this project will only require a Planning Clearance for future phases as long as the plans remain the same.

REVISED PLANS ARE REQUIRED. PLEASE SUBMIT FOUR (4) COPIES OF REVISED, **STAMPED** PLANS WITH YOUR RESPONSE TO COMMENTS.

#### PLEASE TAKE NOTE OF THE FOLLOWING:

1. ALL SIGNS TO BE ERECTED ON THE SITE WILL REQUIRE A SIGN PERMIT <u>PRIOR</u> TO INSTALLATION OF THE SIGN.

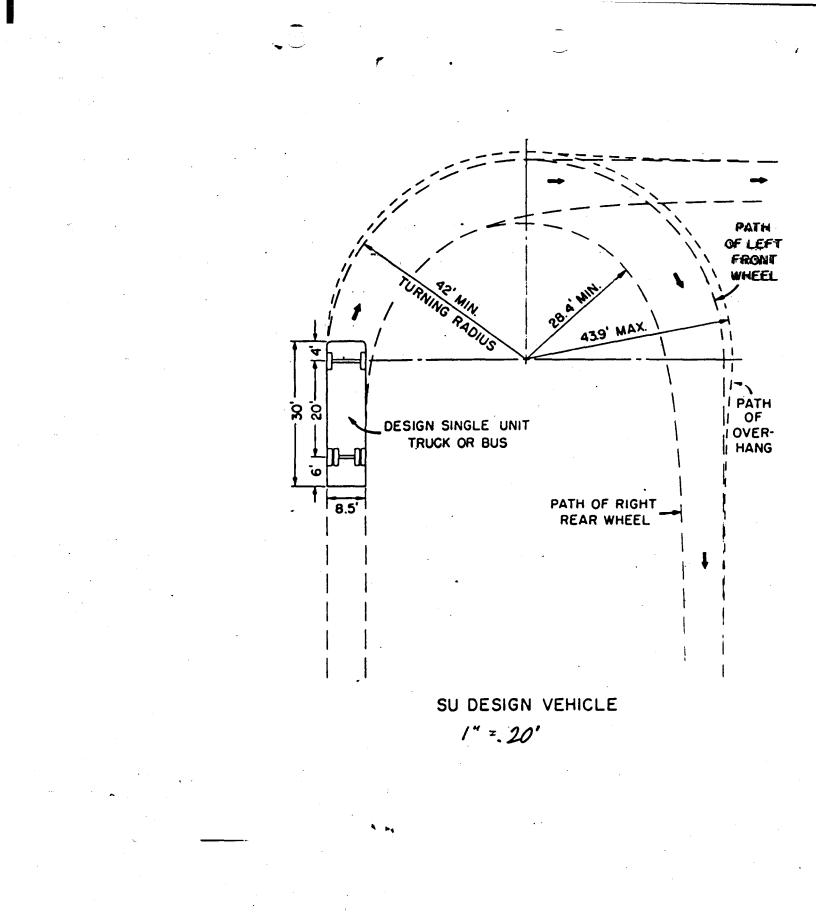
2. SITE IMPROVEMENTS (INCLUDING LANDSCAPING) MUST BE CONSTRUCTED IN ACCORDANCE WITH THE APPROVED PLANS. ANY MODIFICATIONS MUST BE APPROVED, IN WRITING AND/OR WITH REVISED PLANS, BY THE COMMUNITY DEVELOPMENT DEPARTMENT. FAILURE TO INSTALL SITE IMPROVEMENTS AS PER THE APPROVED PLANS MAY DELAY THE ISSUANCE OF A CERTIFICATE OF

### OCCUPANCY.

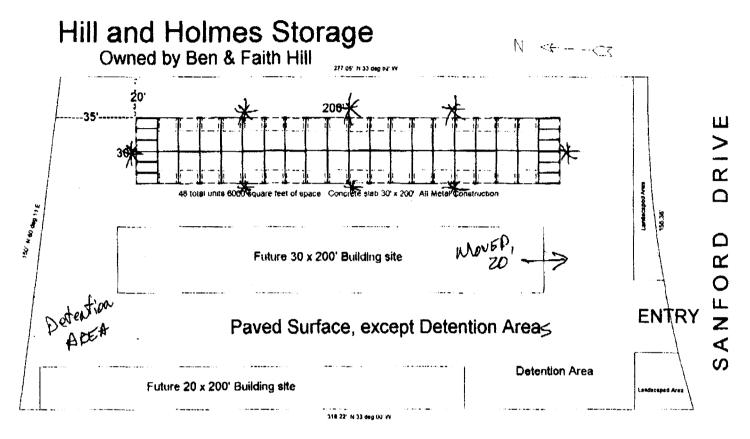
3. SITE IMPROVEMENTS (E.G. LANDSCAPING, SIDEWALK, ETC.) NOT COMPLETED PRIOR TO ISSUANCE OF A CERTIFICATE OF OCCUPANCY MUST BE GUARANTEED.

You are urged to contact the Community Development Department if you require clarification or further explanation of any items.

h:\cityfil\1995\95-1282.wpd



Jodi on Michael - 244-1599



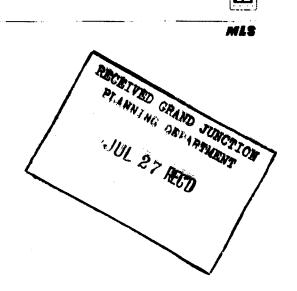
# Lot 8 Block No. 5 SELLARS SUBDIVISION 2222 Sanford Drive, Grand Junction, CO 81505

\* = photo cell lights Fenced entire perimeter 6' W l' E-Wilt Gate will be 20' Minimum Trees will be planted every 30' on state 5:0E 48 Units phase 1. - 122 Total <u>728/95 Eer till</u>

# Hill & Holmes

Real Estate

July 27, 1995



Mr. Michael Drollinger Ms. Jody Kliska City of Grand Junction FAX-244-1599

#### RE: FILE #SPR-95-128

The configuration of the proposed buildings pertaining to the above referenced file are exactly as that used in my previous project located at 2462 B HWY. 6&50, Grand Junction. We used 35 feet at the end of our buildings at this location at the request of the Grand Junction Fire Department. We have a total of 144 rental units at this address and are not having any maneuverability problems. I would appreciate someone contacting me immediately to discuss this matter further.

Sincerely,

Ben Hill Owner

1204 North 7th • Grand Junction, Colorado 81501 • (303) 241-7653 • FAX (303) 242-7304

### SPR-95-128 2222 SANFORD DRIVE

## PLANS ARE APPROVED SUBJECT TO THE FOLLOWING CHANGES:

- 1. Landscaping along rear property line must be provided - one shade tree per 30 feet of frontage.
- 2. Landscape areas in front shall be narrowed and lengthened to better define the driveway (as per attached drawing).
- 3. Proposed fence must be shown on plans.
- 4. Proposed phasing of improvements must be shown on plans. In Phase I, the following must be constructed AT A MINIMUM: (a) asphalt pavement at least 20 feet wide around the building and an asphalt driveway between the building and the street; (b) the landscaping (both frontages) on the east (Phase I) side of the site; (c) the drainage facilities; (d) site fencing; (e) lighting on building.
- 5. Indicate proposed lighting on plans.
- 6. Revise future building locations as per attached drawing.
- 7. Indicate number of units proposed in each building.

## FOUR SETS OF REVISED PLANS W/THE ABOVE CHANGES MUST BE SUBMITTED TO THE COMMUNITY DEVELOPMENT DEPARTMENT WITHIN FIVE (5) DAYS OF **ISSUANCE OF THE PLANNING CLEARANCE.**

I understand the required changes detailed above and agree to provide revised plans within the required time period. .

 $\frac{1}{2} \underbrace{\mathcal{M}}_{\text{Signature of applicant}} H.$ 

Margue R. ZG Signature of applicant's engineer

7-31-95 ACCEPTED ANY CHANG CKS MUST BE

APPROVED by PLANNING DEPT. IT IS THE APPENDINT'S RESPONSIBLET / DO ROPERLY LOCATE NO DENTERY EASEMENTS AND PR DEERTY LINES.

Zev zor 5 Hacked