Table of Contents

Name: Dog Kennel - 2708 Highway 50 - Conditional Use Permit

P	S	A few items are denoted with an asterisk (*), which means they are to be scanned for permanent record on the ISYS
r e	c a	retrieval system. In some instances, items are found on the list but are not present in the scanned electronic development
s	a n	file because they are already scanned elsewhere on the system. These scanned documents are denoted with (**) and will
e	n	be found on the ISYS query system in their designated categories.
n	e	Documents specific to certain files, not found in the standard checklist materials, are listed at the bottom of the page.
t	d	Remaining items, (not selected for scanning), will be listed and marked present. This index can serve as a quick guide for
		the contents of each file.
-	v	
x	X	Table of Contents
x	v	*Review Sheet Summary
	X	*Application form
\square		Review Sheets
x	x	Receipts for fees paid for anything
		*Submittal checklist
	X	*General project report
		Reduced copy of final plans or drawings
\vdash		Reduction of assessor's map. Evidence of title, deeds, easements
x	X	
$\left - \right $		Public notice cards Record of certified mail
x	_	
		Legal description Appraisal of raw land
	-	Reduction of any maps – final copy *Final reports for drainage and soils (geotechnical reports)
$\left - \right $	_	*Final reports for drainage and soils (geotechnical reports) Other bound or non-bound reports
$\left - \right $		Traffic studies
x	x	*Review Comments
X	X	*Petitioner's response to comments
\mathbf{x}	X	*Staff Reports
H		*Planning Commission staff report and exhibits
	-	*City Council staff report and exhibits
		*Summary sheet of final conditions
		DOCUMENT DESCRIPTION:
		DOCUMENT DESERT HON.
X	X	Correspondence
X	-†	Application for State Highway Access Permit –12/27/96
X	-	First American Title Co. – Commitment to Insure
X		Planning Commission – Notice of Public Hearing – sent 7/26/96
X	X	Signed Petition - those supporting of project
X		Planning Commission Minutes – 8/6/96 - **
X	_	Drainage Analysis – 12/31/96
x		Posting of Public Notice Signs – signed 8/12/96
X	X	Planning Clearance – issued 1/2/96 - **
X	X	Drainage Plan – 1/2/97
x	x	Certificate of Occupancy – 4/8/97
x	x	Grayscale Map
x	X	Site Plan
X	X	Proposed Kennel
\square	-	
	_	



DEVELOPMENT APPLICATION

Community Development Department 250 North 5th Street, Grand Junction, CO 81501 (303) 244-1430 Receipt __ Date

Rec'd By

File No. _____

We, the undersigned, being the owners of property situated in Mesa County, State of Colorado, as described herein do hereby petition this:

PETITION	PHASE	SIZE	LOCATION	ZONE		LAND USE
Subdivision Plat/Plan	☐ Minor ☐ Major ☐ Resub					
Rezone				From: To:		
Planned Development	ODP Prelim Final					
Conditional Use		13916.5750.4	2708 Hwy 50	НО		BOARDING KENNEZ GROOMING HOUSE
Zone of Annex		10	· · · · · ·			
Variance						
□ Special Use						
□ Vacation						□ Right-of Way □ Easement
Revocable Permit						
EPROPERTY OWNER	ĸ	ø	, Developer		REPRI	ESENTATIVE
James E. BONN	IE KARP		Charle Thib	odean		BONNIE KARF
Ivanic		Na	me		Name	
101 CANARY L	DURT	·	325 PINE STR.	EET	101 CA.	NARY COURT
Address /		Ad	dress		Address	
Grenud Junction	, [0 81	503 6	Jerned Junctio	on, (0 81503	Grand	Junction, Co 8150
City/State/Zip		Cit	y/State/Zip		City/State/2	Cip
243-7374			241-7663		243-	
Business Phone No.		Bu	siness Phone No.		Business Ph	none No.

NOTE: Legal property owner is owner of record on date of submittal.

We hereby acknowledge that we have familiarized ourselves with the rules and regulations with respect to the preparation of this submittal, that the foregoing information is true and complete to the best of our knowledge, and that we assume the responsibility to monitor the status of the application and the review comments. We recognize that we or our representative(s) must be present at all required hearings. In the event that the petitioner is not represented, the item will be dropped from the agenda, and an additional fee charged to cover rescheduling expenses before it can again be placed on the agenda.

RI

ang

Aa

Signature of Person Completing Application

Date

le-29-96

Signature of Property Owner(s) - attach additional sheets if necessary

an

Date

		Ű	3[M]]]	7/	4	\ <u>/</u> _	_ (C	╢	<u></u> []	C	K	[[]	7S)											
	CO	NI	DI	IT	10	DI	N.	A	L	l	JS	SE		P	ΞF	RM	11	Г/	15	IT	2	Pl	Ą	γł	IF	갹	EVI	IEI	W
Location: <u>2708</u> Hw	y 50									Pro	oje	ect	t N	lar	ne	:	17	36	K	E	Nh	١E	L						
ITEMS											-				IS														
	Γ		K.	ĸ	Ī	K		T									T	711 T									T	TŤ	
We 1st working day of Month for hearing 1st Tuesday of following Date Received A-1-96 Receipt # <u>4245</u> File # CUP-96-152 DESCRIPTION	SSID REFERENCE	City Community Development	City Dev. Eng.	 City Utility Eng. 	O City Property Agent	 City Attorney 	 City G.J.P.C. (8 sets) 144 [[/ 	цђ.	O City Parks/Recreation	O County Planning	Velker Field CPOT	to somer building Dept v		• Enjarion	C														1221
• Application Fee 5350 /	VII-1	1												Ī		Ì										Ţ			┭
Submittal Checklist *	VII-3	1							\vdash		1		\dagger	\dagger	1	╉	+	\mathbf{H}			1	-†	+	-†	+	+	+ +	\vdash	+
Review Agency Cover Sheet*	VII-3	1	1	1	1	1		1	1	1	1	1	tt	Ħ	1	\uparrow	╋	H		t	1	1	1	-†	╈	╈	+ +	H	1-
Application Form*	VII-1	1	1	1	1	1	8	1	1	1	1	T	V	\dagger	1	+	\uparrow				1		+	-†	\uparrow	十	+	$\vdash \uparrow$	+
Reduction of Assessor's Map	VII-1	1	1	1	1	1	8	1	1	1	1	ĩ	t	Π	┓	╈	\uparrow	\square			1	1	1	-†	╈	\uparrow	$\uparrow \uparrow$	ht	\top
Evidence of Title	VII-2	1				1						Ì	11	Π	T	╈	\uparrow	Π			1	1		1	T	\uparrow		\square	\top
O Appraisal of Raw Land	VII-1	1			1				1		Τ		Π	Π	T		T	\square			1			1	1	T	\square	ΓŢ	1
Names and Addresses*	VII-2	1											Π	Π									Т			T	\square	Π	T
Legal Description*	VII-2	1			1									Π			Τ									T	\square	\square	T
O Deed	VII-1	1			1	1							Π			Τ		\Box								T	\square	\Box	
O Easement	VII-2	1	1	1	1	1								Π			Ι									I	Τ	\Box	
O Avigation Easement	VII-1	1			1	1					1			Π			Τ									Ι	\Box	\Box	
O ROW	VII-3	1	1	1	1	1							\square	П												I	Π		
General Project Report	X-7	1	1	1	1	1	8	1	1	1	1	1		V			Ι									I	\Box	\Box	
• Location Map - Full Size Assessor	IX-21	1											П	Π				\Box								l	П	$\Box \bot$	
• Visibility Skatch Site Flam	IX-33	1		1	1	1	8	1	1	1	1	1	11	41	_			Ц			\square			4				\square	\perp
CPOT Access Remnit		1	1			Ц						_	-	Щ	_	_	╞	Ц			\downarrow	_	\downarrow	_	_	╇	\downarrow	\vdash	
		ļ				Ц			Ц		-	-	4	$\downarrow \downarrow$	-	+	╇	Ц		$ \rightarrow$	4	4	+	4	_	╇	\downarrow	┝╌╋	4
······································			H	\square		\square			\square		-		\dashv	╢	+		╀	Н		\dashv	-	+	-	+	╀	╀	╇	┝╌╄	+-
		_	Ц	\square					Н	-	-	-	-+	Н	+	+	┢	Н		-	+	-	-	-+	+-	╋	╉┥	┝╌╊╸	╇
			\vdash	H	-	\mathbb{H}	_	\vdash	Η	-	-	-+	+	-	+	+-	╋	$\left \cdot \right $		+	+	+	-+	+	╋	╀	┽┥	┝╋	╋
		_	Н	-		H	\square	\vdash	$\left - \right $	-	-	-	+	+	+	╋	╋	Н		-	╉	+	+	-+	╉	╀╴	╉┥	┟╼╉╸	+
			$\left - \right $	\vdash		$\left - \right $		\square	$\left \cdot \right $		-	-	+	-+	╉	╋	╉─	Н		+	+	-+	+	╉	╉	╋	╀┩	┝╼╊	╉
		-	H	\vdash	\vdash	$\left \cdot \right $	Η	┠─┤	Н		-	-	+	┥	+	╉	╋	H		+	╉	+	╉	-+	╉	╬	╉╼┨	┝╌╋╴	╉
			\mathbb{H}	$\left - \right $		H	-	\vdash	Н		-	+	+	\dashv	+	╉	╉─	$\left \right $		\dashv	+	+	-	-†	╉	╋	╉┥	┝╋	╋
			\square								┥		+	┫	+	╉	╋			┥	┥	+	┥	-†	╉	╋	╉┩	┝╌╋╴	╉
		-						L			_	_					ـــ		_	-	-	-+		_		┶		┝╍╋╸	┿

.

PRE-APPLICATION CONFERENCE

Date: <u>6/20/96</u> Conference Attendance: <u>Char</u>	lie Thimbeau	
Proposal:		
Location:		· · · · · · · · · · · · · · · · · · ·
Tax Parcel Number:		
Review Fee:		
(Fee is due at the time of submittal. I	Make check payable to the City of G	rand Junction.)
Additional ROW required?	·····	
Adjacent road improvements require	ed?	
		Estimated Amount:
Recording fees required?	·	Estimated Amount:
Half street improvement fees TCP re	aprired? <u>per engineering</u>	Estimated Amount: Estimated Amount:
Revocable Permit required?		
State Highway Access Permit require	ed?	
Applicable Plans, Policies and Guide	elines	
Located in identified floodplain? FII Located in other geohazard area?	RM panel #	
Located in established Airport Zone? Avigation Easement required?		Influence?
	attention as needing special attention	aration and design, the following "checked" on or consideration. Other items of specia
Access/Parking	O Screening/Buffering	O Land Use Compatibility
Access/Parking O Drainage O Floodplain/Wetlands Mitigation	X Landscaping	Traffic Generation
O Floodplain/Wetlands Mitigation	O Availability of Utilities	O Geologic Hazards/Soils
O Other Related Files:		
Kelaleu Flies.		

PRE-APPLICATION CONFERENCE

WE RECOGNIZE that we, ourselves, or our representative(s) must be present at all hearings relative to this proposal and it is our responsibility to know when and where those hearings are.

In the event that the petitioner is not represented, the proposed item will be dropped from the agenda, and an additional fee shall be charged to cover rescheduling expenses. Such fee must be paid before the proposed item can again be placed on the agenda. Any changes to the approved plan will require a re-review and approval by the Community Development Department prior to those changes being accepted.

WE UNDERSTAND that incomplete submittals will not be accepted and submittals with insufficient information, identified in the review process, which has not been addressed by the applicant, may be withdrawn from the agenda.

WE FURTHER UNDERSTAND that failure to meet any deadlines as identified by the Community Development Department for the review process may result in the project not being scheduled for hearing or being pulled from the agenda.

Signature(s) of Petitioner(s)

Signature(s) of Representative(s)

Richard Woods 124 Sherman Drive Grand Junction, CO 81503 2945-252-10-004

Schoonover Family Revocable Living Trust 278 Gary Drive Grand Junction, CO 81503 2945-252-11-008

Mary Basham 150 Sherman Drive Grand Junction, CO 81503 2945-252-10-008

F. Wilkerson c/o Stan Willhoite 68 Cliffwood Dr. M P R Belton, TX 76513 2945-252-00-038

Virgil Robertson 511 29 1/4 Road Grand Junction, CO 81504 2945-252-12-011

Cynthia Hutton 118 Dorothy Drive Grand Junction, CO 81503 2945-252-12-014

Dotty Corp. of Colorado % Avtax Inc. P.O. Box 2798 Littleton, CO 80161 2945-252-00-117 Rudolph Fontanari 3316 E 3/4 Road Grand Junction, CO 81520 2945-252-10-006

Robert Barry 385 Rodell Drive Grand Junction, CO 81503 2945-252-11-010

GLB Enterprises 2702 Highway 50 Grand Junction, CO 81503 2945-252-11-002

Monument Oil Company 703 23 1/2 Road Grand Junction, CO 81505 2945-252-12-010

Margaret Mitchell 130 Dorothy Drive Grand Junction, CO 81503 2945-252-12-012

Salvador Flores 110 Dorothy Drive Grand Junction, CO 81503 2945-252-12-015 Diane West 144 Sherman Drive Grand Junction, CO 81503 2945-252-10-007

Robert Fritz 2900 Victoria Drive Grand Junction, CO 81503 2945-252-11-012

Wayne Smith 1103 Rood Avenue Grand Junction, CO 81501 2945-252-11-005

Nathaniel Partners 3045 Teller Avenue Grand Junction, CO 81504 2945-252-00-041

Susan Henderson 124 Dorothy Drive Grand Junction, CO 81503 2945-252-12-013

E C Jones 2995 Highway 50 Grand Junction, CO 81503 2945-252-00-039

Your Best Friends Boarding Kennel & Grooming House

The purpose of going into business is to benefit not only the owner but also the community. **Your Best Friends Boarding & Grooming** is a needed asset in the fast growing area of Grand Junction...Orchard Mesa. With no animal kennel and only in-house grooming on Orchard Mesa, this facility can only benefit this booming area. As the corridor to Grand Junction from Delta, Montrose and Telluride, Orchard Mesa is developing into an important role for the entire Grand Valley. Small businesses such as **Your Best Friends** will greatly enhance convenience and versatility for this thriving community.

Your Best Friends Boarding & Grooming will be a facility to include care for pets in the absence of the owner and a full service grooming house. The design for the kennel includes 30 - 6' x 3' large indoor dog runs. Ten of these runs will have direct access to the exercise yard from the indoor run by use of guillotine doors. The 2 - 8' X 3' indoor, covered runs will house large dogs, multiple pets or be utilized as an isolation area. The kennel design encompasses noise reduction by utilizing visual separation between dogs. Each kennel will be separated with six inch block walls approximately four feet high with chain link fence continuing to the ceiling. The Small Animal Room and The Cattery will each hold 20 small to large cages and are located in separate rooms inside the kennel. The Grooming House will feature two grooming tables, 10 holdings cages, and a separate outdoor area for the pets being groomed to utilize. The two outdoor exercise yards will allow for pets to be rotated more often and to segregate large and small dogs. Pet supplies such as leashes and collars, bowls, carrying cases and also pet food will be sold retail out of the main office.

Mesa County Animal Control estimates there is approximately a 1 - 4.7 ratio of dogs to people and a 1 - 12.3 ratio of cats to people residing in this county (the study was conducted by local veterinarians). Using a population figure of 103,000 there are an estimated 21,915 dogs in Mesa County and 8,373 cats. There are over 12,000 dog licenses sold from Animal Control a year. Currently, there are seven Boarding Kennels in The Valley. Out of 15 Veterinarian Clinics, only three of the facilities board both dogs (large & small) and cats, one boards small dogs, another only cats. Two of the clinics offer boarding to their clients only. If an average of 25 runs per Kennel is used, there is currently only housing for 175 pets in the Grand Junction area. Although pet-sitters, neighbors and relatives take care of many pets, this clearly demonstrates a need for a facility such as **Your Best Friends** to substantiate the pet population of Mesa County. Orchard Mesa in particular has no such facility. With a population over 13,000 (estimated by Keith Pfiffer of Mesa County Planning Department), there are over 2,660 dogs on Orchard Mesa and 1,016 cats. **Your Best Friends** will certainly benefit this growing community by offering convenience for the residents of Orchard Mesa.

The property in consideration is located at 2708 Highway 50, zoned H O. It currently is for sale by owner. The property includes a 914 square foot two bedroom, one bath house, a $12.5' \times 22.3'$ garage with concrete slab and a $20.2' \times 30.2'$ larger garage also on a concrete

slab. The house will be utilized as the main office to include retail pet supplies, greeting customers, office and storage. It is in sound condition and can easily be transformed for this usage. The 10' x 15' garage will be taken down and a 60' x 28' Kennel will be erected in its place. The Kennel will be constructed with materials such as concrete block and heavy insulation to minimize noise. A speaker system will be installed in the Kennel and soothing music will help relax the boarded pets and reduce background noise. The larger garage on the back of the property will be converted to the Grooming House. The majority of the cost of this project will include the renovation of the Grooming House, the construction of the Kennel and supplies for both.

There is easy access from Highway 50 northbound and a turn lane approximately 180' to the south of the property for the southbound traffic. Adjacent business owners include Orchard Mesa Liquors, located to the northwest at 2706 Highway 50, Plateau Service Station # 491 at 2712 Highway 50 to the southeast, Orchard Mesa Mini-Storage and a vacant lot border the northeast section of the property. Across Highway 50 is the United States Army Reserve Center, one residential property, and two commercial properties including a barber shop, beauty salon and several other small businesses. There are eight residential properties along Sherman Drive which are located on the north side of the street and six more along Dorthy Drive located on the east side of the street. **Your Best Friends Boarding Kennel** will be a valuable asset to this particular location by enhancing the small business district located on the Highway 50 corridor in Orchard Mesa.

The dimensions of the lot are 90' (S) x 129.06' (W) x 101.23' (N) x 171.41' (E). This calculates out to be 13916.57 sq. ft., roughly 0.32 acres. Approximately 60% of the property is already fenced with 8' chain link fence and a concrete block wall. The driveway is currently 40' wide; however once the Kennel is erected, the driveway will measure 22.7' feet. The American Boarding Kennel Association recommends one parking space be provided for the owner, one space for each groomer, one customer space for each groomer and a customer space for each ten animal enclosures. Two parking spaces will exist in the front of the property for entrance to the office and three parking spaces in back will access the Grooming House and the back of the Kennel. One Handicap parking space in the back will allow for easy entry to both the Grooming House and the Kennel. Traffic flow will be moderately low. Mornings and afternoons will be the busiest times of the day with pet drop-off and pick-up. There will be an estimated 6 - 10 customers being serviced each day. Operating hours will be from 8:00 a.m. to 5:00 p.m. weekdays and 8:00 a.m. to 12:00 p.m. on Saturdays. There will be one full time groomer employed.

A three foot by six foot wood sign will be located along the fence in the front of the property. Drought resistant, highway tolerant shrubs and plants will be planted along Highway 50 in front of the fence. Flowers, shrubs and potted plants around the outside of the Kennel and the Grooming House will give it a homey feeling. There are existing trees to provide ample shade and the grass exercise area will encompass the whole home-like atmosphere of the boarding facility. With the little house fronting Highway 50, it will be an inviting attraction for pet owners.

As with any business, location is one of the keys to success and this is a perfect site for this business. A working relationship with Orchard Mesa Veterinarian Clinic, less than one mile from this business, will ensure sick or injured animals care. **Your Best Friends Boarding Kennel and Grooming House** will benefit many pet owners on Orchard Mesa and throughout The Grand Valley. With a limited number of pet care facilities and a large population of pets, more boarding kennels are needed. As Grand Junction continues to grow, it is time to expand in Orchard Mesa with a professional pet care facility.

We, the undersigned, do not feel that a dog kennel and grooming business at 2708 Highway 50 is conducive to good business planning for this area of Orchard Mesa. We sign this in opposition to the issuance of a conditional use permit

Name	Business or individual
Ed E. Omes	Property owner. 2701 & 2703 Highway 50
L.D. Pa	- Unit A, 2701 Hwy 50, Branding Iron Lounge
Unindon Col	Unit B (front) 2701 Hwy 50, Landmark Real Estate Brokerage
Dreines	Unit B (north) 2701 Hwy 50, Sandi's Mustang Nails
To mintra	Unit B (west) 2701 Hwy 50. Whitener's Home Repairs
Burny &. R.	Unit B (south) 2701 Hwy 50, Orphan Annie's
Indu Riden	Unit C 2701 Hwy 50, Sunsational Tans
Barbara Kill	2703 Hwy 50, Clip 'n' Snip
naymark. Jon	2703 Hwy 50. Norma Jones Bookkeeping
////	
an i generation de fonden e solar o en la generation d'appe en entre d'appe en la solarité de la solarité de la	
Managanan (Managana) (Managana) (Managana) (Managana) (Managana) (Managana) (Managana) (Managana) (Managana) (M	
n der nadalisienen einen sollte ein sinderen ein gefticklichen ein die der Berneten einen sichten der Andre St	
a – sy ny na maana an amana amin'ny tana amin'ny tanàna kaominina dia kaominina dia kaominina dia kaominina dia	
annen Merena andara andar an anna an anna an anna an anna an anna an an	
. Sana analysis and a specific of the second second second second second second power in a 1999 sec	
na n	
an ann ann ann an an Arthur a bhainne chlainn an ann a' Albhainn an Arthur an Arthur an Arthur an Arthur an Art	

REVIEW COMMENTS

Page 1 of 2

FILE #CUP-96-152

TITLE HEADING: Your Best Friends Boarding & Grooming

7/3/96 <u>244-1656</u>

LOCATION: 2708 Highway 50

PETITIONER: Charlie Thibodeau

PETITIONER'S ADDRESS/TELEPHONE:

325 Pine Street Grand Junction, CO 81503 241-7663

STAFF REPRESENTATIVE:

Kristen Ashbeck

NOTE: THE PETITIONER IS REQUIRED TO SUBMIT FOUR (4) COPIES OF WRITTEN RESPONSE AND REVISED DRAWINGS ADDRESSING ALL REVIEW COMMENTS ON OR BEFORE 5:00 P.M., JULY 26, 1996.

CĽ	гу соммі	J NITY	DEVEL	OPME	NT				7/16/96		
Kri	isten Ashbec	k							244-143	3 7	
-	D 1	•		1 1		200	C C	1	(0	N + 1	000

1. Parking requirement is based on 1 space per 300 sf of grooming house (2 spaces) + 1 space per 200 sf of sales area + 1 space per 300 sf of office space in the existing building. Please provide square footages for retail sales and office areas.

- 2. All required parking spaces and driveway to them must be paved .
- 3. Provide a drawing of proposed sign showing size and lettering (if known).
- 4. Landscape requirement is approximately 1,015 sf which is met with existing yard area on site.

CITY DEVELOPMENT ENGINEER	7/16/96
Jody Kliska	244-1591

- 1. Transportation Capacity Payment is \$300.00
- 2. The Zoning & Development Code requires all required parking spaces and the circulation area to be paved. This includes the driveway approach to the highway.

CITY UTILITY ENGINEER	7/16/96
Trent Prall	244-1590
Diago contact Indi Romaro of the City Customer So	ruice Division at 244 1520 for information regarding

Please contact Jodi Romero of the City Customer Service Division at 244-1520 for information regarding sewer plant investment fees.

MESA COUNTY BUILDING DEPARTMENT

Bob Lee

The existing buildings must be made to comply to the Uniform Building Code for the intended uses. Handicapped access is required. Fire-walls will need to be added where exterior building walls are less than 20' to property lines. A separate building permit is required for each building. Need to allow 10-15 days for the permit application process.

CUP-96-152 / REVIEW COMMENTS / page 2 of 2

TO DATE, NO COMMENTS RECEIVED FROM:

City Attorney Colorado Department of Transportation

COLORADO DEPARTMENT OF TH STATE HIGHWAY ACCESS PER	D = 1/2 = 1 = -0.3/32/02
THE PERMITTEE;	APPLICANT:
James & Bonnie Karp 101 Canary Curt Grand Junction, CO 81503	Chaele Thibodeau 325 Pine Street Grand Junction, CO 81503
The access shall be constructed, maintained an including the State Highway Access Code and authority if at any time the permitted access and of advance warning and construction signs, flash construction within State right-of-way in conf DEVICES, Part VI. The issuing authority, the Dep harmless against any action for personal injury o	Chaele Thibodeau - (970) 241-7663 use an access to the state highway at the location noted below. Ind used in accordance with the terms and conditions of this permit, at listed attachments. This permit may be revoked by the issuing its use violate any of the terms and conditions of this permit. The use hers, barricades and flaggers are required at all times during access formance with the MANUAL ON UNIFORM TRAFFIC CONTROL artment and their duly appointed agents and employees shall be held or property damage sustained by reason of the exercise of the permit.
LOCATION: On the north side of State Hi Mile Post 33; 2708 Hwy 50.	ghway 50, a distance of 4785 feet east from
ACCESS TO PROVIDE SERVICE TO: Specialty Retail Center (2280	PERCENT Sq Ft) 100.00 %
OTHER TERMS AND CONDITIONS:	
SEE ATTACHED SHEET(S) FOR TER	MS AND CONDITIONS
	WP 1996-157
MUNICIPALITY OR COUNTY APPROVAL	
Required only when the appropriate local author	rity retains issuing authority.
	te Title
Upon the signing of this permit the permittee agree herein. All construction shall be completed in an ex	s to the terms and conditions and referenced attachments contained peditious and safe manner and shall be finished within 45 days from in accordance with the terms and conditions of the permit prior to n Smith
at least 48 hours prior to commencing construct	ion within the State Highway right-of-way.
The person signing as the permittee must be the ov access and have full authority to accept the permit	wner or legal representative of the property served by the permitted and all it's terms and conditions.
Permittee (X) Donnie Kory	Date <u>13-31-96</u>
This permit is not valid until signed by a duly au DEPARTMENT OF TRANSPORTATION, STATE	
	ate <u>1277</u> Title <u>Access Coordinator</u> (Date of issue)
COPY DISTRIBUTION: Required; Make copies as n 1. District (Original) Local Authority 2. Applicant MTCE Patrol 3. Staff ROW	

The following paragraph are pertinent shlights of the State Highway Access Code, see are provided for your convenience but do not alleviate compliance with an sections of the Access Code. A copy of the State Highway Access Code is available from your local issuing authority (local government) or the Colorado Department of Transportation (Department). When this permit was issued, the issuing authority made its decision based in part on information submitted by the applicant, on the access category which is assigned to the highway, what alternative access to other public roads and streets is available, and safety and design standards. Changes in use or design not approved by the permit or the issuing authority may cause the revocation or suspension of the permit.

Appeals

- 1. Should the permittee or applicant chose to object to any of the terms or conditions of the permit placed therein by the Department, an appeal must be filed with the Colorado Transportation Commission within 60 days of transmittal of the permit for permittee signature. The request for the hearing shall be filed in writing and submitted to the Colorado Transportation Commission, 4201 East Arkansas Avenue, Denver, Colorado 80222. The request shall include reasons for the appeal and may include recommendations by the permittee or applicant that would be acceptable to him.
- 2. The Department may consider any objections and requested revisions at the request of the applicant or permittee. If agreement is reached, the Department, with the approval of the local issuing authority (if applicable), may revise the permit accordingly, or issue a new permit, or require the applicant to submit a new application for reconsideration. Changes in the original application, proposed design or access use will normally require submittal of a new application.
- 3. Regardless of any communications, meetings, or negotiations with the Department regarding revisions and objections to the permit, if the permittee or applicant wishes to appeal the Department's decision to the Commission, the appeal must be brought to the Commission within 60 days of transmittal of the permit.
- 4. Any appeal by the applicant or permittee of action by the local issuing authority when it is the appropriate local authority (under subsection 2.4), shall be filed with the local authority and be consistent with the appeal procedures of the local authority.
- 5. If the final action is not further appealed, the Department or local authority may record the decision with the County Clerk and Recorder.

II Construction standards and requirements

- 1. The access must be under construction within one year of the permit date. However, under certain conditions a one year time extension may be granted if requested in writing prior to permit expiration.
- 2. The applicant shall notify the office specified on the permit at least 48 hours prior to construction. A copy of the permit shall be available for review at the construction site. Inspections will be made during construction.
- 3. The access construction within highway right-of-way must be completed within 45 days.
- 4. It is the responsibility of the permittee to complete the construction of the access according to the terms and conditions of the permit. If the permittee wishes to use the access prior to completion, arrangements must be approved by the issuing authority and Department and included on the permit. The Department or issuing authority may order a halt to any unauthorized use of the access. Reconstruction or improvements to the access may be required when the permittee has failed to meet required specifications of design or materials. If any construction element fails within two years due to improper construction or material specifications, the permittee is responsible for all repairs.
- 5. In the event it becomes necessary to remove any right-of-way fence, the posts on either side of the access shall be securely braced with an approved end post before the fence is cut to prevent any slacking of the remaining fence. All posts and wire removed are Department property and shall be turned over to a representative of the Department.
- 6. A copy of the permit shall be available for review at the construction site. If necessary; minor changes and additions shall be ordered by the Department or local authority field inspector to meet unanticipated site conditions.
- 7. The access shall be constructed and maintained in a manner that shall not cause water to enter onto the roadway, and shall not interfere with the drainage system in the right-of-way.
- 8. Where necessary to remove, relocate, or repair a traffic control device or public or private utilities for the construction of a permitted access, the work shall be accomplished by the permittee without cost to the Department or issuing authority, and at the direction of the Department or utility company. Any damage to the state highway or other public right-of-way beyond that which is allowed in the permit shall be repaired immediately.
- 9. Adequate advance warning is required at all times during access construction, in conformance with the Manual on Uniform Traffic Control Devices for Streets and Highways. This may include the use of signs, flashers, barricades and flaggers. This is also required by section 42-4-501,C.R.S. as amended. The issuing authority, the Department and their duly appointed agents and employees shall be held harmless against any action for personal injury or property damage sustained by reason of the exercise of the permit.

III Changes in use and violations

- 1. If there are changes in the use of the access, the access permit-issuing authority must be notified of the change. A change in
- property use which makes the existing access design or use in non-conformance with the Access Code or the terms and conditions of the permit, may require the reconstruction or relocation of the access. Examples of changes in access use are; an increase in vehicular volume by 20 percent, or an increase by 20 percent of a directional characteristic such as a left turn. The issuing authority will review the original permit; it may decide it is adequate or request that you apply for a new permit.
- 2. All terms and conditions of the permit are binding upon all assigns, successors-in-interest and heirs.
- 3. When a permitted driveway is constructed or used in violation of the Access Code, the local government or Department may obtain a court order to halt the violation. Such access permits may be revoked by the issuing authority.

IV Further information

ينغونون. موجود در

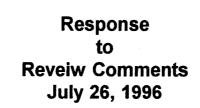
- 1. When the permit holder wishes to make improvements to an existing legal access, he shall make his request by filing a completed permit application form with the issuing authority. The issuing authority may take action only on the request for improvement. Denial does not revoke the existing access.
- 2. The permittee, his heirs, successors-in-interest, and assigns, of the property serviced by the access shall be responsible for meeting the terms and conditions of the permit and the removal or clearance of snow or ice upon the access even though deposited on the access in the course of Department snow removal operations. The Department shall maintain in unincorporated areas the highway drainage system, including those culverts under the access which are part of that system within the right-of-way.
- 3. The issue date of the permit is the date the Department representative signs the permit which is after the permittee has returned the permit signed and paid any required fees.
- 4. The Department may, when necessary for the improved safety and operation of the roadway, rebuild, modify, remove, or redesign the highway including any auxiliary lane.
- 5. Any driveway, whether constructed before, on, or after June 30, 1979, may be required by the Department, with written concurrence of the appropriate local authority, to be reconstructed or relocated to conform to the Access Code, either at the property owner's expense if the reconstruction or relocation is necessitated by a change in the use of the property which results in a change in the type of driveway operation; or at the expense of the Department if the reconstruction or relocation is necessitated by changes in road or traffic conditions. The necessity for the relocation or reconstruction shall be determined by reference to the standards set forth in the Access Code.

DATE: July 24, 1996 ACCESS PERMIT NUMBER 396151 - SHEET 2 ISSUED TO: James & Bonnie Karp

۴

TERMS AND CONDITIONS

- 1. Access is permitted as constructed.
- 2. This permitted access is only for the use and purpose stated in the Application and Permit.



Petitioner: Address:	Charle' Thibodeau 325 Pine Street			g : Your Best Friends K ennel & Grooming House
Telephone:	Grand Junction, CO 81503 (970) 241-7663	Locat	tion :	2708 Highway 50 Grand Junction, CO 81503
Staff Repres	entative : Kristen Ashbeck	File	#CUF	P-96-152

The house fronting Highway 50 will incorporate both office space and retail sales. The square footage of the office space is approximately 170 feet while retail sales will encompass just under 180 square foot.

In Response to	City Community Development Kristen Ashbeck Re: Parking Requirements		
	Spaces	<u>Sq. Ft.</u>	
	2	600	Grooming House
	1	170	Office Space
	1	180	Retail Sales
Total Spaces	4		

As detailed on the Site Plan, there will be three parking spaces servicing the Grooming House. One parking space is currently concrete driveway and will remain as such, located along the west side of the existing building. Finally, there will be one parking space in the front of the house bordering Highway 50 for a total of five parking spaces.

In Response to	City Development Engineer
	Jody Kliska
	Re: Paving Requirements

The entire driveway and parking areas will be paved with asphalt as detailed on the Site Plan.

In Response to City Utility Engineer Trent Prall Re: Sewer Plant Investment Fees

Jody Romero of the City Customer Service Division researched the property and deduced it would fall into a Residential 1 rating. The fee required for Residential 1 is \$750.00. However, this one time fee was previoulsy paid on the property located at 2708 Highway 50.

In Response to Mesa County Building Department Bob Lee Re: Fire walls & Handicap Access


A fire wall will be placed in the existing building along the east side of the property since it is less than 20 feet to property lines. It will be reconstructed with 5/8" Type X Drywall and refinished. The north and east walls of the grooming house will also be constructed with fire walls.

The handicap entrance will emerge from the existing building from the west side. An access ramp will service those needing assistance.

Regarding Colorado Department of Transportation Charles I. Dunn Re: Access Permit

Approval of the State Highway Access Permit Number 396151 was approved July 24, 1996 under the following terms and conditions:

- 1. Access is permited as constructed.
- 2. This permitted access is only for the use and purpose stated in the Application and Permit.



NDTES:

- 1. Sign to be constructed with plywood to include a metal overlay to illuminate lettering.
- 2. 4"X4" treated lumber will be used for verticles.
- 3. 4"X4" lumber will be placed into ground no less than 2', then concrete placed around.
- 3. See attached site plan for location of sign.

÷

FILE: CUP 96-152

DATE: July 30, 1996

REQUEST: Conditional Use Permit - Kennel

LOCATION: 2708 U.S. Highway 50

APPLICANT: Charle' Thibodeau

STAFF: Kristen Ashbeck

EXISTING LAND USE: Vacant Residence and Two Garages

PROPOSED LAND USE: Pet Boarding Kennel and Grooming House

SURROUNDING LAND USE:

NORTH: Commercial - B&J Mini Storage SOUTH: U.S. Army Reserve Center EAST: Commercial - Plateau Service Station WEST: Commercial - Orchard Mesa Liquors

EXISTING ZONING: Highway Oriented (H.O.)

SURROUNDING ZONING: All H.O.

RELATIONSHIP TO COMPREHENSIVE PLAN

This project is consistent with the Orchard Mesa Neighborhood Plan which indicates future land use of this area to be Highway Commercial.

STAFF ANALYSIS

Project Description. The applicant is proposing to convert an existing residence and site into a commercial pet kennel and grooming house. The existing site has a small vacant single family residence and two detached garages. The applicant proposes to remodel and utilize the existing house for a small office and retail space and demolish the smaller garage in order to construct an addition to the residence that will serve as the boarding kennel. The second existing garage at the rear of the property will be converted into a grooming house.

Access/Parking. The site will be accessed from the existing single driveway on Highway 50. An access permit for a change in use of the driveway has been approved by the Colorado Department of Transportation (CDOT). CDOT did not require any modifications to the driveway.

PC 8/6/96 Approved subject to staff recommundation

CUP 96-152/ July 30, 1996 / page 2

An increase in traffic from the site is anticipated due to the change in use from residential to commercial. A Transportation Capacity Payment in the amount of \$300.00 is required prior to issuing a Planning Clearance for a Building Permit.

A total of four parking spaces are required based on the proposed square footage of office, grooming house, and retail sales. Three of these spaces are to be provided next to the proposed grooming house and the other near the office/sales. As required by the Zoning and Development Code, all of the parking spaces, including the driveway accessing them must be paved. The applicant has complied with this requirement.

Drainage. By proposing to pave the circulation and parking areas as required above, and increasing the size of the building area, stormwater drainage from the site will increase significantly. The applicant has not yet provided grading and drainage information for the site. This will be required and must be approved by the City Development Engineer prior to issuing a Planning Clearance for a Building Permit.

Signage. The applicant is proposing one low (7 feet), 24-square foot illuminated sign placed along the frontage of the property. This is well within the sign allowance for the site.

Findings of Review. Section 4-8-1 of the Zoning and Development Code outlines criteria by which a Conditional Use Permit Shall be reviewed. Following are those most relevant to this project.

Compatible with Adjacent Uses. This proposed service business is generally compatible with the adjacent commercial retail uses. The type, design, and orientation of the building proposed for the kennel (masonry block) will help mitigate negative impacts such as noise on adjacent properties.

Sufficient Design Features. The applicant is proposing sufficient and improved design features including paved parking, enhanced landscaping, and upgraded buildings.

Use is Necessary/Desirable. The narrative provided by the applicant suggests that there is a need for additional commercial kennel space in the community, particularly Orchard Mesa.

Adequate Public Services Exist. All public services are already available to the site.

Use Conforms to Adopted Plans, Policies and Requirements. As previously stated, the proposed use generally conforms to the adopted Orchard Mesa Neighborhood Plan. All requirements for parking, driveway, landscaping and signs for the project have been met with the exception of drainage. A detailed grading and drainage plan is required prior to issuing a Planning Clearance.

STAFF RECOMMENDATION: Approval of the Conditional Use Permit for a pet kennel and grooming house subject to the approval of a grading and drainage plan for the site by the City Development Engineer prior to issuing a Planning Clearance for a Building Permit.

SUGGESTED PLANNING COMMISSION MOTION: Mr. Chairman, on item CUP 96-152, I move that we approve the Conditional Use Permit for a pet kennel and grooming house to be located at 2708 Highway 50 subject to the staff recommendation.

August 7, 1996



Grand Junction Community Development Department Planning • Zoning • Code Enforcement 250 North Fifth Street Grand Junction, Colorado 81501-2668 (970) 244-1430 FAX (970) 244-1599

Charle' Thibodeau 325 Pine Street Grand Junction, Colorado 81503

RE: CUP 96-152 Pet Kennel & Grooming House

Dear Charle',

As you are aware, the Grand Junction Planning Commission approved the Conditional Use Permit for operation of a pet kennel and grooming house (to be known as "Your Best Friends Boarding & Grooming) on the property located at 2708 US Highway 50 (tax parcel number 2945-252-00-011). The approval is subject to the approval of a grading and drainage plan for the site by the City Engineer prior to issuing a Planning Clearance for a Building Permit. In addition to this requirement, the following must also be met prior to issuing a Planning Clearance:

1) Provide a copy of the approved access permit from CDOT; and

2) Payment of the Transportation Capacity Payment (TCP) in the amount of \$300.00.

Also, for your information, section 4-6-2 F. of the Zoning and Development Code states "Developments and uses allowed pursuant to a conditional use permit shall be developed or established in accordance with the approved development schedule, or within one year of the date of approval if no development schedule is established. Failure to so develop or establish such development or uses accordingly shall be sufficient to revoke the permit."

Please call you have any questions regarding this Conditional Use Permit.

Sincerely,

Kristen Ashbeck Planner

31

									1			
i	DRAINA	AGE ANA	ALYSIS									
	Total Lo	ot Area	13,918.2	20	Sq. Ft.	0.320	Acres	2 Vear	100 Yea	New York Street		
			VENT dewalk 8		vement 12038.2	1880	0.043	Percent	0.95	C factor	C factor	
				Compos 2 Year 0.474	100 Yea							
			dewalk &				0.179	Percent 0.559		oil C factor 0.97	C factor	
				Compos 2 Year 0.707	100 Yea							
	Assume	total de	tention									
			12 x Area 12 x 13,9		.736 =	1716.33	3	Cu. Ft.				
	Assume	Retentio	on of 2 Y	ear stori	n - 24 h	our						·.
	Pre-D	evelopm	ent									-
			12 x Area 12 x 13,9		.474=	385.07	Cu. Ft.					
	Post-[Developr	nent									
			12 x Area 12 x 13,9		.707=	574.33	Cu. Ft.					
	Reten	ition										
			retained passed t		189.25 385.074		Cu. Ft.					
	Weir s	size										
		Q = CLH Where:	1^3/2 C = 2.70	; Q = Ci	4; L = le	ngth; H	= 0.2					
	1				? (assun	ned 5 Mi	n.); A =	13, 918.2	20/43560) = 0.32 •	•	
	i	L = Q/C*	H^3/2 =	(0.753	Ft. =	9.03	Inches		A WILL	NAM R. BOD REGISTERIE	
	Assume	Retentio	on of 100	Year st	orm - 24	hour				1 Lung		
	Pre-Do	evelopm	ent							STATUS AND	AF CHER STREET	Depart

ъ., ъ.

V=2.01/12 x Area x C V=2.01/12 x 13,918.20 x .512= 1192.67 Cu. Ft.

Post-Development

V=2.01/12 x Area x C V=2.01/12 x 13,918.20 x .736= 1716.33 Cu. Ft.

Retention

Volume retained = 523.67 Cu. Ft. Volume passed thru = 1192.6683 Cu. Ft.

Weir size

Q = CLH³/2 Where: C = 2.70; Q = CiA; L = length; H = 0.2

Q = CxixA Where: C = 0.512; I = 4.68 (assumed 5 Min.); A = 13, 918.20/43560 = 0.32 Q = 0.766 cfs

L = Q/C*H^3/2 = 3.170 Ft. = 3'2"

Recommend a pond be constructed of 524 Cu. Ft. capacity. The dimensions of 23' X 23' and 1 foot deep. A weir be constructed at the top 1 foot from the bottom elevation. The top of the retaining wall bank to be 6 inches higher or 1.5 from bottom of pond. A 2" PVC gated pipe be placed to drain the pond after the storm passes.



POSTING OF PUBLIC NOTICE SIGNS

The posting of the Public Notice Sign is to make the public aware of development proposals. The requirement and procedure for public notice sign posting are required by the City of Grand Junction Zoning and Development Code.

To expedite the posting of public notice signs the following procedure list has been prepared to help the petitioner in posting the required signs on their properties.

- 1. All petitioners/representatives will receive a copy of the Development Review Schedule for the month advising them of the date by which the sign needs to be posted. IF THE SIGN HAS NOT BEEN PICKED UP AND POSTED BY THE REQUIRED DATE, THE PROJECT WILL NOT BE SCHEDULED FOR THE PUBLIC HEARING.
- 2. A deposit of \$50.00 per sign is required at the time the sign is picked up.
- 3. You must call for utility locates before posting the sign. Mark the location where you wish to place the sign and call 1-800-922-1987. You must allow two (2) full working days after the call is placed for the locates to be performed.
 - Sign(s) shall be posted in a location, position and direction so that:
 - a. It is accessible and readable, and

4.

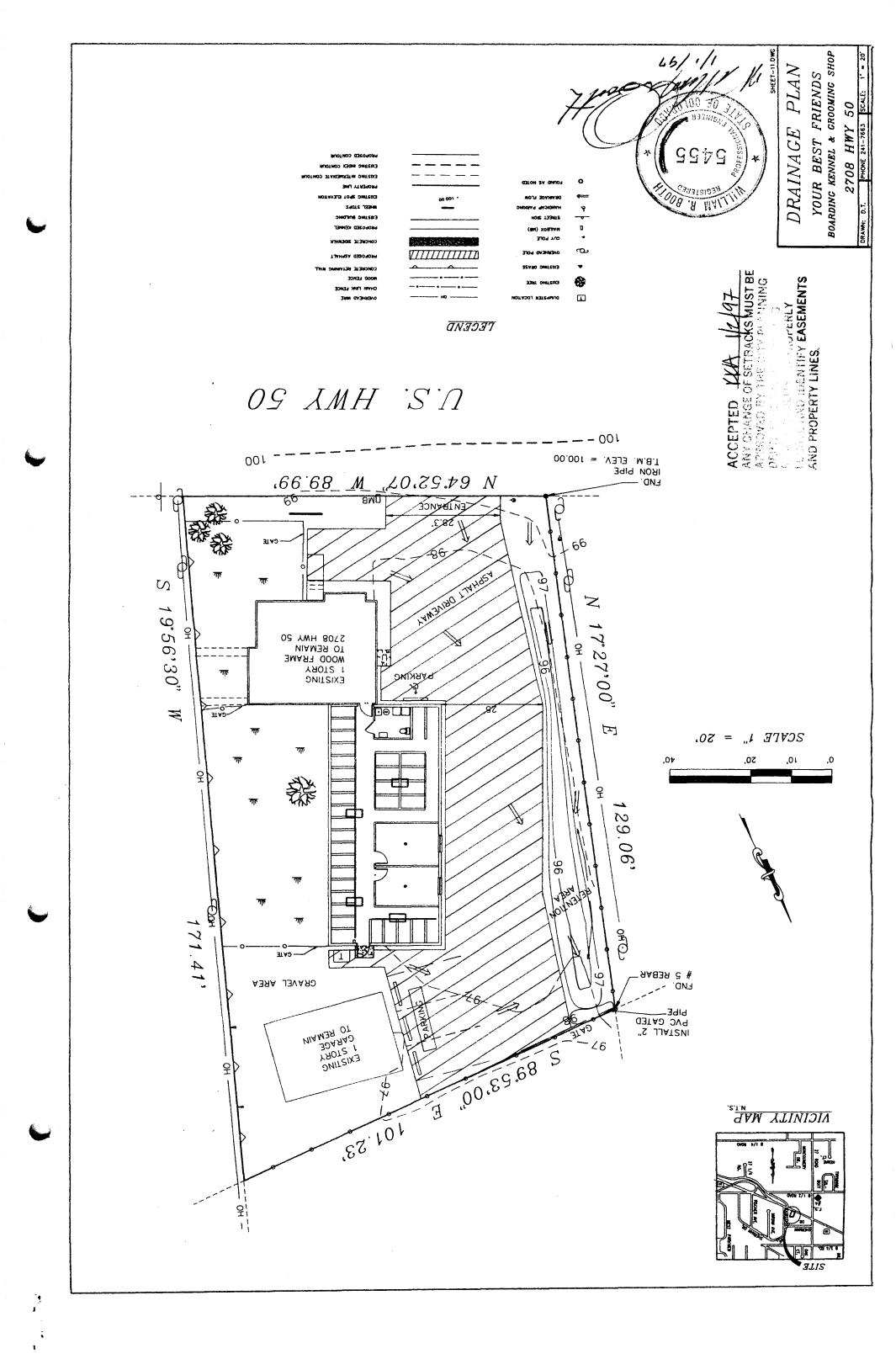
- b. It may be easily seen by passing motorists and pedestrians.
- 5. Sign(s) MUST be posted at least **10 days** before the Planning Commission hearing date and, if applicable, shall stay posted until after the City Council Hearing(s).
- 6. After the Public Hearing(s) the sign(s) must be taken down and returned to the Community Development Department within FIVE (5) working days to receive a full refund of the sign deposit. For each working day thereafter the petitioner will be charged a \$5.00 late fee. After eight working days Community Development Department staff will retrieve the sign and the sign deposit will be forfeited in its' entirety.

The Community Development Department staff will field check the property to ensure proper posting of the sign. If the sign is not posted, or is not in an appropriate place, the item will be pulled from the public hearing agenda.

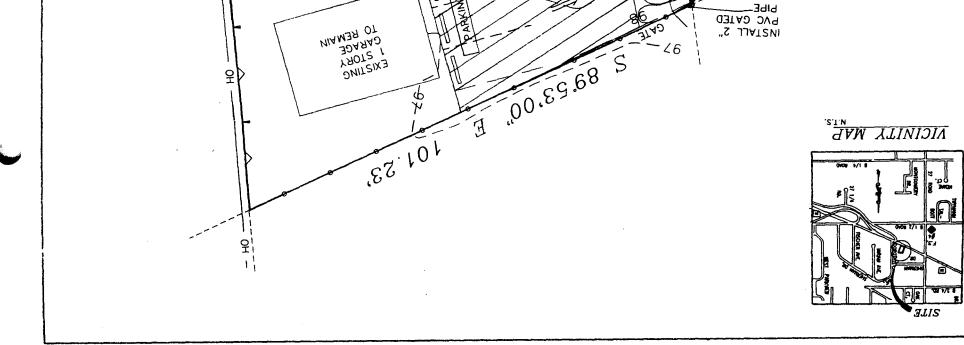
I have read the above information and agree to its terms and conditions.

SIGNATURE		DATE	
FILE #/NAME CUP-	96-152	RECEIPT #	4319
PETITIONER/REPRESENTATI	E: Denis Thib	Caeau PHONE	#
DATE OF HEARING:	8-6-96	POST SIGN(S) BY:7-26	-96
DATE SIGN(S) PICKED-UP	7-19-96	RETURN SIGN(S) BY: 8-13	3-94
DATE SIGN(S) RETURNED	8-12-94	RECEIVED BY:	m
			•

V#40006671



YOUR BEST FRIENDS BOARDING KENNEL & CROOMING SHOP 45/ 1/1 PLAN50 **N3**374 DRAINAGE 2708 HWY G PUOTHOD 038 EXALUNC INDEX CONLO ONUSDO **GGLON** 38318103 008 00 00 A MAN ۶ ۵ പ ANY CHANGE OF SETBACKS MUST BE APPROVED TY THE CITE PLANNING CITEMAN IS CITEMAN IS LUCATE AND IDENTIFY EASEMENTS AND PROPERTY LINES. 03504034 €} 94 Ξ **TECEND** ACCEPTED LANY CHANGE OF S ANY CHANGE OF S APPROVED TATUR OS XMH 'S'N BOLC ----001 1.8.W ELEV = 100.00 IRON PIPE 100 "20.25.79 N .66[.]68__M - 'ONJ 60 BMD ENIBUNCE þ ,5:80 ∬ \ 3TA0 66 , 6 7 Ø \mathbf{V} 1 ANM 30180 Z 19.56'30" 17°27'00" £ EXISTINC 1 STORY WOOD FRAME TO REMAIN 2708 HWY 50 오 SPACIE Je Ą <u>түр</u> DOLL W 日 a $2CVTE 1_{\mu} = 50.$,01 50, 10, ,0 오 器 11 오 W 129.06' ഥ -96 4834 þ 171.41 OFO PIJ 2 31 VO - 9A839 č ***** 76



÷

. . . .

GRAVEL AREA

'ONJ

CERTIFICATE OF OCCUPANCY

BUILDING DEPARTMENT CITY OF GRAND JUNCTION (OR MESA COUNTY)

PERMIT #58685	DATE
PERMISSION IS HEREBY GRANTED TO Chaele Thibedeax	ТО ОССИРҮ ТНЕ
2708 Hwy 50	
BUILDING SITUATED AT 2708 Hwy 50	
LOT BLOCK FILING SUBDIVISION	
TAX SCHEDULE NUMBER 2943-252-11-041	•
Pet Boarding Facility FOR THE FOLLOWING PURPOSE:	
FOR THE FULLOWING FURTOSE	

THE CRITIEICATE ISSUED IN CONFORMITY TO SECTION 307, UNIFORM BUILDING CODE

INSPECTOR Mede CITY PLANNING

May 22, 1998

Kennel

Charle' and Denis Thibodeau 2708 US Highway 50 Grand Junction, CO 81503 City of Grand Junction, Colorado 250 North Fifth Street 81501-2668 FAX:(970)244-1599

Re: Drainage facilities Located at 2708 US Highway 50

Dear Mr. Thibodeau:

At your request I visited your site on Thursday May 7, 1998 at 9:00 A.M. and I have reviewed the City's file concerning the above referenced property.

A conditional use application for the property as a dog boarding and grooming business was approved on 8-6-1996 at the City of Grand Junction Planning Commission Meeting. As part of the approval Kristin Ashbeck, the assigned planner, recommended that as a condition of approval all of the storm water was to be retained on the site. The planning Commission adopted that recommendation. You represented to the planning commission that storm water drainage issues would be resolved. William R. Booth PE submitted drainage calculations and a site plan for the site.

In reviewing the drainage calculations, it appears that the retention pond is designed to retain the developed storm water flows that resulted from the addition of the new paving and the new structure. The drainage report is incomplete in that it does not address storm water from Highway 50 that enters your property at the south east corner. The site plan shows that the pond was to be constructed with a pipe to drain the pond after the storm event had passed. The pond was also to be constructed with a weir 3' 2" wide. The need for the weir was not explained in the drainage report but it is assumed it was to provide a controlled over flow from the pond to the properties to the north. You informed me that the drain pipe was removed by the property owner to the north and the weir was not constructed.

The issue of what to do with the storm water that is entering your site at the SE corner, from US Highway 50 should have been addressed by your engineer in accordance with chapter 8 of the City's Stormwater Management Manual. An option might be to construct a berm along the south property line to channel the storm water that has historically passed over your property and traveled to the north. The problem is that this would alter the historic path of the storm water forcing it to travel through the new detention pond. This would require an easement for the redirected storm water to travel to the north across the adjacent property. It appears that some of this offsite water from US Highway 50 historically passed along your east property line and flowed to the property to the north at the north east property corner.

The property owners to the north are only required to accept the storm water from your site that has entered their property at the historic rates and at historic locations, unless an easement is of record or can be obtained to alter the discharge location. This needs to be detailed in the drainage report and included in the design of the storm water management system for your property. This has not been completed in enough detail to answer these questions.

Our office is available to discuss the drainage issues for your site.

Sincerely,


mike Best

Mike Best Sr. Engineering Technician

cc Jody Kliska Don Newton Kristen Ashbeck File # CUP

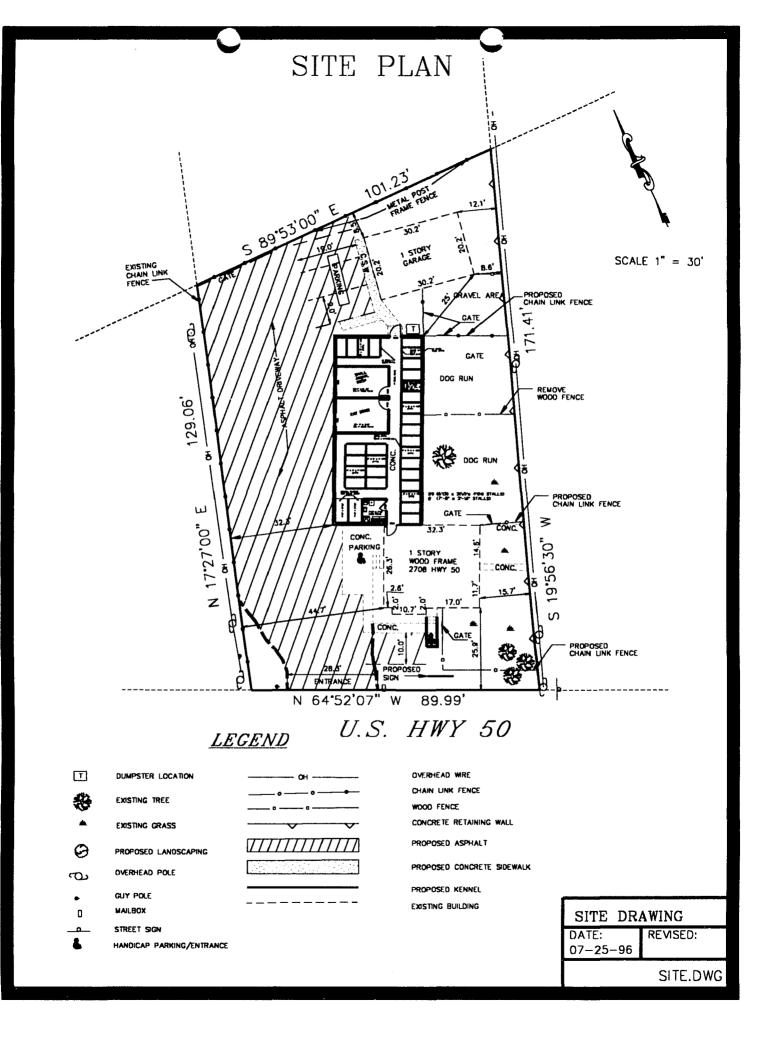
TYPE LEGAL DESCRIPTION(S) BELOW, USING ADDITIONAL SHEETS AS NECESSARY. USE SINGLE SPACING WITH A ONE INCH MARGIN ON EACH SIDE.

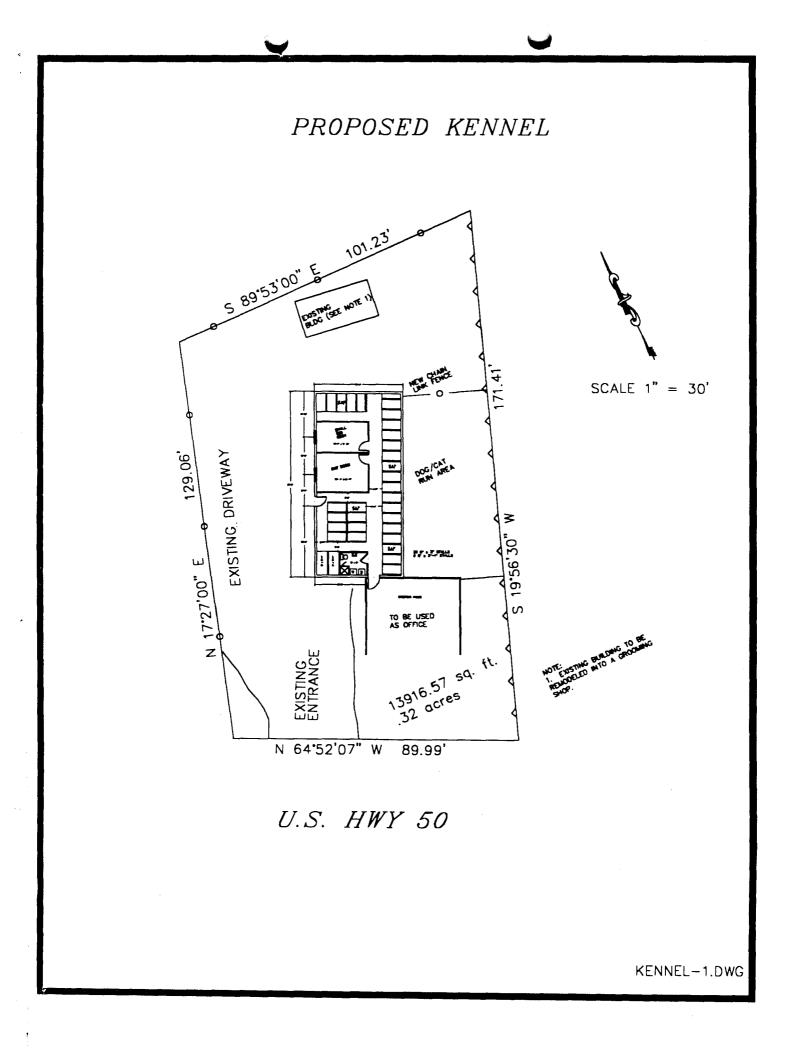
That part of the SW 1/4 SW 1/4 NW 1/4 of Section 25, Township 1 South, Range 1 West of the Ute Meridian lying Northerly of the right of way of U.S. Highway 50; EXCEPT beginning at the Northeast Corner of the SW 1/4 SW 1/4 NW 1/4 of said Section 25; thence South 237 feet to the Northerly right of way line of U.S. Highway 50; thence Northwesterly along said right of way line 180 feet; thence Northeasterly to a point on the North line of the SW 1/4 SW 1/4 NW 1/4 of said Section 25 that is 105 feet West of the point of beginning; thence East 105 feet to the point of beginning; EXCEPT beginning at the Southeast Corner of Lot 4 in Block 2 of Artesia Heights; thence West 208.4 feet to the right of way line of U.S. Highway 50; thence Southeasterly along said right of way line 180.3 feet; thence North 30°13' East 87.5 feet to the point of beginning; Except beginning at the Northwest Corner of Lot 5 in Block 2 of Artesia Heights Subdivision; thence South 89°53' East 136.0 feet; thence South 17°27' West 270.81 feet to the Northerly right of way of U.S. Highway 50; thence along said right of way North 64°53' West 110.0 feet; thence North 30°10' East 88.65 feet; thence North 00°07' East 135.3 feet to the point of beginning.

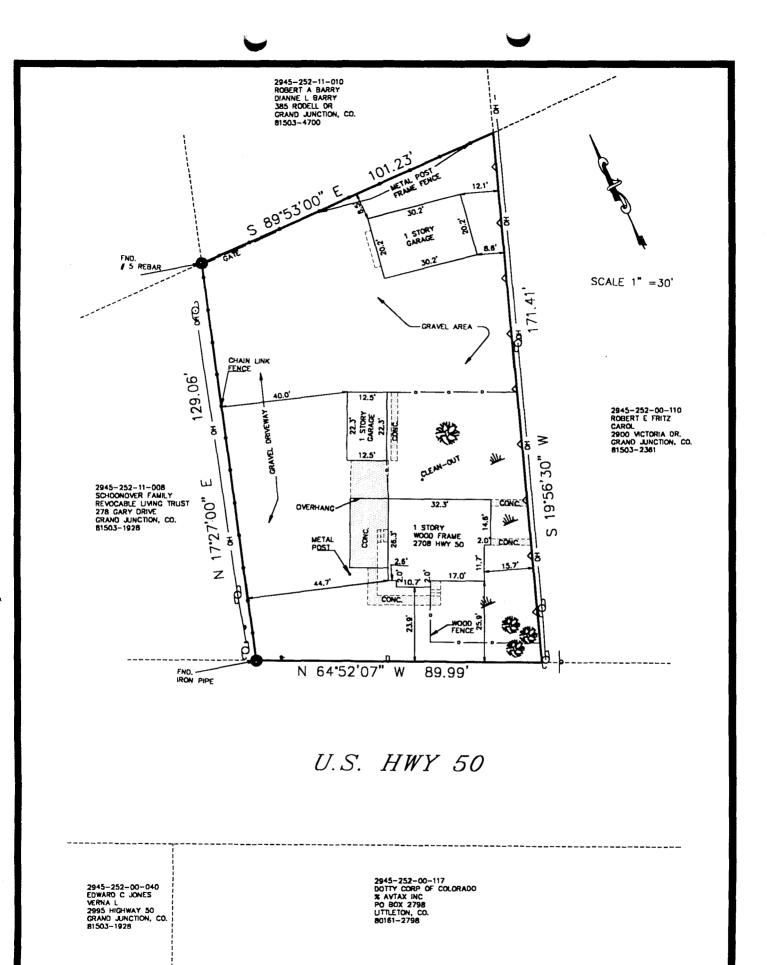


NÎ

CUP 96-152 CONDITIONAL USE PERMIT - KENNEL 2708 US HIGHWAY 50







KENNEL.DWG

