REPLAT OF LOTS 3 THRU IO OF BLOCK 5 OF THE FIRST ADDITION TO MONUMENT MEADOWS SUBDIVISION


RESOLUTION

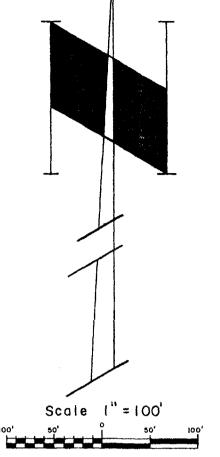
WHEREAS, Howard Jensen and Avanell Jensen dedicated easements for utilities, irrigation, and drainage in the Plat and Dedication of First Addition To Monument Meadows Subdivision; and

WHEREAS, Howard Jensen and Avanell Jensen replatted a portion of the same property as Replat Of Lots 3 Thru 10 Of Block 5 Of The First Addition To Monument Meadows Subdivision, wherein utility, irrigation and drainage easements were dedicated to the Public forever; and

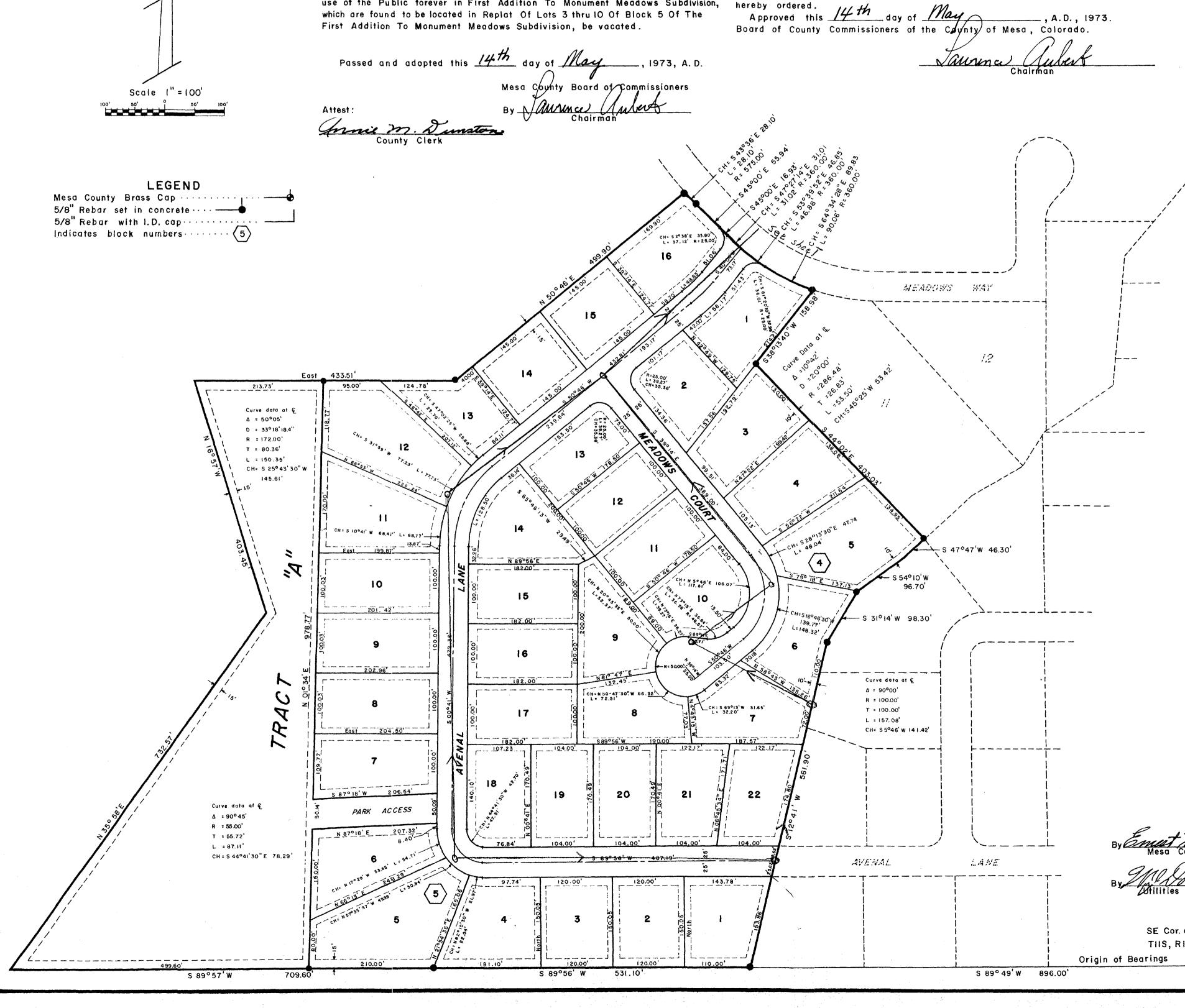
WHEREAS, the easements dedicated in First Addition To Monument Meadows Subdivision have never been opened or used by the public; and WHEREAS, a vacation of those easements in First Addition To Monument Meadows Subdivision which are located in the aforementioned replat will not deprive anyone of use, exercise, or enjoyment of benefits;

NOW THEREFORE, BE IT RESOLVED BY THE BOARD OF COUNTY COMMISSIONERS OF MESA COUNTY: That the easements dedicated to the use of the Public forever in First Addition To Monument Meadows Subdivision, which are found to be located in Replat Of Lots 3 thru 10 Of Block 5 Of The First Addition To Monument Meadows Subdivision, be vacated.









EASEMENTS

A 15' utility, irrigation and drainage easement located along all lot fronts, and a 20' utility, irrigation and drainage easement located along all lot lines apportioned equally in abutting properties.

CERTIFICATE OF VACATION

Due to the convenience and access needs of the public being adequately served by the platting of public land and rights of way as shown hereon, the vacation of certain public rights of way located within this subdivision is hereby ordered.

KNOW ALL MEN BY THESE PRESENTS:

That the undersigned, Howard Jensen and Avanell Jensen are the owners of Lots 3 thru 10 of Block 5 of the First Addition to Monument Meadows Subdivision, a Subdivision situated in the County of Mesa, State of Colorado, and lying in a part of the Southeast 1/4 of Section 26, Township Il South, Range IOI West, 6th Principal Meridian as shown on the Plat filed on Page 18 of Book Il of the records of the Mesa County Recorder;

That said owners have caused the said real property to be laid out and surveyed as Replat of Lots 3 thru 10 of Block 5 of the First Addition to Monument Meadows Subdivision, a Subdivision of a part of the County of Mesa;

That said owners do hereby dedicate and set apart all of the streets and roads as shown hereon to the use of the public forever and hereby dedicate those portions of said real property which are labeled as utility easements on the accompanying plat as easements for the installation and maintenance of such utilities as telephone and electric lines, poles and cables, storm and sanitary sewer mains, water mains, gas pipe lines, and those portions of said real property which are labeled as Irrigation easements on the accompanying plat as easements for the installation and maintenance of irrigation ditches, flumes and conduits;

That all expenses for installation of utilities or ditches referred to above, for grading or landscaping and for street graveling or improvements shall be financed by the seller or purchaser-- not the County of Mesa.

	CLERK	AND	RECOF
STATE OF COLORADO)) COUNTY OF MESA)	S.S.	Rec	ETTION
I hereby certify f Max 14, Clerk and Record	that this , A.D. , 19		
رOu	JNTY P	LANN	ING CO

Approved	this 8th day a	of	May	
	Mesa, Colorado.		1	

	BOARD OF	COUNTY	COMN
Approved	this 14th day of	May	
	Mesa, Colorado .	J	

IN WITNESS WHEREOF, said Howard Jensen and Avanell Jensen have caused their names to be hereunto subscribed this 7th day of MAY A.D. 1973. Avarell Jensen -0-0-C 18110 STATE OF COLORADO)) S.S. COUNTY OF MESA The foregoing instrument was acknowleged before me this _____ day of _____,A.D., 1973, by Howard Jensen and Avanell Jensen. My Commission expires June 28, 1975 Witness my hand and official seal. RDER'S CERTIFICATE #1046624 filed in my office at <u>1210</u> o'clock <u>P.M.</u>, recorded in Plat Book No. <u>11</u> Page <u>78</u> Deputy_ Fees 10.00 OMMISSION CERTIFICATE , A.D., 197/3 (County Planning Commission of the - Alland MISSIONE/RS' CERTIFICATE ..., A.D., 1973. Board of County Commissioners of the - Jaurence Juliet SURVEYOR'S CERTIFICATE I William S. Benson do hereby certify that the accompanying plat of Replat of Lots 3 thru 10 of Block 5 of the First Addition to Monument Meadows Subdivision, a Subdivision of a part of the County of Mesa, has been prepared under my direction, and accurately represents a field survey of same. William & Genson Registered Land Surveyor No. 6752 Approved for content and form only and not to the accuracy of surveys, calculations, or drafting. Pursuant to C.R.S. 1963, 136-2-2 as amended By Mesa County Surveyor Date 5/8/1973 Date <u>May 1, 1973</u> A PLAT OF Coordinating Committee REPLAT OF LOTS 3-10 OF BLOCK 5 OF THE

SE Cor. of Lot 3, Sec. 26, THS, RIOLW, 6th P.M.

DEDICATION

SUBDIVISION SURVEYED B.B. & A. C. MAN 3.34.73

Ist. ADD. TO MONUMENT MEADOWS