## CITY OF GRAND JUNCTION, COLORADO

### **ORDINANCE NO. 3125**

### AN ORDINANCE ANNEXING TERRITORY TO THE CITY OF GRAND JUNCTION, COLORADO

# ARMANTROUT ANNEXATION NO. 2 APPROXIMATELY .03 ACRES INCLUDING A PORTION OF THE B ½ ROAD RIGHT-OF-WAY NEAR 28 1/2 ROAD AND A PORTION OF THE 28 1/2 ROAD RIGHT-OF-WAY NEAR B ½ ROAD

WHEREAS, on the 3<sup>rd</sup> day of March, 1999 the City Council of the City of Grand Junction considered a petition for the annexation of the following described territory to the City of Grand Junction; and

**WHEREAS**, a hearing on the petition was duly held after proper notice on the 7<sup>th</sup> day of April, 1999; and

**WHEREAS**, the City Council determined that said territory was eligible for annexation and that no election was necessary to determine whether such territory should be annexed.;

# NOW, THEREFORE, BE IT ORDAINED BY THE CITY COUNCIL OF THE CITY OF GRAND JUNCTION, COLORADO:

That the property situate in Mesa County, Colorado, and described to wit:

## ARMANTROUT ANNEXATION NO.2

A parcel of land situate in the NE 1/4 SW 1/4 & SE 1/4 NW 1/4 of Section 30, Township 1 South, Range 1 East of the Ute Meridian, County of Mesa, State of Colorado, being more particularly described as follows:

Commencing at the northeast corner of Block 2 of Arrowhead Acres Subdivision as found recorded in Plat Book 15 at Page 68 of the records of the Mesa County Clerk and Recorder, whence the C 1/4 corner of said Section 30 bears S 89°54'00" E a distance of 459.00 feet and N 00°04'40" E a distance of 50.00 feet; thence S 89°54'00" E along the south right of way line for B 1/2 Road a distance of 1.00 feet to the True Point of Beginning of the parcel described herein; thence leaving said south right of way line N 00°04'40" E a distance of 99.00 feet to a point; thence S 89°54'00" E along a line 1.00 feet south of and parallel with the north right of way line for said B 1/2 Road a distance of 199.00 feet to a point; thence N 00°06'00" E a distance of 1.00 feet to a point on the north right of way line for said B 1/2 Road; thence S 89°54'00" E along said north right of way line a distance of 198.98 feet to a point; thence continuing along said north right of way line N 45°04'31" E a distance of 42.41 feet to a point on the west right of way line for 28 1/2 Road; thence N 00°03'03" E along the west right of way line for said 28 1/2 Road a distance of 355.45 feet to a point; thence leaving said west right of way line S 89°56'57" E a distance of 1.00 feet to a point; thence S 00°03'03" W along a line 1.00 feet east of and parallel with the west right of way line for said 28 1/2 Road a distance of 355.87 feet to a point; thence S 45°04'31" W along a line 1.00 feet south of and parallel with the north right of way line for said B 1/2 Road a distance of 44.65 feet to a point; thence N 89°54'00" W along a line 2.00 feet south of and parallel with the north right of way line for said B 1/2 Road a distance of 396.39 feet to a point; thence S 00°04'40" W a distance of 98.00 feet to a point on the south right of way line for said B 1/2 Road: thence N 89°54'00" W along said south right of way line a distance of 1.00 feet to the point of beginning. containing .03 acres more or less.

be and is hereby annexed to the City of Grand Junction, Colorado.

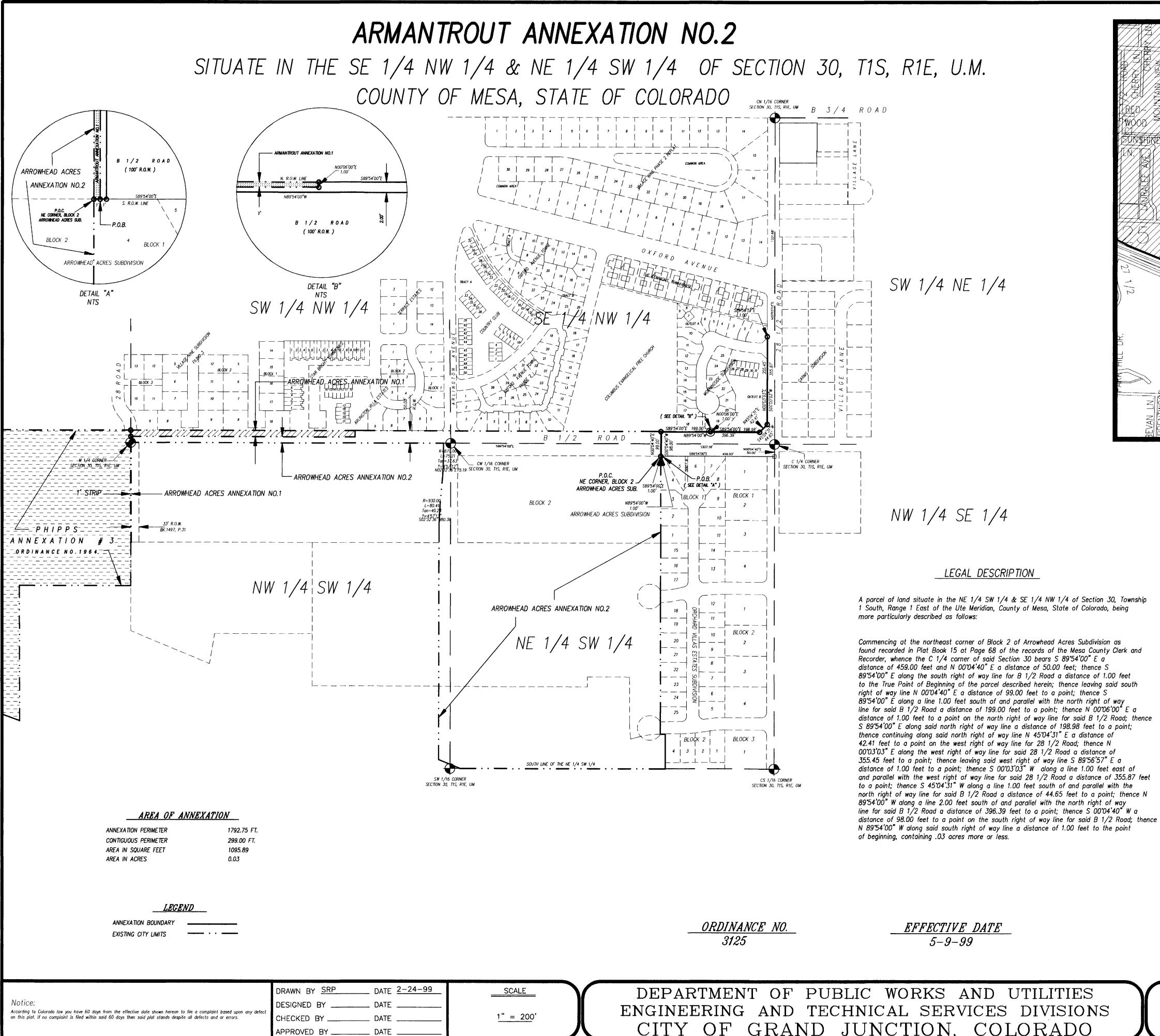
**INTRODUCED** on first reading on the 3<sup>rd</sup> day of March, 1999.

ADOPTED and ordered published this 7th day of April, 1999.

Attest:

<u>/s/ Janet L. Terry</u> President of the Council

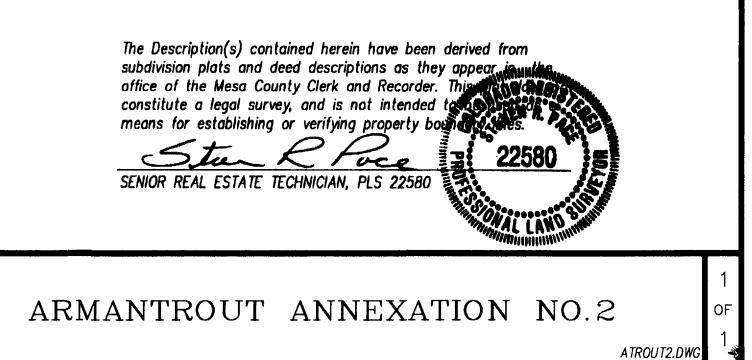
<u>/s/ Stephanie Nye</u> City Clerk

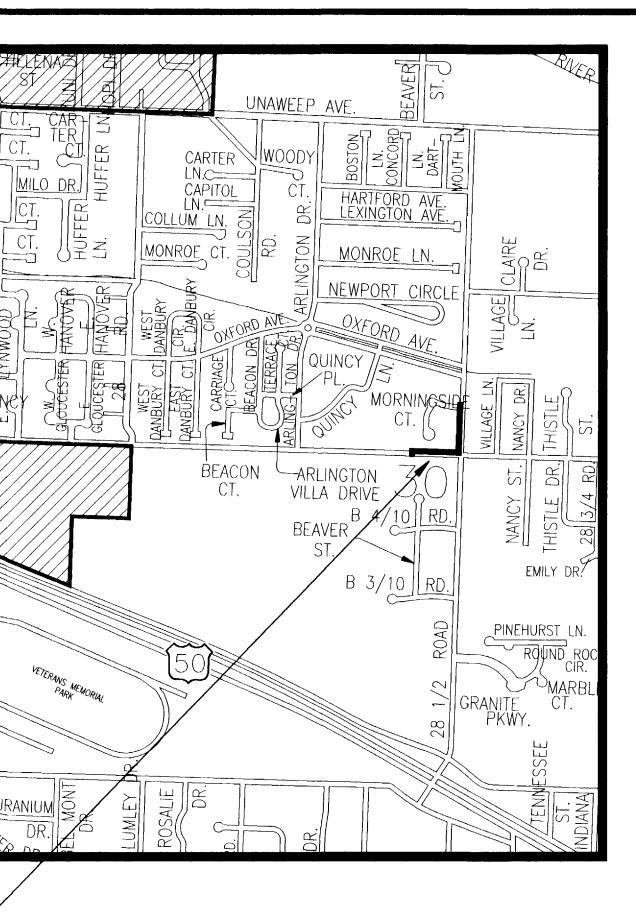


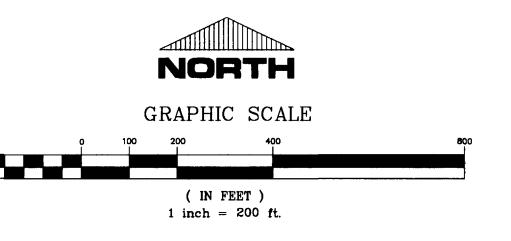
EFFECTIVE DATE 5-9-99

LEGAL DESCRIPTION

DEPARTMENT OF PUBLIC WORKS AND UTILITIES ENGINEERING AND TECHNICAL SERVICES DIVISIONS CITY OF GRAND JUNCTION, COLORADO







SITE