ORDINANCE NO. 3344

AN ORDINANCE ANNEXING TERRITORY TO THE CITY OF GRAND JUNCTION, COLORADO

SNIDOW ANNEXATION NO. 1

APPROXIMATELY 13.78 ACRES

LOCATED IN THE 29 5/8 ROAD AND D ROAD RIGHTS-OF-WAY

WHEREAS, on the 4th day of April, 2001, the City Council of the City of Grand Junction considered a petition for the annexation of the following described territory to the City of Grand Junction; and

WHEREAS, a hearing on the petition was duly held after proper notice on the 16th day of May, 2001; and

WHEREAS, the City Council determined that said territory was eligible for annexation and that no election was necessary to determine whether such territory should be annexed.;

NOW, THEREFORE, BE IT ORDAINED BY THE CITY COUNCIL OF THE CITY OF GRAND JUNCTION, COLORADO:

That the property situate in Mesa County, Colorado, and described to wit:

A parcel of land situate in the SW1/4 of Section 15, in Section 16, in the NE1/4 of Section 20, in Section 21, and in the NW1/4 of Section 22 all in Township One South, Range One East of the Ute Meridian, County of Mesa, State of Colorado, being more particularly described as follows:

Beginning at the N1/4 Corner of said Section 20, thence S00° 01'52"W along the west line of the NE1/4 of said Section 20 a distance of 1324.28 feet to the south west corner of the NW1/4 NE1/4 of said Section 20; thence S89°46'35"E on the southerly line of the NW1/4 NE1/4 of said Section 20 a distance of 30.00 feet to the easterly right-of-way line of 29-5/8 Road; thence N00°01'52"E a distance of 1274.42 feet to the southerly right-of-way line of D Road; thence on said southerly right-of-way line the following:

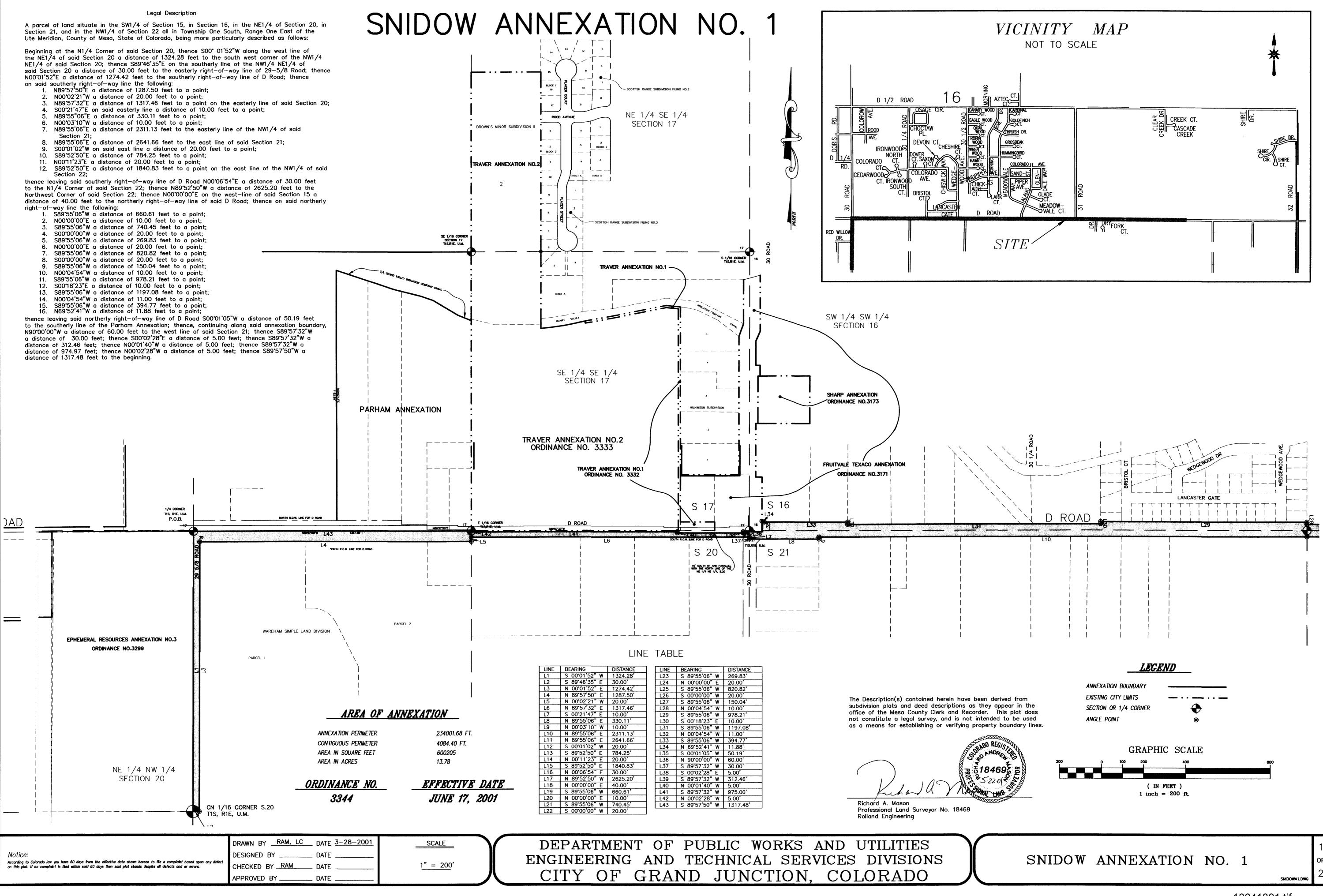
- 1. N89°57'50"E a distance of 1287.50 feet to a point;
- 2. N00°02'21"W a distance of 20.00 feet to a point;
- 3. N89°57'32"E a distance of 1317.46 feet to a point on the easterly line of said Section 20:
 - 4. S00°21'47"E on said easterly line a distance of 10.00 feet to a point;
 - 5. N89°55"06"E a distance of 330.11 feet to a point;
 - 6. N00°03'10"W a distance of 10.00 feet to a point;
- 7. N89°55'06"E a distance of 2311.13 feet to the easterly line of the NW1/4 of said Section 21:
 - 8. N89°55'06"E a distance of 2641.66 feet to the east line of said Section 21;
 - 9. S00°01'02"W on said east line a distance of 20.00 feet to a point;
 - 10. S89°52'50"E a distance of 784.25 feet to a point;
 - 11. N00°11'23"E a distance of 20.00 feet to a point;
- 12. S89°52'50"E a distance of 1840.83 feet to a point on the east line of the NW1/4 of said Section 22;

thence leaving said southerly right-of-way line of D Road N00°06'54"E a distance of 30.00 feet to the N1/4 Corner of said Section 22; thence N89°52'50"W a distance of 2625.20 feet to the Northwest Corner of said Section 22; thence N00°00'00"E on the west-line of said Section 15 a distance of 40.00 feet to the northerly right-of-way line of said D Road; thence on said northerly right-of-way line the following:

- 1. S89°55'06"W a distance of 660.61 feet to a point;
- 2. N00°00'00"E a distance of 10.00 feet to a point;
- 3. \$89°55'06"W a distance of 740.45 feet to a point;
- 4. S00°00'00"W a distance of 20.00 feet to a point;
- 5. \$89°55'06"W a distance of 269.83 feet to a point;
- 6. N00°00'00"E a distance of 20.00 feet to a point;
- 7. \$89°55'06"W a distance of 820.82 feet to a point;
- 8. S00°00'00"W a distance of 20.00 feet to a point;
- 9. S89°55'06"W a distance of 150.04 feet to a point;
- 10. N00°04'54"W a distance of 10.00 feet to a point;
- 11. \$89°55'06"W a distance of 978.21 feet to a point;
- 12. S00°18'23"E a distance of 10.00 feet to a point;
- 13. S89°55'06"W a distance of 1197.08 feet to a point;
- 14. N00°04'54"W a distance of 11.00 feet to a point:
- 15. S89°55'06"W a distance of 394.77 feet to a point;
- 16. N69°52'41"W a distance of 11.88 feet to a point;

thence leaving said northerly right-of-way line of D Road S00°01'05"W a distance of 50.19 feet to the southerly line of the Parham Annexation; thence, continuing along said annexation boundary, N90°00'00"W a distance of 60.00 feet to the west line of said Section 21; thence S89°57'32"W a distance of 30.00 feet; thence S00°02'28"E a distance of 5.00 feet; thence S89°57'32"W a distance of 312.46 feet; thence N00°01'40"W a distance of 5.00 feet; thence S89°57'32"W a distance of 974.97 feet; thence N00°02'28"W a distance of 5.00 feet; thence S89°57'50"W a distance of 1317.48 feet to the beginning.

be and is hereby annexed to the City of Grand Junction, Colorado.
INTRODUCED on first reading on the 4th day April, 2001.
ADOPTED and ordered published this 16th day of May, 2001.
Attest:
/s/ Cindy Enos-Martinez President of the Council
/s/ Stephanie Nye City Clerk



Legal Description

A parcel of land situate in the SW1/4 of Section 15, in Section 16, in the NE1/4 of Section 20, in Section 21, and in the NW1/4 of Section 22 all in Township One South, Range One East of the Ute Meridian, County of Mesa, State of Colorado, being more particularly described as follows:

Beginning at the N1/4 Corner of said Section 20, thence S00° 01'52"W along the west line of the NE1/4 of said Section 20 a distance of 1324.28 feet to the south west corner of the NW1/4 NE1/4 of said Section 20; thence S89'46'35"E on the southerly line of the NW1/4 NE1/4 of said Section 20 a distance of 30.00 feet to the easterly right—of—way line of 29-5/8 Road; thence N00°01'52"E a distance of 1274.42 feet to the southerly right—of—way line of D Road; thence on said southerly right—of—way line the following:

1. N89'57'50"E a distance of 1287.50 feet to a point;

2. N00'02'21"W a distance of 20.00 feet to a point;

- N89°57′32″E a distance of 1317.46 feet to a point on the easterly line of said Section 20; S00°21′47″E on said easterly line a distance of 10.00 feet to a point; N89°55″06″E a distance of 330.11 feet to a point;
- N00'03'10"W a distance of 10.00 feet to a point;
- N89°55'06"E a distance of 2311.13 feet to the easterly line of the NW1/4 of said Section 21:
- N89°55'06"E a distance of 2641.66 feet to the east line of said Section 21;
- S00°01'02"W on said east line a distance of 20.00 feet to a point; 10. S89'52'50"E a distance of 784.25 feet to a point:
- N0011'23"E a distance of 20.00 feet to a point;
- S89°52′50″E a distance of 1840.83 feet to a point on the east line of the NW1/4 of said

thence leaving said southerly right-of-way line of D Road N00°06'54"E a distance of 30.00 feet to the N1/4 Corner of said Section 22; thence N89°52'50"W a distance of 2625.20 feet to the Northwest Corner of said Section 22; thence N00°00'00"E on the west-line of said Section 15 a distance of 40.00 feet to the northerly right-of-way line of said D Road; thence on said northerly right-of-way line the following:

- S89°55'06"W a distance of 660.61 feet to a point; N00°00'00"E a distance of 10.00 feet to a point;
- S89°55'06"W a distance of 740.45 feet to a point;
- S00°00'00"W a distance of 20.00 feet to a point;
- S89°55'06"W a distance of 269.83 feet to a point: N00°00'00"E a distance of 20.00 feet to a point;
- S89'55'06"W a distance of 820.82 feet to a point;
- S00'00'00"W a distance of 20.00 feet to a point; S89°55'06"W a distance of 150.04 feet to a point;
- 10. N00°04'54"W a distance of 10.00 feet to a point;
- S89'55'06"W a distance of 978.21 feet to a point
- 12. S00°18'23"E a distance of 10.00 feet to a point; 13. S89°55'06"W a distance of 1197.08 feet to a point;
- 14. N00°04'54"W a distance of 11.00 feet to a point;
- S89°55'06"W a distance of 394.77 feet to a point; N69°52'41"W a distance of 11.88 feet to a point;

thence leaving said northerly right-of-way line of D Road S00°01'05"W a distance of 50.19 feet to the southerly line of the Parham Annexation; thence, continuing along said annexation boundary, N90°00'00"W a distance of 60.00 feet to the west line of said Section 21; thence S89°57'32"W a distance of 30.00 feet; thence S00°02'28"E a distance of 5.00 feet; thence S89°57'32"W a distance of 312.46 feet; thence N00°01'40"W a distance of 5.00 feet; thence S89°57'32"W a distance of 974.97 feet; thence N00°02'28"W a distance of 5.00 feet; thence S89°57'50"W a distance of 1317.48 feet to the beginning.

SNIDOW ANNEXATION NO. 1

AREA OF ANNEXATION

ANNEXATION PERIMETER CONTIGUOUS PERIMETER AREA IN SQUARE FEET AREA IN ACRES

234001.68 FT. 4084.40 FT. 600205 13.78


ORDINANCE NO. 3344

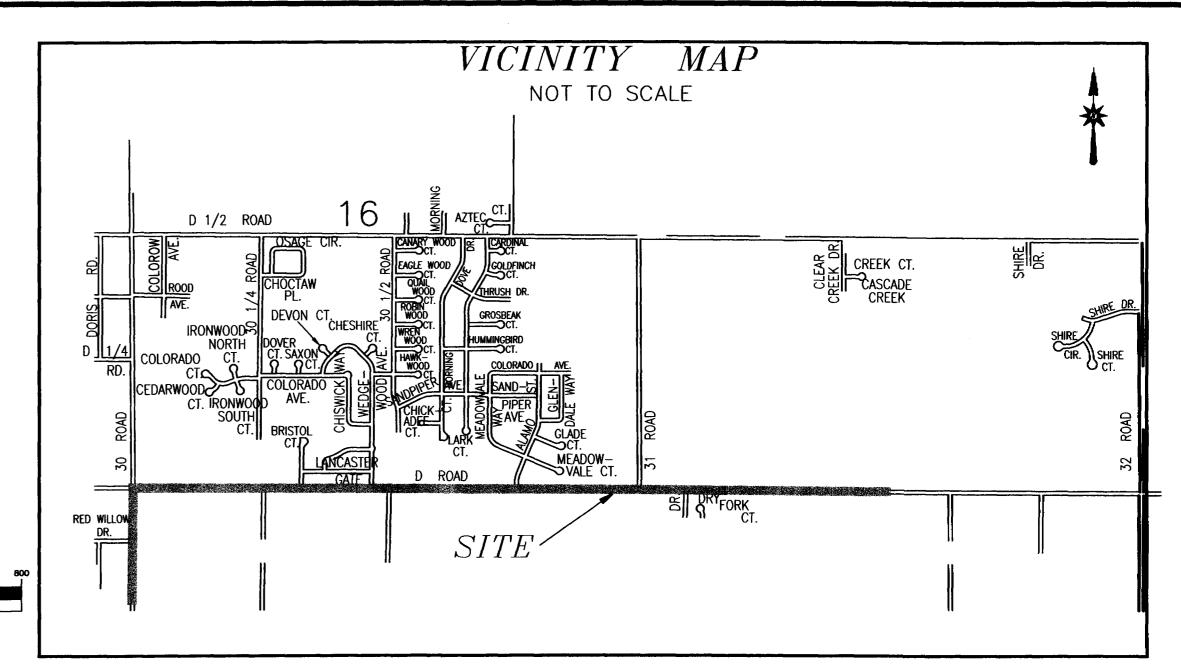
EFFECTIVE DATE JUNE 17, 2001

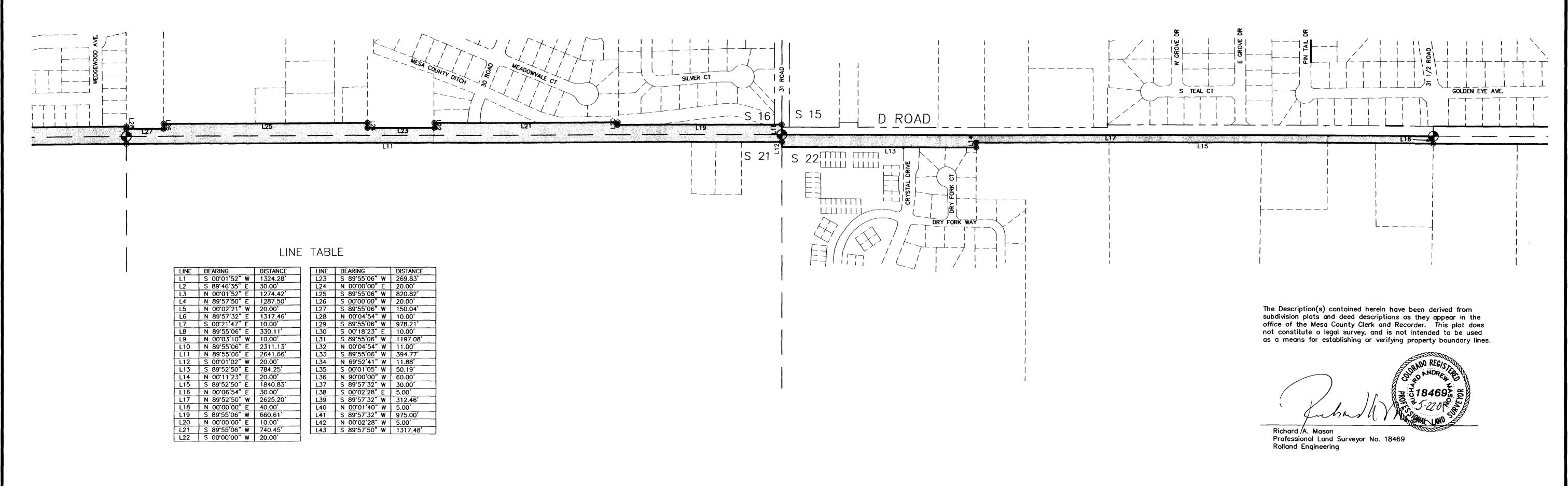
LEGEND

ANNEXATION BOUNDARY EXISTING CITY LIMITS

SECTION OR 1/4 CORNER ANGLE POINT







According to Colorado law you have 60 days from the effective date shown hereon to file a complaint based upon any de on this plat. If no complaint is filed within said 60 days then said plat stands despite all defects and or errors.

DRAWN BY RAM, LC DATE 3-28-2001 CHECKED BY RAM APPROVED BY _ . Date _

SCALE 1" = 200'

DEPARTMENT OF PUBLIC WORKS AND UTILITIES ENGINEERING AND TECHNICAL SERVICES DIVISIONS CITY OF GRAND JUNCTION, COLORADO

SNIDOW ANNEXATION NO. 1