ORDINANCE NO. 3345

AN ORDINANCE ANNEXING TERRITORY TO THE CITY OF GRAND JUNCTION, COLORADO

SNIDOW ANNEXATION NO. 2

APPROXIMATELY 20.36 ACRES

LOCATED AT 3165 D ROAD AND INCLUDING A PORTION OF THE D ROAD RIGHT-OF-WAY

WHEREAS, on the 4th day of April, 2001, the City Council of the City of Grand Junction considered a petition for the annexation of the following described territory to the City of Grand Junction; and

WHEREAS, a hearing on the petition was duly held after proper notice on the 16th day of May, 2001; and

WHEREAS, the City Council determined that said territory was eligible for annexation and that no election was necessary to determine whether such territory should be annexed.:

NOW, THEREFORE, BE IT ORDAINED BY THE CITY COUNCIL OF THE CITY OF GRAND JUNCTION, COLORADO:

That the property situate in Mesa County, Colorado, and described to wit:

A parcel of land situate in Section 15 and in the NE 1/4 of Section 22 all in Township One South, Range One East of the Ute Meridian, County of Mesa, State of Colorado, being more particularly described as follows:

Beginning at the N 1/4 Corner of said Section 22; thence S00°06'54"W a distance of 30.00 feet to a point; thence on the southerly right-of-way line of D Road S89°52'17"E a distance of 656.06 feet; thence on the easterly right-of-way line of 31-5/8 Road S00°27'01"W a distance of 1064.76 feet; thence leaving said right-of-way line S89°52'58"E a distance of 664.23 feet to a point; thence N00°01'56"E a distance of 1094.61 feet to the north line of said Section 22; thence N00°06'41"E a distance of 40.00 feet to the northerly right-of-way line of D Road; thence on said northerly right-of-way line the following:

- 1. N89°52'17"W a distance of 412.57 feet to a point;
- 2. S00°19'23"E a distance of 10.00 feet to a point;
- 3. N89°52'17"W a distance of 132.00feet to a point;
- 4. N00°09'21"E a distance of 10.00 feet to a point;
- 5. N89°52'17"W a distance of 767.99 feet to a point;
- 6. N89°52'50"W a distance of 1312.66 feet to a point;
- 7. S00°13'21"E a distance of 10.00 feet to a point;
- 8. N89°52'50"W a distance of 1005.60 feet to a point;
- 9. N00°08'11"W a distance of 20.00 feet to a point;
- 10. N89°52'50"W a distance of 76.00 feet to a point;
- 11. S00°08'11"E a distance of 20.00 feet to a point;
- 12. N89°52'50"W a distance of 231.06 feet to a point on the west line of said Section 15;

thence leaving said northerly right-of-way line S00°00'00"W a distance of 30.00 feet to the S.W. Corner of said Section 15; thence S89°52'50"E a distance of 2625.20 feet to the beginning.

be and is hereby annexed to the City of Grand Junction, Colorado.

INTRODUCED on first reading on the 4th day April, 2001.

ADOPTED and ordered published this 16th day of May, 2001.

Attest:	
	<u>/s/ Cindy Enos-Martinez</u> President of the Council
/s/ Stephanie Nye City Clerk	

SNIDOW ANNEXATION NO. 2

AREA OF ANNEXATION

ANNEXATION PERIMETER CONTIGUOUS PERIMETER AREA IN SQUARE FEET

AREA IN ACRES

10212.74 FT. 2685.30 FT. 887008 20.36

LEGEND

ANNEXATION BOUNDARY EXISTING CITY LIMITS SECTION OF 1/4 SECTION CORNER ANGLE POINT

ORDINANCE NO. 3345

EFFECTIVE DATE JUNE 17, 2001

LEGAL DESCRIPTION

A parcel of land situate in Section 15 and in the NE 1/4 of Section 22 all in Township One South, Range One East of the Ute Meridian, County of Mesa, State of Colorado, being more particularly

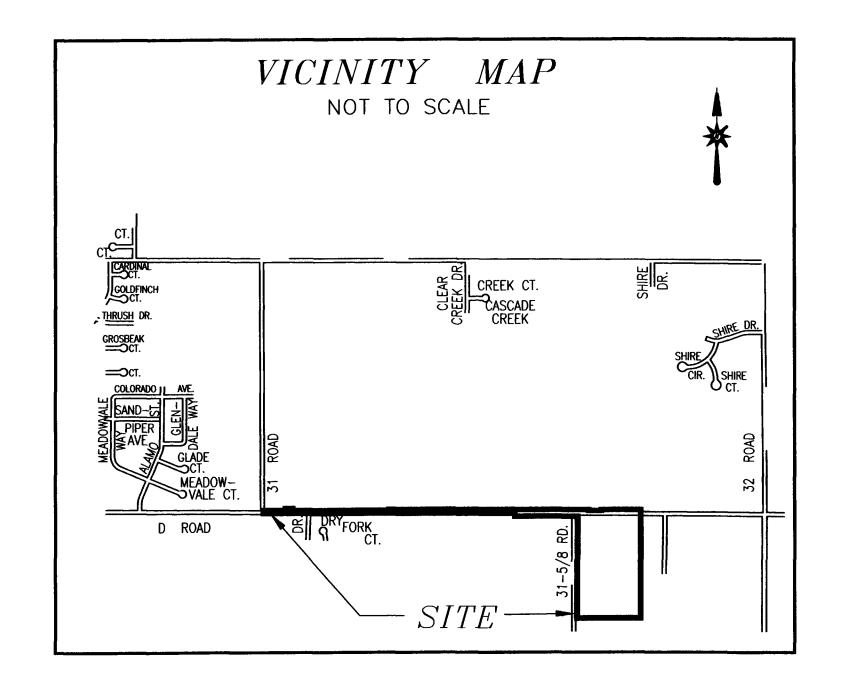
Beginning at the N 1/4 Corner of said Section 22; thence S00°06'54"W a distance of 30.00 feet to a point; thence on the southerly right—of—way line of D Road S89°52'17"E a distance of 656.06 feet; thence on the easterly right—of—way line of 31—5/8 Road S00°27'01"W a distance of 1064.76 feet; thence leaving said right—of—way line S89°52'58"E a distance of 664.23 feet to a point; thence N00°01'56"E a distance of 1094.61 feet to the north line of said Section 22; thence N00°06'41"E a distance of 40.00 feet to the northerly right—of—way line of D Road; thence on said northerly right-of-way line the following:

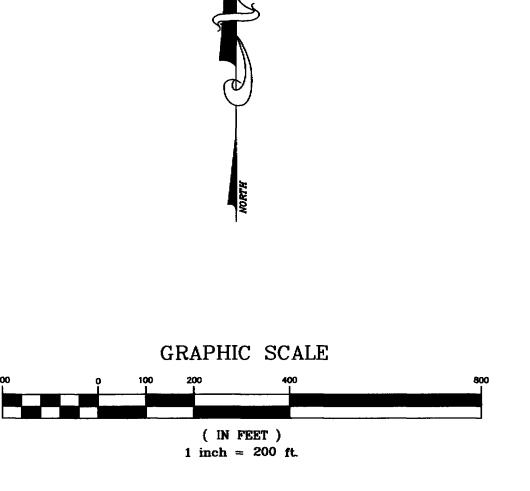
1. N89'52'17"W a distance of 412.57 feet to a point;

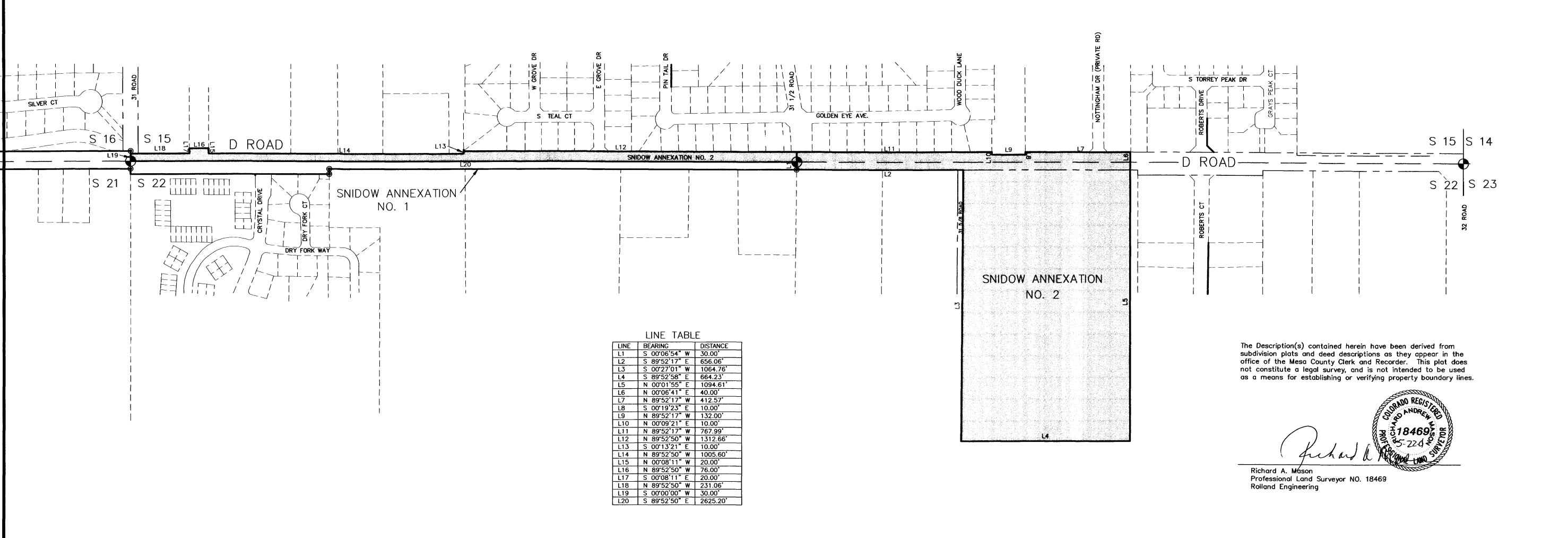
2. S00'19'23"E a distance of 10.00 feet to a point;

3. N89'52'17"W a distance of 132.00feet to a point;

- 4. N00'09'21"E a distance of 10.00 feet to a point;
 5. N89'52'17"W a distance of 767.99 feet to a point;
- 6. N89°52′50"W a distance of 1312.66 feet to a point;
- 7. S00"13'21"E a distance of 10.00 feet to a point;
- 8. N89°52'50"W a distance of 1005.60 feet to a point; 9. N00°08'11"W a distance of 20.00 feet to a point;
- 10. N89'52'50"W a distance of 76.00 feet to a point;
- 11. S00°08'11"E a distance of 20.00 feet to a point;
 12. N89°52'50"W a distance of 231.06 feet to a point on the west line of said Section 15; thence leaving said northerly right—of—way line S00°00'00"W a distance of 30.00 feet to the S.W. Corner of said Section 15; thence S89°52'50"E a distance of 2625.20 feet to the beginning.







According to Colorado law you have 60 days from the effective date shown hereon to file a complaint based upon any defe on this plat. If no complaint is filed within said 60 days then said plat stands despite all defects and or errors.

DRAWN BY RAM, LC DATE 3-28-2001 CHECKED BY RAM DATE . APPROVED BY

SCALE

1" = 200'

DEPARTMENT OF PUBLIC WORKS AND UTILITIES ENGINEERING AND TECHNICAL SERVICES DIVISIONS CITY OF GRAND JUNCTION, COLORADO

SNIDOW ANNEXATION NO. 2