### **ORDINANCE NO. 3365**

# AN ORDINANCE ANNEXING TERRITORY TO THE CITY OF GRAND JUNCTION, COLORADO

### **MONUMENT VALLEY FILING 7 ANNEXATION**

#### **APPROXIMATELY 56.789 ACRES**

## LOCATED ON THE EAST SIDE OF SOUTH CAMP ROAD, EAST OF WINGATE ELEMENTARY SCHOOL

**WHEREAS**, on the 20<sup>th</sup> day of June, 2001, the City Council of the City of Grand Junction considered a petition for the annexation of the following described territory to the City of Grand Junction; and

**WHEREAS**, a hearing on the petition was duly held after proper notice on the 15th day of August, 2001; and

**WHEREAS**, the City Council determined that said territory was eligible for annexation and that no election was necessary to determine whether such territory should be annexed.:

## NOW, THEREFORE, BE IT ORDAINED BY THE CITY COUNCIL OF THE CITY OF GRAND JUNCTION, COLORADO:

That the property situate in Mesa County, Colorado, and described to wit:

A certain parcel of land located in the West Half (W1/2) of Section 19, Township 1 South, Range 1 West of the Ute Meridian, County of Mesa, State of Colorado, being more particularly described as follows:

Block A, Monument Valley Subdivision, as same is recorded in Plat Book 16, Pages 269 and 270, Reception No. 1865256, Public Records of Mesa County, Colorado.

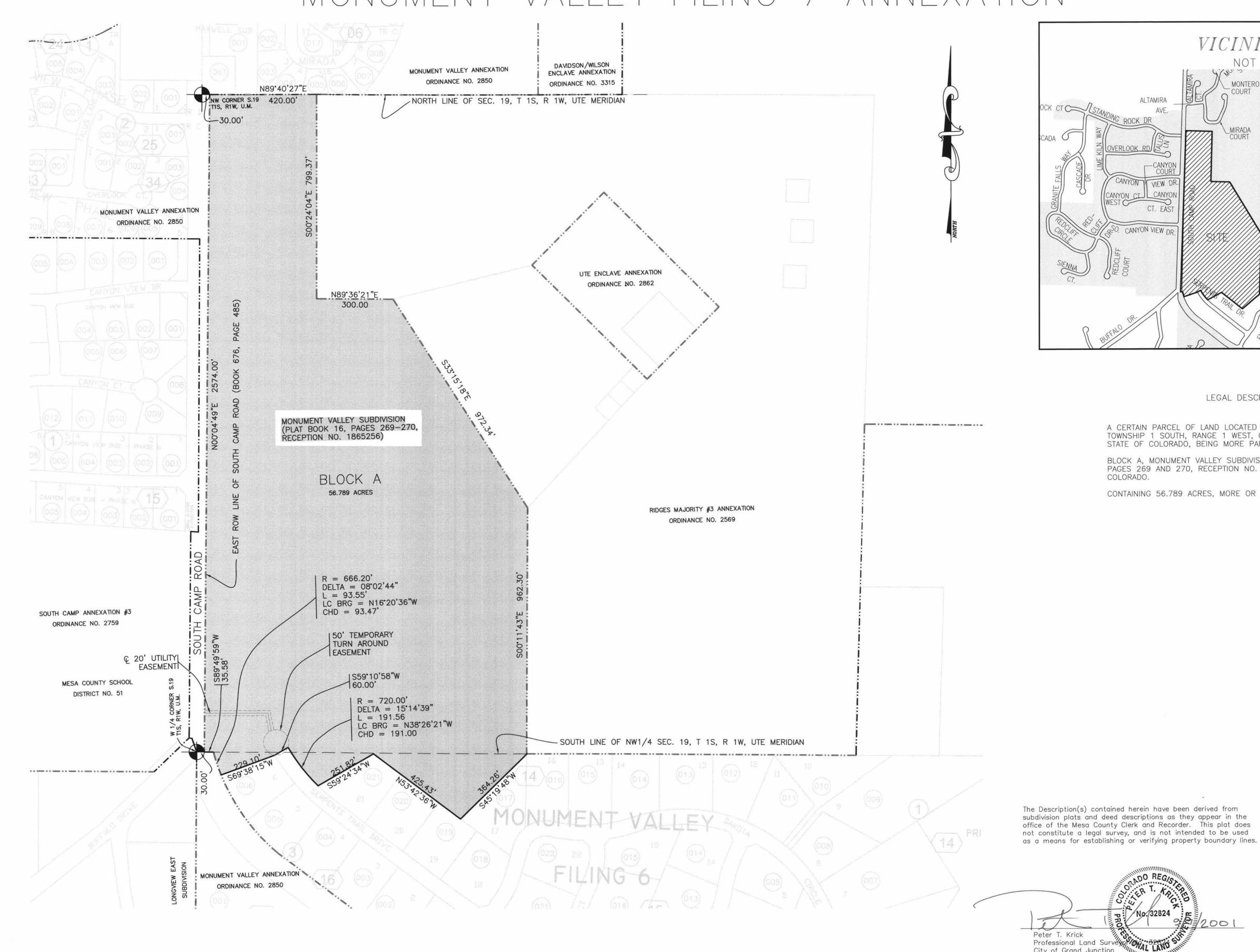
be and is hereby annexed to the City of Grand Junction, Colorado.

**INTRODUCED** on first reading on the 20th day June, 2001.

**ADOPTED** and ordered published this 15th day of August, 2001.

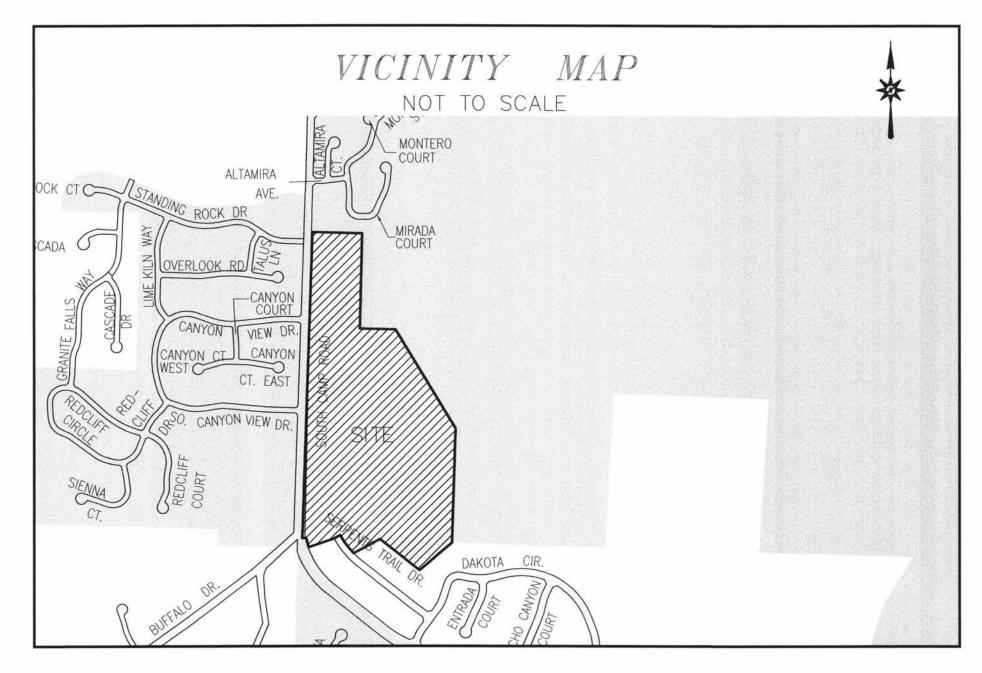
| Attest:                                | <u>/s/ Janet Terry</u>           |
|--|----------------------------------|
|  | President Pro Tem of the Council |
| <u>/s/ Stephanie Nye</u><br>City Clerk |                                  |

# MONUMENT VALLEY FILING 7 ANNEXATION



SCALE

1" = 200'



## LEGAL DESCRIPTION

A CERTAIN PARCEL OF LAND LOCATED IN THE WEST HALF (W1/2) OF SECTION 19, TOWNSHIP 1 SOUTH, RANGE 1 WEST, OF THE UTE MERIDIAN, COUNTY OF MESA, STATE OF COLORADO, BEING MORE PARTICULARLY DESCRIBED AS FOLLOWS:

BLOCK A, MONUMENT VALLEY SUBDIVISION, AS SAME IS RECORDED IN PLAT BOOK 16, PAGES 269 AND 270, RECEPTION NO. 1865256, PUBLIC RECORDS OF MESA COUNTY,

CONTAINING 56.789 ACRES, MORE OR LESS.

## AREA OF ANNEXATION

ANNEXATION PERIMETER CONTIGUOUS PERIMETER AREA IN SQUARE FEET

AREA IN ACRES

6292.69 FT. 2,473,716.10 56.789

7679.31 FT.

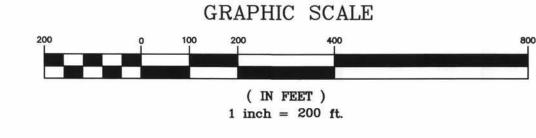
ORDINANCE NO. 3365

EFFECTIVE DATE SEPTEMBER 16, 2001

## LEGEND

ANNEXATION BOUNDARY EXISTING CITY LIMITS SECTION OR 1/4 CORNER ANGLE POINT

Peter T. Krick Professional Land Survey City of Grand Junction



According to Colorado law you have 60 days from the effective date shown hereon to file a complaint based upon any defec

DRAWN BY VMB, PTK DATE 6/13/2001 DESIGNED BY \_\_\_\_\_ DATE \_ CHECKED BY PTK DATE . APPROVED BY \_\_TW\_\_\_\_ DATE \_\_

DEPARTMENT OF PUBLIC WORKS AND UTILITIES ENGINEERING AND TECHNICAL SERVICES DIVISIONS CITY OF GRAND JUNCTION, COLORADO

MONUMENT VALLEY FILING 7ANNEXATION

MONU-VALLEY-7.DWG