

# **CITY OF GRAND JUNCTION, COLORADO**

# **ORDINANCE NO. 4580**

# AN ORDINANCE ANNEXING TERRITORY TO THE CITY OF GRAND JUNCTION, COLORADO

### **ROCK SHOP ENCLAVE ANNEXATION**

# LOCATED SOUTH OF D ROAD, EAST OF S. 15<sup>TH</sup> STREET, AND SOUTH OF THE RIVERSIDE PARKWAY, ON BOTH SIDES OF 27 1/2 ROAD, NORTH OF LAS COLONIAS PARK

## CONSISTING OF APPROXIMATELY 53.66 ACRES

WHEREAS, on the 16<sup>th</sup> day of January, 2013, the City Council of the City of Grand Junction gave notice that they will consider for annexation to the City of Grand Junction the following described territory, commonly known as the Hernandez Enclave; and

WHEREAS, a hearing and second reading on the proposed annexation ordinance was duly held after proper notice on the 3<sup>rd</sup> day of April, 2013; and

WHEREAS, the area proposed to be annexed is entirely contained within the boundaries of the City of Grand Junction and said area has been so surrounded for a period of not less than three (3) years, pursuant to C.R.S. 31-12-106(1); and

WHEREAS, the requirements of Section 30, Article II of the Colorado Constitution have been met, specifically that the area is entirely surrounded by the annexing municipality.

NOW, THEREFORE, BE IT ORDAINED BY THE CITY COUNCIL OF THE CITY OF GRAND JUNCTION, COLORADO:

That the property situate in Mesa County, Colorado, and described to wit:

### **ROCK SHOP ENCLAVE ANNEXATION**

A certain enclaved parcel of land lying in the West One-half (W 1/2) of the Northeast Quarter (NE 1/4) and the East One-half (E 1/2) of the Northwest Quarter (NW 1/4) of Section 24, Township 1 South, Range 1 West of the Ute Principal Meridian, County of Mesa, State of Colorado and being more particularly described as follows:

ALL the lands contiguous with and bounded on all sides by the following City of Grand Junction Annexations recorded in the Public Records of Mesa County, Colorado:

- 1. Riverside Parkway Annexation No. 1, City of Grand Junction Ordinance No. 4319, as same is recorded in Book 4782, Page 921
- 2. Reimer Annexation, City of Grand Junction Ordinance No. 4341, as same is recorded in Book 4831, Page 495
- 3. D Road Annexation, City of Grand Junction Ordinance No. 3683, as same is recorded in Book 3766, Page 536
- 4. Indian Road Industrial Subdivision Annexation No. 2, City of Grand Junction Ordinance No. 3677, as same is recorded in Book 3763, Page 740
- 5. Foster Industrial Annexation, City of Grand Junction Ordinance No. 4175, as same is recorded in Book 4598, Page 556
- 6. Indian Wash Rentals Annexation, City of Grand Junction Ordinance No. 4147, as same is recorded in Book 4562, Page 641
- 7. South Fifteenth Street Annexation, City of Grand Junction Ordinance No. 2312, as same is recorded in Book 1615, Page 949
- 8. Brady Trucking Annexation, City of Grand Junction Ordinance No. 4067, as same is recorded in Book 4407, Page 413

CONTAINING 2,337,457 Square Feet or 53.66 Acres, more or less, as described.

Be and is hereby annexed to the City of Grand Junction, Colorado.

**INTRODUCED** on first reading the 16<sup>th</sup> day of January, 2013 and ordered published in pamphlet form.

**PASSED and ADOPTED** on second reading the 3<sup>rd</sup> day of April, 2013 and ordered published in pamphlet form.

Attest:

President of the Council



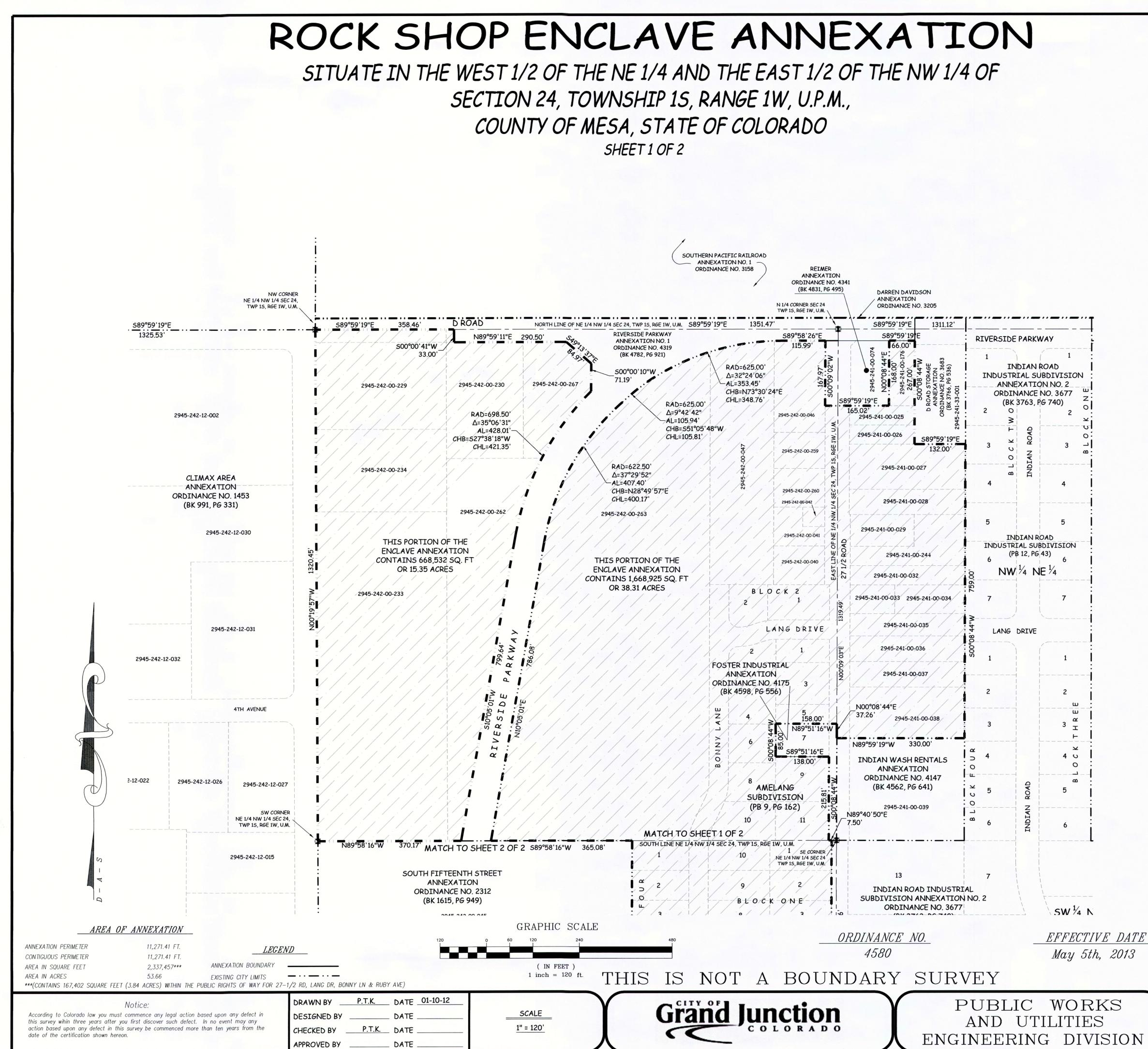
I HEREBY CERTIFY THAT the foregoing Ordinance, being Ordinance No. 4580 was introduced by the City Council of the City of Grand Junction, Colorado at a regular meeting of said body held on the 16<sup>th</sup> day of January, 2013 and that the same was published in The Daily Sentinel, a newspaper published and in general circulation in said City, in pamphlet form, at least ten days before its final passage.

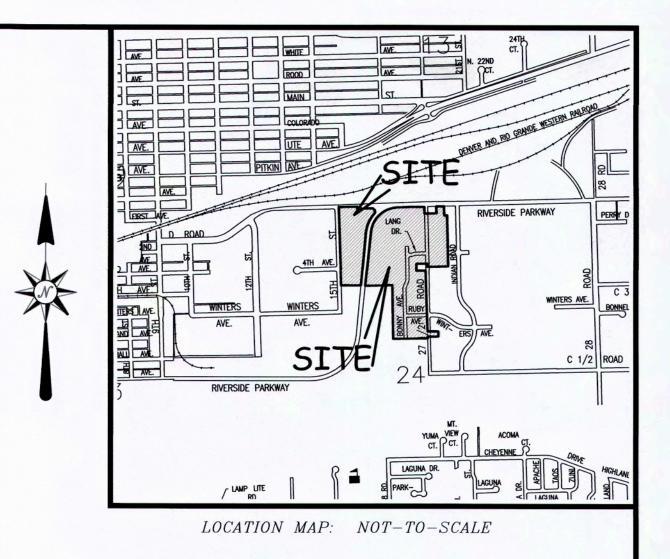
I FURTHER CERTIFY THAT a Public Hearing was held on the 3<sup>rd</sup> day of April, 2013, at which Ordinance No. 4580 was read, considered, adopted and ordered published in pamphlet form by the Grand Junction City Council.

IN WITNESS WHEREOF, I have hereunto set my hand and affixed the official seal of said City this  $10^{44}$  day of April 2013.

Published: January 18, 2013 Published: April 5, 2013 Effective: May 5, 2013

Stephanie Tuin, MMC City Clerk AND



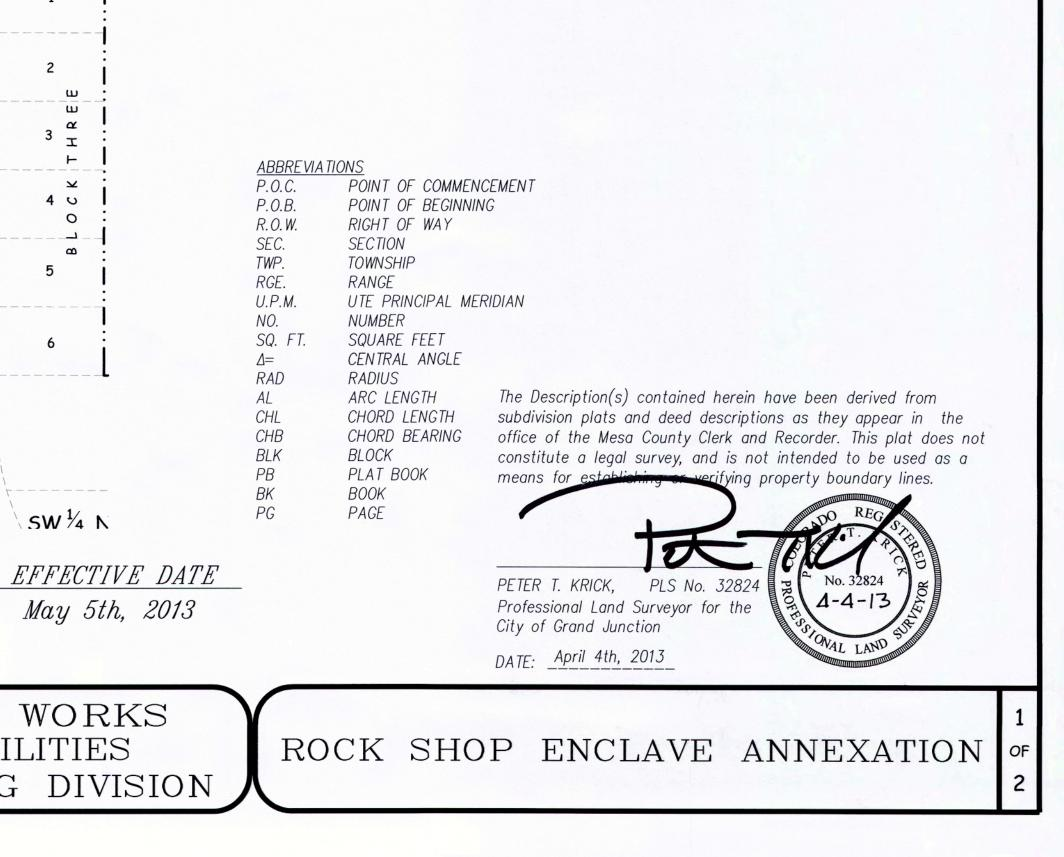


# LEGAL DESCRIPTION

A certain enclaved parcel of land lying in the West One-half (W 1/2) of the Northeast Quarter (NE 1/4) and the East One-half (E 1/2) of the Northwest Quarter (NW 1/4) of Section 24, Township 1 South, Range 1 West of the Ute Principal Meridian, County of Mesa, State of Colorado and being more particularly described as follows:

ALL the lands contiguous with and bounded on all sides by the following City of Grand Junction Annexations recorded in the Public Records of Mesa County, Colorado:

- 1. Riverside Parkway Annexation No. 1, City of Grand Junction Ordinance No. 4319, as same is recorded in Book 4782, Page 921
- 2. Reimer Annexation, City of Grand Junction Ordinance No. 4341, as same is recorded in Book 4831, Page 495
- 3. D Road Annexation, City of Grand Junction Ordinance No. 3683, as same is recorded in Book 3766, Page 536
- 4. Indian Road Industrial Subdivision Annexation No. 2, City of Grand Junction Ordinance No. 3677, as same is recorded in Book 3763, Page 740
- 5. Foster Industrial Annexation, City of Grand Junction Ordinance No. 4175, as same is recorded in Book 4598, Page 556
- 6. Indian Wash Rentals Annexation, City of Grand Junction Ordinance No. 4147, as same is recorded in Book 4562, Page 641
- 7. South Fifteenth Street Annexation, City of Grand Junction Ordinance No. 2312, as same is recorded in Book 1615, Page 949
- 8. Brady Trucking Annexation, City of Grand Junction Ordinance No. 4067, as same is recorded in Book 4407, Page 413



ш

 $\alpha$ 

+

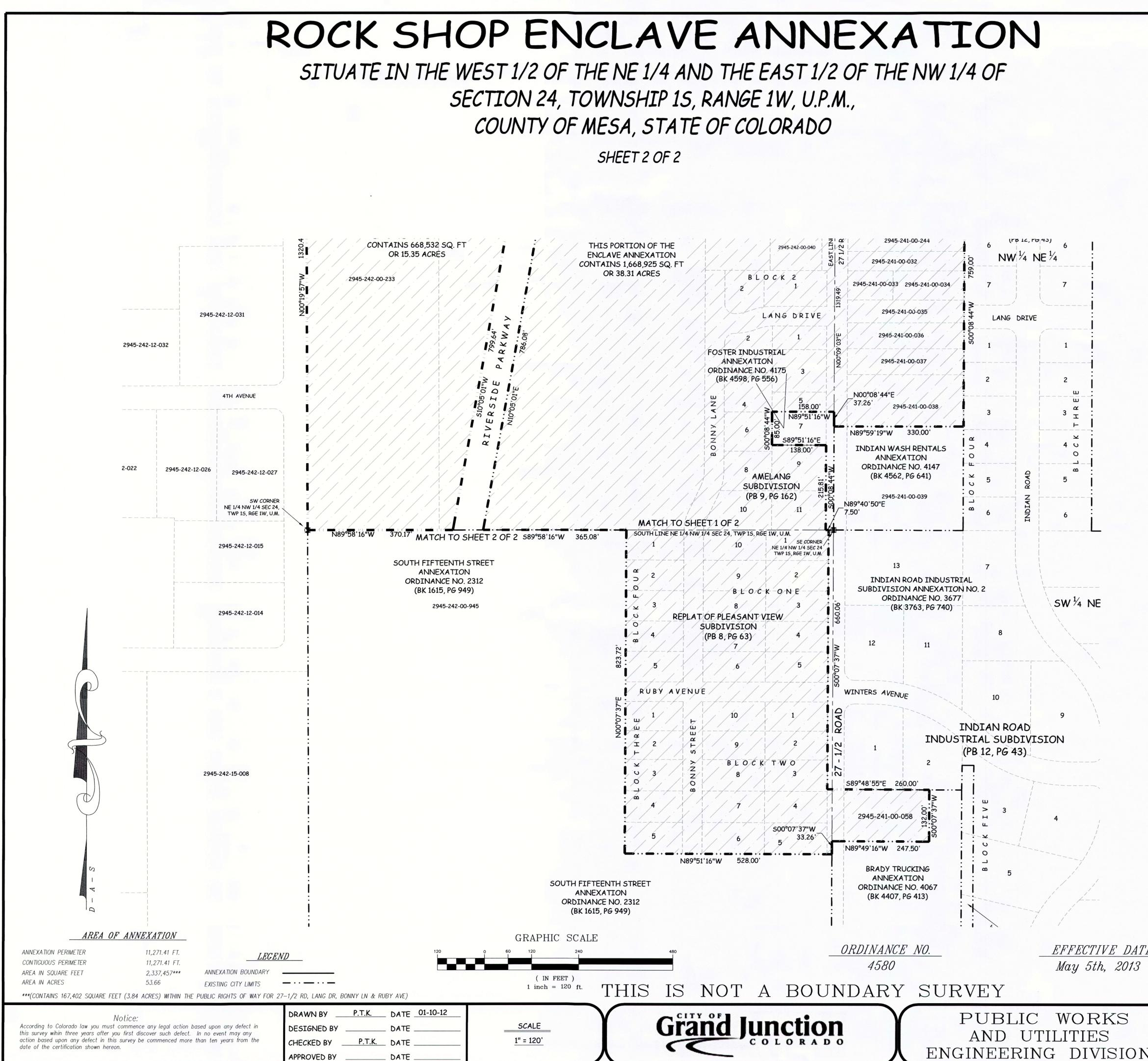
¥

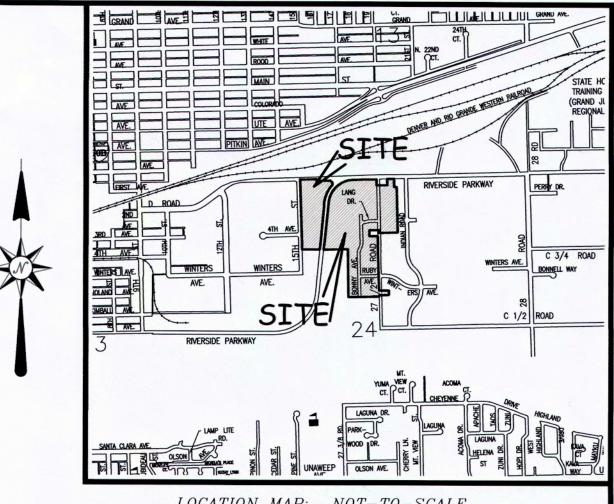
0

\_

đ

I





LOCATION MAP: NOT-TO-SCALE

# LEGAL DESCRIPTION

A certain enclaved parcel of land lying in the West One-half (W 1/2) of the Northeast Quarter (NE 1/4) and the East One-half (E 1/2) of the Northwest Quarter (NW 1/4) of Section 24, Township 1 South, Range 1 West of the Ute Principal Meridian, County of Mesa, State of Colorado and being more particularly described as follows:

ALL the lands contiguous with and bounded on all sides by the following City of Grand Junction Annexations recorded in the Public Records of Mesa County, Colorado:

1. Riverside Parkway Annexation No. 1, City of Grand Junction Ordinance No. 4319, as same is recorded in Book 4782, Page 921

2. Reimer Annexation, City of Grand Junction Ordinance No. 4341, as same is recorded in Book 4831, Page 495

3. D Road Annexation, City of Grand Junction Ordinance No. 3683, as same is recorded in Book 3766, Page 536

4. Indian Road Industrial Subdivision Annexation No. 2, City of Grand Junction Ordinance No. 3677, as same is recorded in Book 3763, Page 740

5. Foster Industrial Annexation, City of Grand Junction Ordinance No. 4175, as same is recorded in Book 4598, Page 556

6. Indian Wash Rentals Annexation, City of Grand Junction Ordinance No. 4147, as same is recorded in Book 4562, Page 641

7. South Fifteenth Street Annexation, City of Grand Junction Ordinance No. 2312, as same is recorded in Book 1615, Page 949

8. Brady Trucking Annexation, City of Grand Junction Ordinance No. 4067, as same is recorded in Book 4407, Page 413

<u>ABBRE VIA</u> P.O.C. P.O.B. R.O.W. SEC. TWP. RGE. U.P.M. NO. SQ. FT. Δ= RAD AL CHL CHB BLK PB BK PG	POINT OF COMMEN POINT OF BEGINNI RIGHT OF WAY SECTION TOWNSHIP RANGE UTE PRINCIPAL ME NUMBER SQUARE FEET CENTRAL ANGLE RADIUS ARC LENGTH CHORD LENGTH CHORD BEARING BLOCK PLAT BOOK BOOK PAGE	NG	
RO	CK SHC	OP ENCLAVE ANNEXATION	2 OF 2